

Baron Winds Project

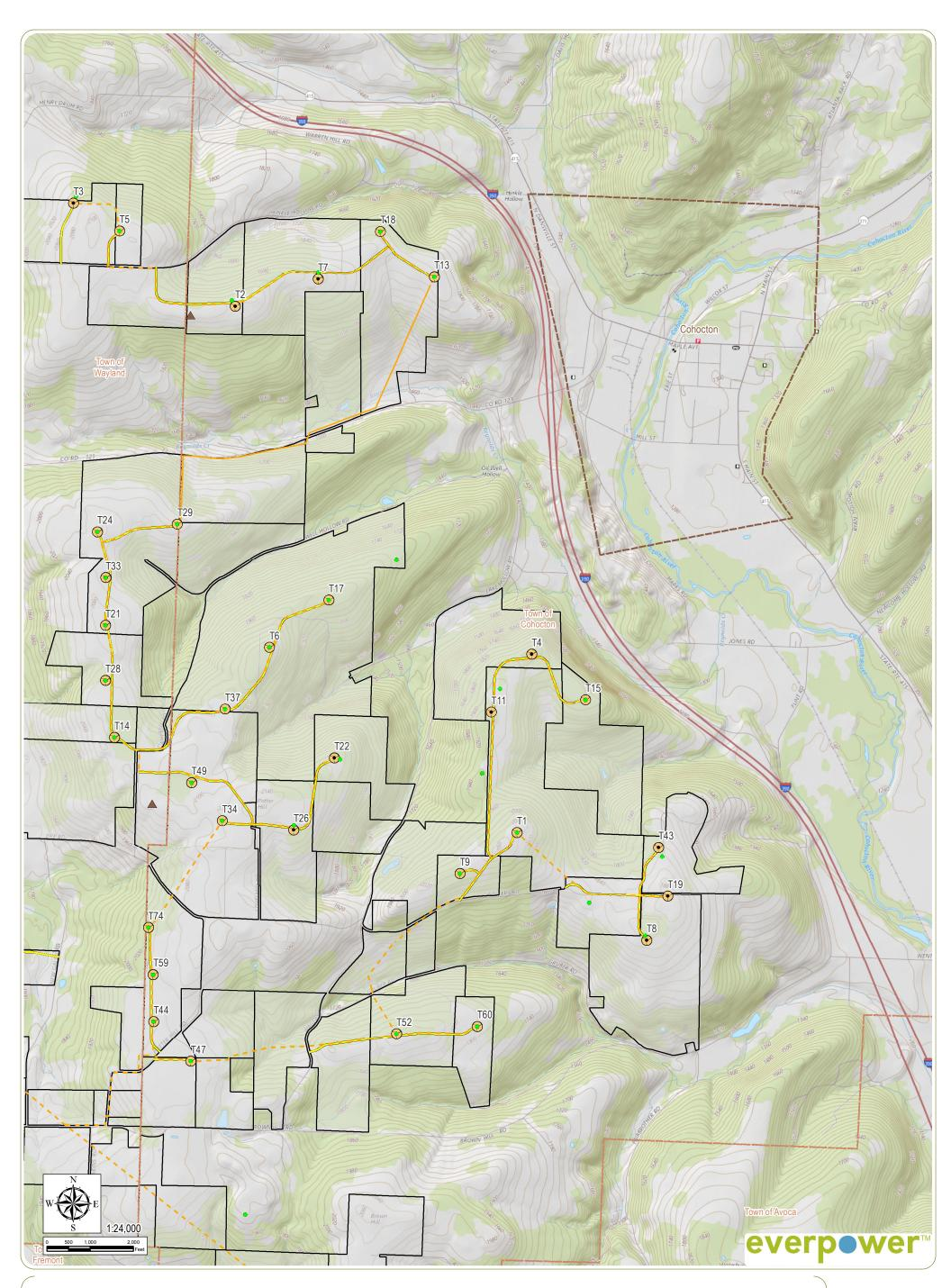
Towns of Cohocton, Dansville, Fremont, and Wayland - Steuben County, New York

Article 10 Application Figure 3-1: Proposed Major Electric Generating Facility Locations

Notes: 1. Basemap: "USGS TNM Topo Base Map" displayed via the USGS Topo Map Service. **2.** This map was generated in ArcMap on November 20, 2017. **3.** This is a color graphic. Reproduction in grayscale may misrepresent the data.

Laydown Yard \bigcirc Wind Turbine Sheet 1 of 4 Alternative Wind Turbine O&M Building ٠ Permanent Met Tower Collector Substation 2 1 POI Substation **Buried Collection Line** - -3 Overhead Collection Line Facility Site 4 City/Village Boundary Access Road Town Boundary





Baron Winds Project

Towns of Cohocton, Dansville, Fremont, and Wayland - Steuben County, New York

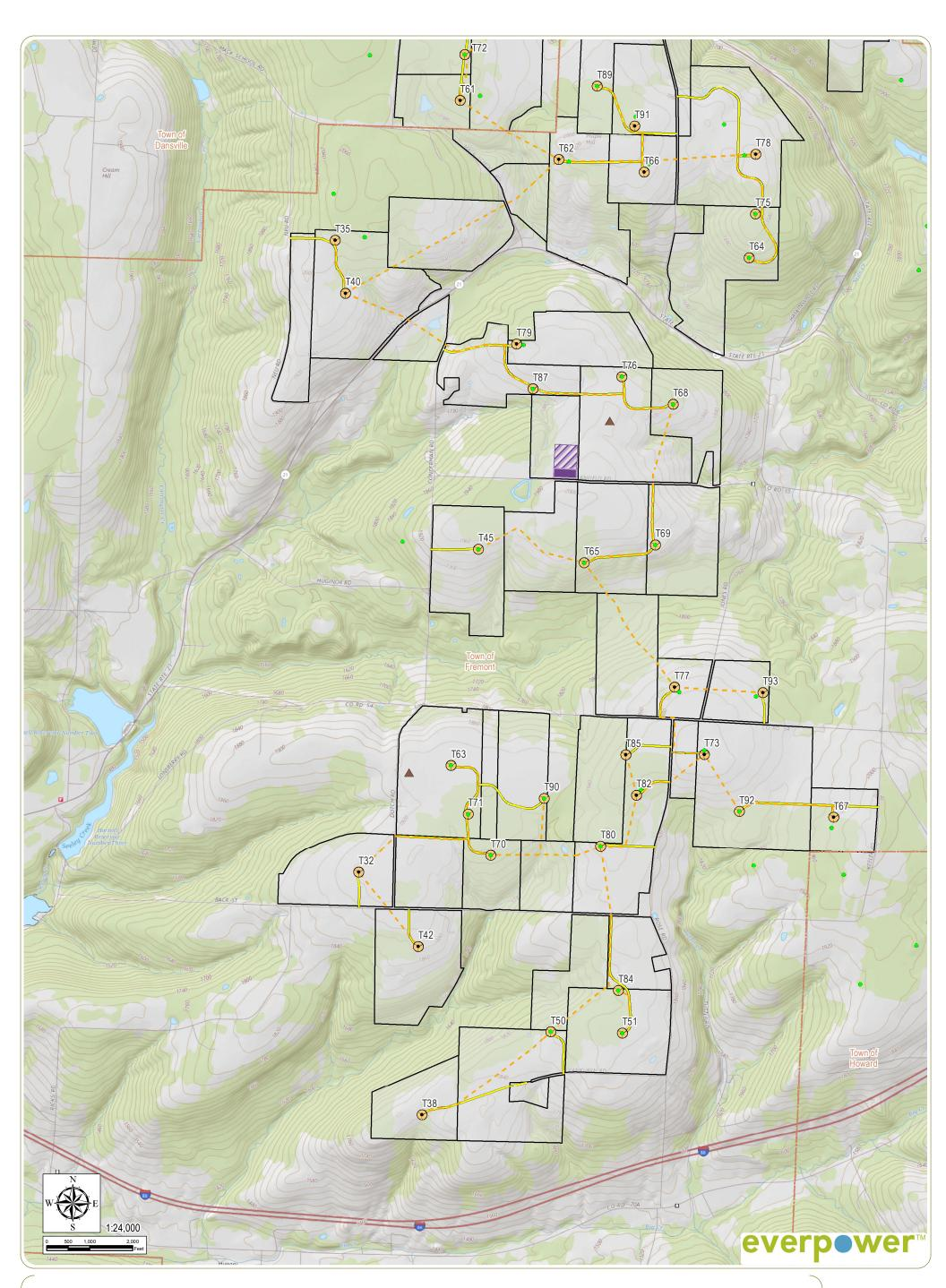
Article 10 Application Figure 3-1: Proposed Major Electric Generating Facility Locations

Notes: 1. Basemap: "USGS TNM Topo Base Map" displayed via the USGS Topo Map Service. **2.** This map was generated in ArcMap on November 20, 2017. **3.** This is a color graphic. Reproduction in grayscale may misrepresent the data.

 \bigcirc Wind Turbine Laydown Yard Sheet 2 of 4 Alternative Wind Turbine O&M Building ٠ Collector Substation Permanent Met Tower 2 1 POI Substation **Buried Collection Line** 3 Overhead Collection Line Facility Site 4 City/Village Boundary Access Road Town Boundary



www.edrdpc.com



Baron Winds Project

Towns of Cohocton, Dansville, Fremont, and Wayland - Steuben County, New York

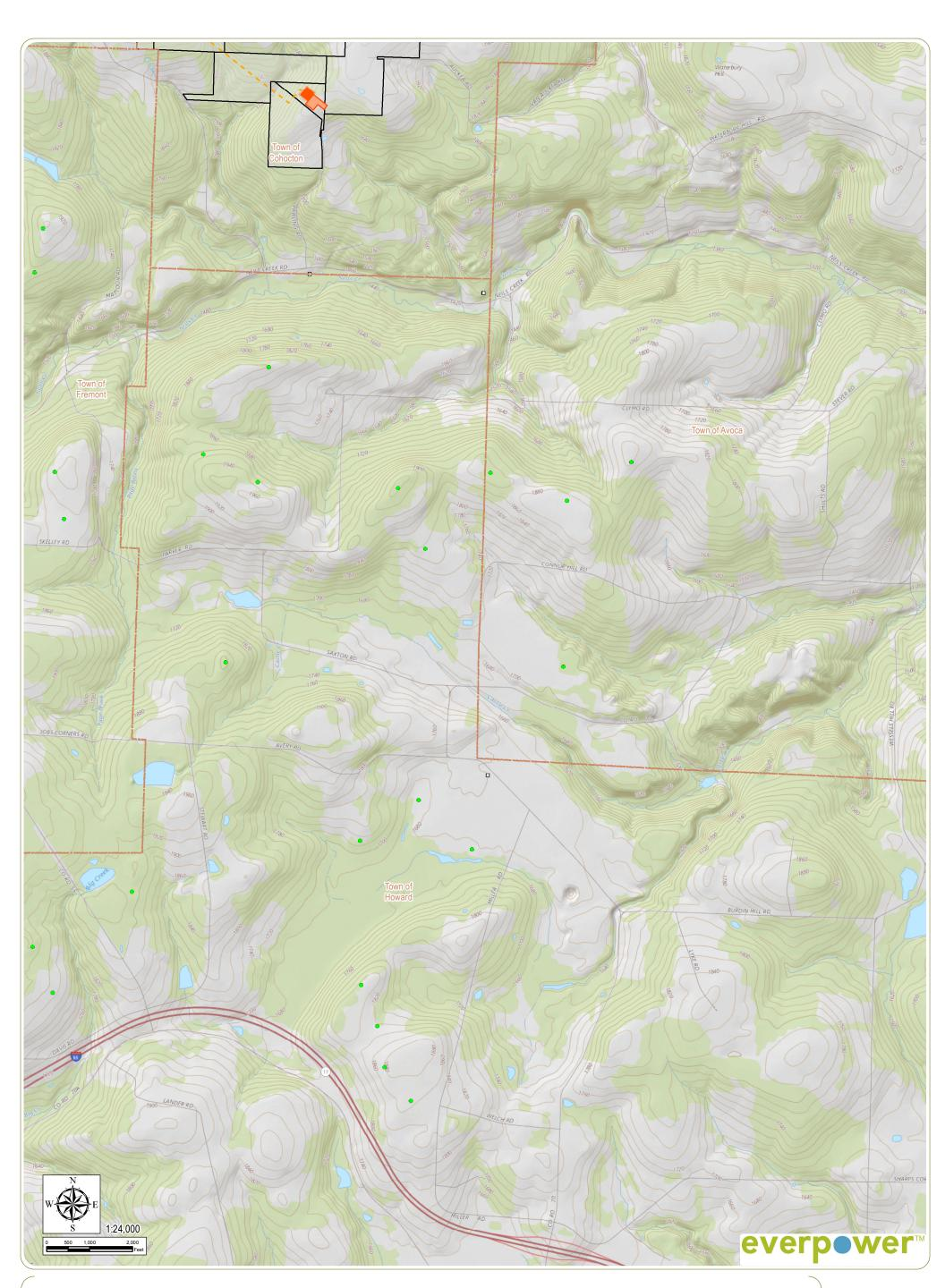
Article 10 Application Figure 3-1: Proposed Major Electric Generating Facility Locations

Notes: 1. Basemap: "USGS TNM Topo Base Map" displayed via the USGS Topo Map Service. **2.** This map was generated in ArcMap on November 20, 2017. **3.** This is a color graphic. Reproduction in grayscale may misrepresent the data.

Wind Turbine \bigcirc Laydown Yard Sheet 3 of 4 Alternative Wind Turbine O&M Building ٠ Permanent Met Tower Collector Substation 2 1 POI Substation **Buried Collection Line** 3 Overhead Collection Line Facility Site 4 City/Village Boundary Access Road Town Boundary



www.edrdpc.com



Baron Winds Project Towns of Cohocton, Dansville, Fremont, and Wayland - Steuben County, New York

Article 10 Application Figure 3-1: Proposed Major Electric Generating Facility Locations

Notes: 1. Basemap: "USGS TNM Topo Base Map" displayed via the USGS Topo Map Service. **2.** This map was generated in ArcMap on November 20, 2017. **3.** This is a color graphic. Reproduction in grayscale may misrepresent the data.





www.edrdpc.com