Appendix A NYSOPRHP Correspondence



ANDREW M. CUOMO

ROSE HARVEY

Governor

Commissioner

July 25, 2016

Mr. Grant Johnson Senior Cultural Resources Specialist EDR 217 Montgomery Street Suite 100 Syracuse, NY 13202

Re: PSC

Baron Winds Project Steuben County, NY

15PR02834

Dear Mr. Johnson:

Thank you for requesting the comments of the Division for Historic Preservation of the Office of Parks, Recreation and Historic Preservation (OPRHP). We have reviewed the submitted materials in accordance with the New York State Historic Preservation Act of 1980 (section 14.09 of the New York Parks, Recreation and Historic Preservation Law). These comments are those of the Division for Historic Preservation and relate only to Historic/Cultural resources. They do not include potential environmental impacts to New York State Parkland that may be involved in or near your project. Such impacts must be considered as part of the environmental review of the project pursuant to the State Environmental Quality Review Act (New York Environmental Conservation Law Article 8) and its implementing regulations (6NYCRR Part 617).

OPRHP has reviewed the following document submitted for this project – *Phase 1A Archaeological Survey and Phase 1B Work Plan, Baron Winds Project, Steuben County, New York* (EDR, June 2016). Based on the information provided, we concur with the proposed Phase IB work plan. Please note that the OPRHP guidelines contain no recommendation regarding any specific ratio of shovel tests to surface collection. The appropriate data gathering technique should be employed based on field conditions.

If you have any questions please don't hesitate to contact me.

Sincerely,

Philip A. Perazio, Historic Preservation Program Analyst - Archaeology Unit

Phone: 518-268-2175

e-mail: philip.perazio@parks.ny.gov via email only

cc: Andrew Davis. PSC

Ben Brazell, Jordon Loucks, Nick Freeland, & Patrick Heaton, EDR

Kevin Sheen & Seth Wilmore, EverPower

Appendix B

Phase 1A Archaeological Resources Survey and Phase 1B Fieldwork Plan



Phase 1A Archaeological Survey and Phase 1B Work Plan Baron Winds Project

Steuben County, New York

Prepared for:

EverPower Wind Holdings, Inc 1251 Waterfront Place, 3rd Floor Pittsburgh, PA 15222 P: 713.265.0350 www.everpower.com

Prepared by:

Environmental Design & Research,
Landscape Architecture, Engineering & Environmental Services, D.P.C.
217 Montgomery Street, Suite 1000
Syracuse, New York 13202
P: 315.471.0688
F: 315.471.1061
www.edrdpc.com



Phase 1A Archaeological Resources Survey & Phase 1B Fieldwork Plan

Baron Winds Project

Towns of Avoca, Cohocton, Dansville, Fremont, Howard and Wayland, Steuben County, New York

Prepared For:



EverPower Wind Holdings, Inc. 1251 Waterfront Place, 3rd Floor Pittsburgh, Pennsylvania 15222 Contact: Kevin Sheen

Phone: (646) 839-8919

Prepared by:



Environmental Design & Research, Landscape Architecture, Engineering, & Environmental Services, D.P.C. 217 Montgomery Street, Suite 1000 Syracuse, New York 13202 www.edrdpc.com

June 2016

MANAGEMENT SUMMARY

SHPO Project Review Number: 15PR02834

Involved State and Federal Agencies: Department of Public Service (DPS), Article 10 Application

Phase of Survey: Phase 1A Archaeological Resources Survey

Location Information: Towns of Avoca, Cohocton, Dansville, Fremont, Howard and Wayland,

Steuben County, New York

Survey Area:

Project Description: Up to 120 wind turbines and associated infrastructure

Project Area: Approximately 37 square miles (APE for Direct Effects = approximately

808.6 acres)

USGS 7.5-Minute Quadrangle Map: Dansville, Wayland, Naples, Prattsburg, Arkport, Haskinville, Avoca,

Rheims, Hornell, Canisteo, Towlesville, Bath, NY

Archaeological Resources Overview: Two previously recorded archaeological sites (the Malter Historic Site

[USN 10113.000008] and the potentially prehistoric/potentially historic Indian Burial site (USN 101109.000024). The Malter Historic Site occurs within the Archaeological Study Area and is not eligible for listing on the the S/NRHP and the Indian Burial Site occurs outside but within 1-mile of the Archaeological Study Area and has not been formally evaluated with

regard to S/NHRP eligibility criteria.

No other previously recorded archaeological sites occur within the

Archaeological Study Area or within a 1-mile radius.

Report Authors: Nicholas P. Freeland, RPA; Patrick J. Heaton, RPA; Grant Johnson,

Andrew Roblee, and Lisa Young

Date of Report: June 2016

TABLE OF CONTENTS

1.0	INTRODUCTION	5
1.1	Purpose of the Investigation	Ę
1.2	Facility Location and Description	6
1.3	NYSOPRHP Consultation	7
1.4	Facility's Area of Potential Effect and Study Area	8
2.0	BACKGROUND AND SITE HISTORY	1
2.1	Geology and Soils	11
2.2	History of the Facility Site	13
2.3	Previous Archaeological Resources Surveys within the Facility Site	19
2.4	Previously Identified Archaeological Sites within the Facility Site	19
2.5	Existing Conditions	21
3.0	ARCHAEOLOGICAL SENSITIVITY ASSESSMENT	23
3.1	Prehistoric Native-American Archaeological Sensitivity Assessment	23
3.2	Historic Period Archaeological Sensitivity Assessment	26
3.3	Prior Ground Disturbance	27
4.0	ARCHAEOLOGICAL RESOURCES SURVEY WORK PLAN	28
4.1	Phase 1B Archaeological Survey Methodology	28
4.2	Archaeological Work Scope	29
4.3	Landscape Classification GIS Model	30
4.4	Archaeological Survey Research Design	31
4.5	Phase 1B Archaeological Survey Report and Delivery of Electronic Data	35
5.0	SUMMARY AND CONCLUSIONS	36
5.1	Potential Effect on Archaeological Resources	36
5.2	Summary of Archaeological Survey Work Plan	37
6.0	REFERENCES	38
LIST (OF TABLES	
Table	1. Impact Assumptions for the Proposed Baron Winds Project	8
Table :	2. Major Mapped Soil Units within the Project APE (Esri and NRCS, 2016a; 2016b; 2016c; NRCS, 2016)	12
Table :	3. Archaeological Sites Located in the Vicinity of the Facility	20
Table 4	4. Prehistoric archaeological sites and isolated finds identified during archaeological surveys for wind projec	ts ir
W	vestern New York State	24

Table 5. Sur	mmary of Prehistoric Archaeological Sites and Isolated Finds by Generalized Landscape Class for V	Vinc
Project	ts in Western New York State	25
LIST OF INS	SETS	
Inset 1. 1817	7 Lay Map of the State of New York (left)	14
	9 Burr Map of the County of Steuben (right)	
	3 Beers Atlas of Steuben County	
	3 Beers Atlas of Steuben County, village of Avoca (left)	
	3 Atlas of Steuben County, village of Liberty (right)	
LIST OF FIG	GURES	
Figure 1.	Regional Project Location	
Figure 2.	Facility Site Topography	
Figure 3.	Facility Site Soils	
Figure 4.	Previously Identified Archaeological Resources	
Figure 5.	1873 Beers Atlas of Steuben County	
Figure 6.	1903 Naples, NY, 1904 Wayland, NY, 1910 Bath, NY, and 1918 Hornell, NY USGS 1:62000 topogra	phic
	quadrangle maps	
Figure 7.	1942 Dansville, NY, 1942 Naples, NY, 1943 Wayland, NY, 1953 Avoca, NY, 1953 Towlesville, NY, 1	954
	Canisteo, NY, 1965 Arkport, NY, 1978 Haskinville, NY, and 1978 Hornell, NY USGS 1:24000 topogra	phic
	quadrangle maps	
Figure 8.	Archaeological Survey Landscape Model	

LIST OF APPENDICES

Appendix A. Photographs

1.0 INTRODUCTION

1.1 Purpose of the Investigation

On behalf of Baron Winds, LLC, Environmental Design & Research, Landscape Architecture, Engineering, & Environmental Services, D.P.C. (EDR) has prepared a Phase 1A archaeological resources survey and Phase 1B work plan for the proposed Baron Winds Project (the Facility), located in the Towns of Avoca, Cohocton, Dansville, Fremont, Howard and Wayland, Steuben County, New York. The Phase 1A survey supports the Preliminary Scoping Statement (PSS) being prepared as part of review of the Project under Article 10 (Certification of Major Electrical Generating Facilities) of the New York State Public Service Law. The information and recommendations included in this report are intended to assist the Department of Public Service (DPS) and the New York State Office of Parks, Recreation and Historic Preservation (NYSOPRHP) in their review of the proposed Project in accordance Article 10. Please note that this report addresses only archaeological resources; information concerning the Project's potential effect on historic-architectural resources has been (and will continue to be) provided to NYSOPRHP under separate cover.

As described in 16 NYCRR § 1001.20 (Exhibit 20: Cultural Resources), an Article 10 application must include:

- (a) A study of the impacts of the construction and operation of the facility interconnections and related facilities on archaeological resources including:
 - (1) a summary of the nature of the probably impact on any archaeological/cultural resources identified addressing how those impacts shall be avoided or minimized;
 - (2) a Phase 1A archaeological/cultural resources study for the Area of Potential Effect (APE) for the facility site and any areas to be used for interconnections or related facilities, including a description of the methodology used for such study;
 - (3) a Phase 1B study, if required, as determined in consultation with OPRHP;
 - (4) where warranted based on Phase I study results as determined in consultation with OPRHP, a Phase II study based on intensive archaeological field investigations shall be conducted to assess the boundaries, integrity and significance of cultural resources identified in Phase I studies. Phase II shall be designed to obtain detailed information on the integrity, limits, structure, function, and cultural/historical context of an archaeological site, as feasible, sufficient to evaluate its potential eligibility for listing on the State or National Register of Historic Places. The need for and scope of work for such investigations shall be determined in consultation with OPRHP and DPS;
 - (5) a statement demonstrating that all archaeological materials recovered during the facility cultural resources investigation shall be cleaned, catalogued, inventoried, and curated according to New York Archaeological Council standards; that to the extent possible, recovered artifacts shall be identified as to material, temporal or cultural/chronological associations, style and function; and that the facility archaeologists shall provide temporary storage for artifacts until a permanent curatorial facility is identified; and
 - (6) an Unanticipated Discovery Plan that shall identify the actions to be taken in the unexpected event that resources of cultural, historical, or archaeological importance are encountered during the excavation process. This plan shall include a provision for work stoppage upon the discovery of possible archaeological or human remains. In addition, the plan shall specify the degree to which the methodology used to assess any discoveries follows the most recent Standards for Cultural Resource Investigations and Curation of Archaeological Collections in New York State. Such an assessment, if warranted, shall be conducted by a professional archaeologist, qualified according to the standards of New York State Archaeological Council.

The purpose of the Phase 1A archaeological resources survey and work plan is to:

- **define the Project's area of** potential effect (APE) relative to archaeological resources;
- determine whether previously identified archaeological resources are located in the APE; and,
- propose a methodology to identify archaeological resources within the APE, evaluate their eligibility for the National Register of Historic Places (NRHP), and assess the potential effect of the Project on those resources.

All cultural resources studies undertaken by EDR in association with the Project have been conducted by professionals who satisfy the qualifications criteria per the Secretary of the Interior's Standards for archaeology (36 CFR 61). The Phase 1A report was prepared in accordance with the *New York State Historic Preservation Office Guidelines for Wind Farm Development Cultural Resources Survey Work* (the *SHPO Wind Guidelines*; NYSOPRHP, 2006) and applicable portions of NYSOPRHP's *Phase 1 Archaeological Report Format Requirements* (NYSOPRHP, 2005).

1.2 Facility Location and Description

EverPower Wind Holdings, Inc. is proposing to construct an up to 300 (MW) wind powered electric generating project located within the Towns of Avoca, Cohocton, Dansville, Fremont, Howard, and Wayland, Steuben County, New York. The regional Facility location and general Facility area (or Archaeological Study Area) is depicted on Figures 1 and 2, respectively. The Facility will be located on leased private land that is rural in nature (Appendix A: Photographs 1-10). The actual footprint of the proposed Facility components will be located within the leased land, and will enable farmers and landowners to continue with farming operations or other current land uses such as forestry practices.

The proposed Facility consists of the construction and operation of a commercial-scale wind power project, including the installation and operation of up to 120 wind turbines, together with approximately 57 miles of associated collection lines (below grade and overhead), approximately 36 miles of access roads, up to 3 permanent meteorological towers, one operation and maintenance (O&M) building, and up to 4 temporary construction staging/laydown areas. To deliver electricity to the New York State power grid, the Applicant proposes to construct a collection substation adjacent to an existing point of interconnection (POI) substation, which interconnects with NYSEG's Hillside-Meyer 230 kV transmission line.

The following terms are used throughout this document to describe the proposed action:

- The Facility: the Baron Winds Project, which includes up to 120 wind turbines and associated infrastructure in the Towns of Avoca, Cohocton, Dansville, Fremont, Howard, and Wayland, Steuben County, New York. (Figures 1 and 2).
- Facility Site: the Facility site is defined as all the property parcels containing proposed Facility components of the current Facility layout.
- Area of Potential Effect (APE) for Direct Effects: The Area of Potential Effect (or APE) for Direct Effects for the Facility is the area containing all proposed soil disturbance associated with the Project. The current Facility layout has an APE for Direct Effects of 808.6 acres.
- The Archaeological Study Area: An approximately 37-square mile box around the APE for Direct Effects which serves as the limits for all analysis associated with the archaeological landscape model (see Figure 2; Section 2.0).

1.3 NYSOPRHP Consultation

16 NYCRR § 1001.20 indicates that the scope of cultural resources studies for a major electrical generating facility should be determined in consultation with NYSOPRHP. In addition, the *SHPO Wind Guidelines* request that cultural resources surveys for wind energy projects include consultation with NYSORPHP to determine an appropriate research design for the identification of archaeological resources.

The Applicant initiated consultation with NYSOPRHP via the Cultural Resources Information System (CRIS) website in May 2015. The consultation submission included the following attachment:

• A copy of the Public Involvement Program Plan (PIP) prepared as part of the Article 10 process, and released in May 2015¹. The PIP is designed to initiate the Article 10 process, and includes consultation with the affected agencies and other stakeholders; pre-application activities to encourage stakeholders to participate at the earliest opportunity; activities designed to educate the public as to the specific proposal and the Article 10 review process, including the availability of funding for municipal and local parties; the establishment of a website to disseminate information to the public and updates regarding the Facility and the Article 10 process; notifications to affected agencies and other stakeholders; and activities designed to encourage participation by stakeholders in the certification and compliance process.

This Phase 1A archaeological survey report and work plan is being prepared in anticipation of a request for such a study from NYSOPRHP. This report includes a map of the Archaeological Study Area, as well as a review of

¹ The Project's Public Involvement Program Plan (PIP) is available on DPS' website here: http://documents.dps.ny.gov/public/Common/ViewDoc.aspx?DocRefId={41CF7D13-276E-4874-B3AF-19336810D736}

archaeological resources within and near the Archaeological Study Area, and a work plan for a subsequent Phase 1B archaeological survey, including a definition of the APE for Direct Effects. Following submission and review of this work plan by NYSOPRHP, EDR anticipates that a Phase 1B archaeological survey will be conducted, as described herein. As stated in Section 1.1, this report addresses only archaeological resources; information concerning the Facility's potential effect on historic architectural resources is being provided to NYSOPRHP under separate cover via the CRIS website.

1.4 Facility's Area of Potential Effect and Study Area

The Project's APE for Direct Effects relative to archaeological resources is defined as those areas where soil disturbance is proposed to occur during construction. The descriptions below characterize anticipated limits of soil disturbance for each proposed Facility component, which cumulatively make up the Baron Winds Project's APE for Direct Effects. Note that the final Facility layout is still being determined. For purposes of describing the APE, the areas of disturbance listed below represent the temporary extent of soil disturbance anticipated to occur during Facility construction and do not represent permanent soil disturbance associated with the Facility. The assumptions provided below present the anticipated size of the Facility (based on the current, preliminary design) and areas of disturbance associated with proposed Facility components. These assumptions provide a basis for preparing an archaeological survey research design (as presented herein in Section 4.4). The archaeological survey will be conducted concurrently with wetland survey and delineation and that a limited number of proposed Facility components will likely be moved following these surveys to reduce impacts to wetlands and archaeological sites.

Table 1. Impact Assumptions for the Proposed Baron Winds Project.

Facility Components	Typical Area of Vegetation Clearing	Area of Total Soil Disturbance (temporary and permanent)	Area of Permanent Soil Disturbance
Wind Turbines and Workspaces	Up to 200' radius per turbine	Up to 200' radius per turbine	0.20 acre per turbine (pedestal plus crane pad)
Access Roads	75' wide per linear foot of road	60' wide per linear foot of road	20' wide per linear foot of road
Buried Electrical Collection Lines	40' wide per linear foot of line per collection line circuit	40' wide per linear foot of line per collection line circuit	None
Overhead Electrical Collection Lines	100' wide per linear foot of line	15' wide per linear foot of line	0.10 acre per pole

Facility Components	Typical Area of Vegetation Clearing	Area of Total Soil Disturbance (temporary and permanent)	Area of Permanent Soil Disturbance
Permanent Meteorological Towers	1 acre per tower	1 acre per tower	0.10 acre per tower
O&M Building and associated site (4,000 – 6, 000 sf)	2.5 acres	2.5 acres	2 acres
Staging Area	5 acres per staging area	5 acres per staging area	None
Collection Substation	5 acres	5 acres	3 acres

- Wind Turbines. A 200-foot radius around each of the 120 proposed wind turbine sites will be cleared of vegetation, temporarily stripped of topsoil, and graded to create a workspace for turbine assembly and erection. This will result in temporary soil disturbance of approximately 2.9 acres per turbine.
- Access Roads. The Facility is proposed to include up to 36 miles of gravel-surface access roads. The
 anticipated permanent width of access roads will be 20 feet. During construction access roads, the anticipated
 width if access roads will be up to 60 feet, within a 75-foot wide road corridor cleared of vegetation (to allow
 for crane movement and oversized vehicles delivering turbine components). The APE for Direct Effects for
 the proposed access roads consists of the maximum extent of soil disturbance.
- Collection Lines. The proposed length of combined overhead and underground collection lines that will
 collect power from the turbines to deliver to the collection substation is approximately 57 miles. Although
 underground cabling is the primary option for the electrical collector system, overhead cables will also be used
 where requested by landowners or where underground installation is prohibitive or infeasible due to
 constraints such as steep slopes, rivers, streams or creek crossings, bedrock etc. The maximum width of
 temporary soil disturbance will be 40 ft for buried collection line construction. The maximum width of temporary
 soil disturbance for overhead collection line construction is 15 ft.
- Meteorological Tower. Up to three permanent meteorological towers are proposed for the Facility. During
 construction, it is anticipated that up to 1-acre of vegetation clearing and temporary soil disturbance may be
 necessary. Following construction, each meteorological tower will occupy approximately 0.1-acre.
- Staging Area. Up to four temporary staging areas/laydown yards, up to 5 acres in size each, are proposed
 for the Facility. Construction of the staging areas/laydown yards will include stripping/stockpiling topsoil,
 grading and compacting the subsoil, and installation of geotextile fabric and gravel.

- O&M Facility. The Facility's O&M facility will be housed in a 4,000-6,000 square-foot building. Construction
 of the proposed O&M building is anticipated to require up to 2.5 acres of soil disturbance.
- Substations. The Facility will require one collection substation which will be constructed adjacent to an existing point of interconnect (POI) substation to allow connection to the existing power grid. Construction of the collection substation is anticipated to disturb up to 5 acres. Since the Facility will use an existing POI substation, there will be no new earth disturbance associated with the POI substation.

Based on these impact assumptions, the **Facility's** APE for Direct Effects is anticipated to be approximately 808.6 acres in size. Note that this represents the total areas that will be temporarily disturbed by construction. Following construction, the operating Facility is anticipated to have a permanent footprint that is significantly smaller and the remaining portions of the APE will be restored to their current use and/or condition. Note that as the Facility design is further refined, the APE for Direct Effects for the Project may change.

2.0 BACKGROUND AND SITE HISTORY

2.1 Geology and Soils

Steuben County occurs within the Allegheny Plateau physiographic province in what is commonly referred to as the "Southern Tier" of New York State. The area is typified by moderately high elevations and a moderate to high degree to topographic relief between prominent ridge tops and major alluvial valleys. The highest elevation in the county is approximately 2,400 feet (732 meters) above sea level which is achieved at two separate locations, Call Hill in the town of Hartsville and Jackson Hill in the town of Jasper. The lowest elevation in the county is 714 feet (218 meters) at Keuka Lake (United States Department of Agriculture, Soil Conservation Service [SCS], 1978). Bedrock in this portion of the Allegheny Plateau is of Devonian Age (circa 416 to 358 million years ago) and consists primarily of horizontally bedded sandstone, siltstone, and shale which formed as deltaic deposits (SCS, 1978).

The area is drained primarily by the Canisteo and Cohocton Rivers, both of which create a general northwest/southeast-trending drainage patterns. The Canisteo and Cohocton Rivers converge to form the Chemung River which is a tributary of the Susquehanna River. The major alluvial valleys in the region were all shaped by glaciers during the Pleistocene (circa 1.8 million to 12,000 years ago) which gives them a broad, U-shaped, character. Interfluvial ridges are typically steep-sided with flat to rolling tops (SCS, 1978). The majority of the county is part of the Susquehanna River watershed which eventually drains into Chesapeake Bay in the Middle Atlantic. Some small portions of the county are also part of the eastern Great Lakes/St. Lawrence River watershed which eventually drains into the Gulf of St. Lawrence in the North Atlantic.

EDR reviewed the *Soil Survey of Steuben County, New York* (SCS, 1978) for data concerning soils within the Project site as well as electronic data for the Chemung, Tioga, and Upper Genesee subbasins from the Environmental Systems Research Institute (ESRI) and the Natural Resources Conservation Service (NRCS) (ESRI and NRCS, 2016a; 2016b; 2016c). A total of 43 mapped soil units occur within the Archaeological Study Area (see Figure 3); however, only nine soil units make up more than 3% of the Archaeological Study Area, individually. They are summarized in Table 2 and depicted in Figure 3. The major mapped soil units consist primarily of channery silty loams and range from poorly drained to well drained (see Table 2).

Table 2. Major Mapped Soil Units within the Project APE (Esri and NRCS, 2016a; 2016b; 2016c; NRCS, 2016).

Map Unit Name	% of Project APE	Soil Horizon Depth	Color	Texture, Inclusions	Slope %	Drainage	Landform
Fluvaquents and Ochrepts	3%	Fluvaquents: H1 - 0 to 12 inches H2 - 12 to 60 inches Ochrepts: H1 - 0 to 11 inches H2 - 11 to 72 inches	Unavailable	Fluvaquents: silt loam silt loam Ochrepts: gravelly sandy loam gravelly sandy loam	0-3%	Poorly drained	flood plains
Fremont silt loam	31%	H1 - 0 to 10 inches H2 - 10 to 32 inches H3 - 32 to 60 inches	Unavailable	silt loam silt loam channery silt loam	2-8%	Somewhat poorly drained	drumlinoid ridges, hills, till plains
Lordstown- Arnot association, steep	4%	Lordstown: H1 - 0 to 9 inches H2 - 9 to 27 inches H3 - 27 to 36 inches H4 - 36 to 40 inches Arnot: H1 - 0 to 9 inches H2 - 9 to 27 inches H3 - 27 to 36 inches H4 - 36 to 40 inches	Unavailable	Lordstown: channery silt loam very channery silt loam extremely flaggy silt loam bedrock Arnot: channery silt loam very channery silt loam extremely flaggy silt loam bedrock	20-40%	Well drained	benches, hills, ridges
Lordstown- Arnot association, very steep	4%	Lordstown: H1 - 0 to 9 inches H2 - 9 to 27 inches H3 - 27 to 36 inches H4 - 36 to 40 inches Arnot: H1 - 0 to 7 inches H2 - 7 to 17 inches H3 - 17 to 21 inches	Unavailable	Lordstown: channery silt loam very channery silt loam extremely flaggy silt loam bedrock Arnot: channery silt loam very channery silt loam bedrock	40-70%	Well drained	benches, hills, ridges
Mardin channery silt loam	4%	Ap - 0 to 8 inches BE - 8 to 12 inches Bw1 - 12 to 16 inches Bw2 - 16 to 20 inches Bx1 - 20 to 36 inches Bx2 - 36 to 57 inches C - 57 to 72 inches	Unavailable	channery silt loam channery silt loam channery silt loam channery silt loam channery silt loam channery silt loam channery silt loam	15-25%	Moderately well drained	drumlinoid ridges, hills, till plains
Mardin channery silt loam	5%	Ap - 0 to 8 inches BE - 8 to 12 inches Bw1 - 12 to 16 inches Bw2 - 16 to 20 inches Bx1 - 20 to 36 inches Bx2 - 36 to 57 inches C - 57 to 72 inches	Unavailable	channery silt loam channery silt loam channery silt loam channery silt loam channery silt loam channery silt loam channery silt loam	2-8%	Moderately well drained	drumlinoid ridges, hills, till plains
Mardin channery silt loam	10%	Ap - 0 to 8 inches BE - 8 to 12 inches Bw1 - 12 to 16 inches Bw2 - 16 to 20 inches Bx1 - 20 to 36 inches Bx2 - 36 to 57 inches	Unavailable	channery silt loam channery silt loam channery silt loam channery silt loam channery silt loam channery silt loam	8-15%	Moderately well drained	drumlinoid ridges, hills, till plains

Map Unit Name	% of Project APE	Soil Horizon Depth	Color	Texture, Inclusions	Slope %	Drainage	Landform
		C - 57 to 72 inches		channery silt loam			
Volusia channery silt loam	3%	Ap - 0 to 9 inches Bw - 9 to 15 inches Eg - 15 to 17 inches Bx1 - 17 to 29 inches Bx2 - 29 to 54 inches C - 54 to 72 inches	Unavailable	channery silt loam channery silt loam channery silt loam channery loam channery loam channery silt loam	3-8%	Somewhat poorly drained	drumlinoid ridges, hills, till plains
Volusia channery silt loam	13%	Ap - 0 to 9 inches Bw - 9 to 15 inches Eg - 15 to 17 inches Bx1 - 17 to 29 inches Bx2 - 29 to 54 inches C - 54 to 72 inches	Unavailable	channery silt loam channery silt loam channery silt loam channery loam channery loam channery silt loam	8-15%	Somewhat poorly drained	hills on uplands

2.2 History of the Facility Site

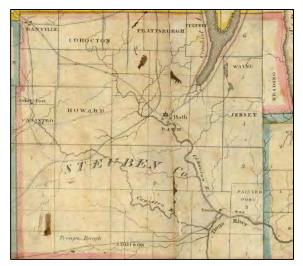
Archives and repositories consulted during EDR's research for the Facility and 5-Mile Study Area included EDR's inhouse collection of reference materials, and online digital collections of the New York State Library, Ancestry.com, New York Heritage, David Rumsey Map Collection, and United States Geological Survey (USGS). Sources reviewed for the historic context of the Facility site include the *History of Steuben County* (Clayton, 1879), the *Pioneer History and Atlas of Steuben County, New York* (Thrall, 1942), and *Steuben County: The First 200 Years, A Pictorial* History (Sherer, 1996). Historic maps reproduced in the report include the 1873 Beers *Atlas of Steuben County, NY* (Figure 5), the 1903 *Naples, NY*, 1904 *Wayland, NY*, 1910 *Bath, NY*, and 1918 *Hornell, NY* USGS 1:62000 topographic quadrangle maps (Figure 6), and the 1942 *Dansville, NY*, 1942 *Naples, NY*, 1943 *Wayland, NY*, 1953 *Avoca, NY*, 1953 *Towlesville, NY*, 1954 *Canisteo, NY*, 1965 *Arkport, NY*, 1978 *Haskinville, NY*, and 1978 Hornell, NY USGS 1:24000 topographic quadrangle maps (Figure 7).

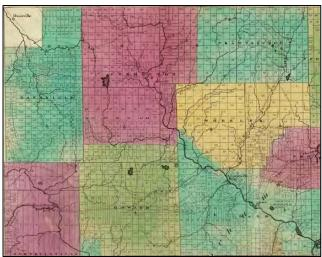
The Facility is located primarily in the Towns of Avoca, Cohocton, Dansville, Fremont, Howard, and Wayland, Steuben County, New York. At the time of European contact and colonization in the eighteenth century, the Facility site was located within the territory of the Seneca Nation of the Iroquois Confederacy and was used as their traditional hunting lands. **The Seneca's permitted various** other tribes to occupy parts of this land as refugees during times of war. This included Munsi and Unami Delawares during the French and Indian War, and Tuscarora Indians in the wake of the Revolutionary War (Clayton, 1879; Folts, 2005).

The first documentation by European sources comes from the French Captain Pierre Pouchot, a French engineering officer stationed at Fort Erie, who made the first topographic map of the area encompassing the county in 1758. The land comprising Steuben County was initially a portion of the large Phelps & Gorham Purchase in 1788. Once surveyed it was sold to Robert Morris in 1790, and sold again to the London-based businessman Sir William Pulteney. The "Pulteney Estate" suffered from poor relations between the land owner and lessees for almost 80 years. This period

saw increased settlement of the county, mostly in the southern towns of Painted Post and the present-day city of Corning, around the convergence of the Tioga, Chemung, and Cohocton Rivers (Clayton, 1879; Folts, 2005).

Steuben County was officially created in March of 1796 after being split from Ontario County (see Inset 1). At the time of the county's formation, the population was approximately 1,000 residents, and by 1820 had grown significantly, exceeding 20,000. The population then grew by roughly 10,000 people every decade through the nineteenth century, leveling off and entering into slight decline during the twentieth century. Settlements originated and flourished primarily in the river valleys and road junctions (see Insets 1 and 2). These settlements were later complimented by the addition of the Corning and Blossburgh and the Erie Railroad lines in 1839, and 1851, respectively. Various portions of townships subsequently annexed to the surrounding counties up to 1854. The first municipal buildings were located in the town of Bath, including the county courthouse, jail, and poor-house (Clayton, 1879; Folts, 2005).





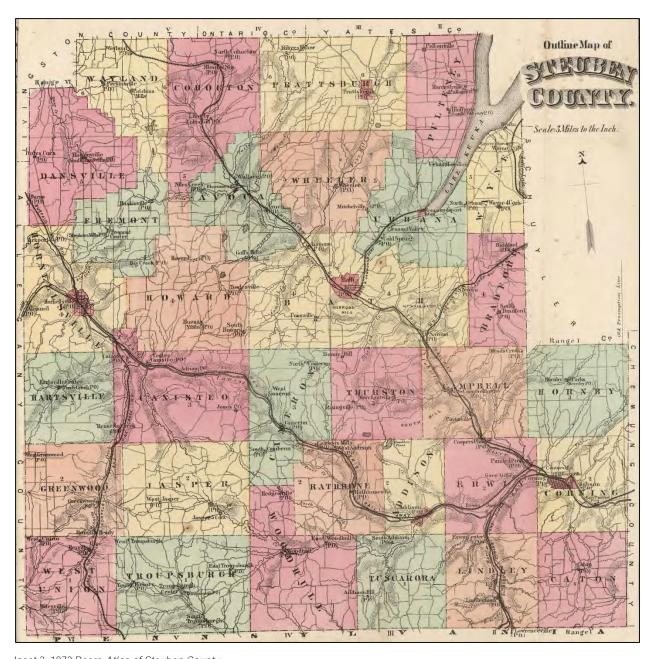
Inset 1. 1817 Lay Map of the State of New York (left)

By 1817, a handful of village centers had been established at the junctions of surface roads and waterways. Eastern portions of the county were eventually annexed by the neighboring counties (Lay, 1817; collections of David Rumsey).

Inset 2. 1829 Burr Map of the County of Steuben (right)

By 1829, several new towns had been formed, and laid out in a generally grid-like pattern. The waterways were being navigated frequently, and are more detailed in this map. Several new villages had been settled at this point (Burr, 1829; collections of David Rumsey).

Steuben County's economy focused mainly on agriculture and lumber, augmented by the utilization of the interconnected system of rivers and canals; the main arteries being the Cohocton River, Canisteo River, and Goff Creek. White pine and hemlock wood was floated to markets as far away as Baltimore via these waterways on rafts known as "arks." The village of Arkport derives its name by virtue of acting as a point of departure for these vehicles. The expansion of the railroads in the mid-nineteenth century increased commerce moderately, in particular with the location of an Erie Railroad mechanic station at Hornell. The increase in travel and accessibility to the countryside resulted in the moderate growth of new villages and hamlets in rural areas (see Inset 3).

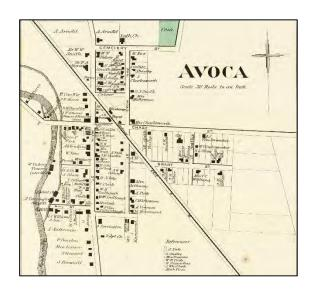


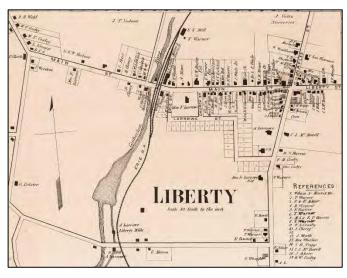
Inset 3. 1873 Beers Atlas of Steuben County
By 1873, railroads were constructed along the rivers and major roads traditionally used for travel and commerce. Village post offices increased in number as villages and settlements became more accessible due to road improvements. The increased number established rural roads depicted on this map also illustrates this development (Beers, 1873; collections of David Rumsey).

This period also saw a major expansion of the built environment in the area during the middle of the nineteenth century, as increased economic activity led to the construction of many residences in the contemporaneous Italianate and Queen Anne styles. The late nineteenth century saw an influx of immigrants from Ireland and Italy via the railroads. The agricultural and industrial base experienced a decline in Steuben County during the twentieth century. The number of dairy farms decreased across the county, and by 1935 most farming was commercial in scale and increasingly mechanized. In Cohocton, the Pollio Cheese Factory, originally the Wetmiller's Creamery built in 1911, closed in 1990.

Yet some manufacturing plants remain, including the Gunlocke Furniture factory at Wayland and the Haines Manufacturing plant at Avoca. Dairy farming has been a staple of the Steuben County economy since the late nineteenth century, along with vineyards (Thrall, 1942; Folts, 1996 & 2005; Fox, 1996; Wright and Wright, 2005a; 2005b; 2005c).

The Town of Avoca was formed in 1843 from the Towns of Bath, Cohocton, Howard, and Wheeler. The first settlers appeared in 1794 and consisted of a handful of Scotch-Irish families from eastern New York. These settlements were formed in the Cohocton River Valley, and include the villages of Avoca and Wallace. Subsequent waves of English, Dutch, German, and Swedish origin arrived in the decades that followed (Sherer, 1996; Wright & Wright, 2005b). The first settlers cleared the dense forests of the valley in order to establish farms, and as a result were part of the initial lumber economy that utilized the waterways to export product. The Erie and Delaware and Lackawanna Railroads were built in 1852 and stations were located in Avoca and Wallace (Inset 4). After the arrival of the railroad the local economy grew and diversified. Factories were constructed throughout the second half of the nineteenth century dedicated to the making of dairy products, furniture, wagons and wheels, beehives, and agricultural equipment. The Village of Avoca was incorporated in 1883. The first school building was erected in 1820, and larger, more modern buildings replaced it at 50-year intervals. The current educational buildings were constructed in 1938 (Thrall, 1942; Sherer, 1996; Wright & Wright, 2005b).





Inset 4. 1873 Beers Atlas of Steuben County, village of Avoca (left)
By 1873, the village of Avoca had developed a small central commercial district adjacent to both the Conhocton (Cohocton) River and the Erie Railroad depot (Beers, 1873; collection of David Rumsey).

Inset 5. 1873 Atlas of Steuben County, village of Liberty (right)
By 1873, the village of Liberty was the center of commerce for the town of Cohocton, which it later adopted as its name (Beers, 1873; collections of David Rumsey).

The Town of Cohocton was formed in June of 1812 from parts of Bath and Dansville. The hamlet of North Cohocton was originally called "Biven's Corners" after an early settler until 1828, when the post office was established under its current name. In a similar manner, the hamlet of Atlanta was known as "Blood's Corners," until 1892. The largest settlement, originally known as "Liberty Corners," evolved into the Village of Cohocton (Inset 5). The town's economy followed the regional pattern of lumber exportation. Dairy and potato farming were established by mid-century, and industrial sites relative to each were operational during the twentieth century. The Village of Cohocton is known for being the birthplace of Orson Fowler, a famous 19th century phrenologist and a chief proponent of the octagon style house. The two National Register-listed sites, the Cohocton Town and Village Municipal Building, and the Larrowe Garage and Cohocton Public Library are located in the village of Cohocton. Cohocton currently has no major employers, and is considered a "bedroom community," as most of its residents travel to nearby communities to work (Thrall, 1942; Folts, 1996; Wright, 2005c).

The Town of Dansville (not to be confused with the nearby village of Dansville in Livingston County) was formed in 1796, one of the original six townships of Steuben County. However, no significant settlements were present in the town until 1804. The first tavern was opened in 1806, and the first school building erected in 1811. The marshes were drained in 1832, which expanded the opportunities for agricultural business. Farming and lumber were early economic staples of the area. The Rogersville Union Seminary was a high school established in 1848 and a large, three-story educational building was constructed in 1852. The school was torn down in 1907. Stony Brook State Park was established in 1928, and its public buildings and trails were created by the Civilian Conservation Corps in the 1930s. Agricultural transport business and potato farming are still an economic driver in the town of Dansville (Clayton, 1879; Thrall, 1942; Wright & Wright, 2005a; 2005b; 2005c).

The Town of Fremont was settled beginning in 1812, and was formed in November if 1854 from parts of Hornellsville, Dansville, Wayland, and Howard. It was named after the Colonel John C. Fremont of California, who ran as the first Republican party presidential candidate that year. Early economies involved timber and dairy farming. There were four cheese factories in the township in the mid-19th century (Thrall, 1942; Spencer, 2005). The first businesses were typical of the area, with a saw mills and dairy enterprises. A significant development in the milling of flour came in 1833 when Elisha Stephens utilized new technology to manufacture white flour. This drew patrons from far away and was a source of economic pride and energy, and Stephen's Mills became synonymous with the settlement that grew around the mill. The City of Hornell acquired the mill site in 1908. Dairy and potato farming remain chief economic staples (Thrall, 1942; Spencer, 1996; Wright & Wright, 2005a; 2005b; 2005c).

The Town of Howard was formed in 1812 from Bath and Dansville. The first settlers to the area now occupied by the Village of Howard were the Bennett brothers Daniel and Jacob, and as a result the area comprising the village was

known as Bennett's Flats for many years. The waterways utilized by the neighboring townships to support the timber business were not proximately located to Howard, and so the early businesses existed mainly to support the settlers. The coming of the railroad to the area caused a reduction of the population of Howard, whose residents most likely relocated to nearby regional centers. Howard's first two-room school house, built in 1939, is possibly the only Art Deco building in the township. New York State Route 17 was built through the village in 1968 and 1969, bringing additional traffic but not any significant commercial growth. In the late twentieth and early twenty-first centuries, dairy farming continues to be the chief industry (McMaster, 1853; Thrall, 1942; McCallum, 1996; Wright & Wright, 2005).

The Town of Wayland was formed in 1848 from the towns of Cohocton and Dansville. Adam Zimmerman was the first settler to the area in 1806. There was a plank road constructed between Wayland and Dansville n 1842, which helped encourage very early economic development in taverns and hotels constructed along the route. Timber and dairy farming sustained the economy of Wayland until the 1870s, when tourism around Loon Lake began to grow significantly. Portland cement and silk products were made in the early twentieth century. The Gunlocke chair factory has been in production since 1902 at the south end of the village (Thrall, 1942; Scott, 1996; Wright & Wright, 2005).

Historic maps reflect the robust nineteenth century settlement and expansion of the towns within the county and the, and the relative lack of population growth throughout the twentieth century. The 1873 Beers *Atlas of Steuben County, New York* (Figure 5) shows populations within the Archaeological Study Area concentrated around the villages that had formed at major crossroads, or had grown around railroads and waterways throughout the county. The villages of Avoca, Liberty (later renamed Cohocton) and Wayland are the most significant population and commercial centers within the five-mile study area, with numerous hamlets depicted throughout the towns, and residences spaced regularly along roads that primarily follow waterways and topographic lines.

The 1903 *Naples, NY*, 1904 *Wayland, NY*, 1910 *Bath, NY*, and 1918 *Hornell, NY* USGS 1:62000 topographic quadrangle maps (Figure 7) shows a similar condition to the 1873 Beers maps, with a more formalized and defined network of roads located throughout the Archaeological Study Area. The villages of Avoca, Cohocton and Wayland appear to have increased in size, with additional growth noticeable in the nearby hamlets of Atlanta and Perkinsville. Development is relatively sparse in much of the Archaeological Study Area, though several schools are noted on the maps. The 1942 *Dansville, NY*, 1942 *Naples, NY*, 1943 *Wayland, NY*, 1953 *Avoca, NY*, 1953 *Towlesville, NY*, 1954 *Canisteo, NY*, 1965 *Arkport, NY*, 1978 *Haskinville, NY*, and 1978 *Hornell, NY* USGS 1:24000 topographic quadrangle maps² (Figure 7) show significant expansion of the villages of Dansville and Hornell, northwest and southwest or the

Phase 1A Archaeological Resources Survey and Work Plan - Baron Winds Project

² The 1978 photorevised editions of these maps have been used to provide the most consistency regarding the state of development of the landscape and built environment in the mid-to-late twentieth century. Changes on the maps from their original publishing date are displayed in pink.

Archaeological Study Area, respectively. In addition, Interstates 86 and 390 have been constructed through the study area with some noteworthy additional development in the villages of Avoca, Cohocton and Wayland adjacent to the newly constructed highways. The rural portions of the study area appear to be relatively unchanged from their depiction on previous historic maps, with the exception of lakeside housing that has been constructed on the shores of larger water bodies such as Loon Lake.

2.3 Previous Archaeological Resources Surveys within the Facility Site

Two previous Phase 1A/B archaeological survey have been undertaken within the Archaeological Study Area (see Figure 4). In 2006, the Public Archaeology Facility at the State University of New York at Binghamton (PAF) conducted a Phase 1 archaeological survey for a bridge replacement on New York State Route 21 in the Town of Fremont (06SR56489) (PAF, 2006a) and in 2010, David Perry conducted a Phase 1 archaeological survey for the Babcock Road Cell Tower in the town of Fremont (10SR60219) (Perry, 2010) (Figure 4). PAF (2006a) excavated 31 shovel test pits (STPs) at 50- and 25-foot (15- and 7.5-meter) intervals. They recovered 43 historic artifacts and identified a buried foundation and cellar fill associated with a map-documented structure (MDS). The artifacts and foundations were designated as the Malter Site (USN 10113.000008) which was recommended as not eligible for listing on the State/National Register of Historic Places (S/NRHP) with no further work (see additional discussion below) (PAF, 2006a). Perry (2010) excavated 11 STPs at 100-foot (31-meter) intervals and did not identify any cultural material.

2.4 Previously Identified Archaeological Sites within the Facility Site

The NYSOPRHP *Phase 1 Archaeological Report Format Requirements* (NYSOPRHP, 2005) indicate that Phase 1A survey reports should include a summary of previously identified archaeological sites located within one mile of the project. There are two previously reported archaeological sites located within approximately one mile of the Archaeological Study Area, as summarized in Table 3. The Malter Site (USN 10113.000008) consists of a historic debris scatter and foundation which represent the remains of a pre-1918 farmstead. The site was recommended as not eligible for listing on the NHRP by PAF (2006a). The site occurs within the Archaeological Study Area; however, based on current Facility design, the site does not occur within the APE for Direct Effects.

The Indian Burial site (USN 10109.000024) consists of a possible Native American burial site located outside the Archaeological Study Area (but within 1-mile of the Archaeological Study Area) noted on an 1889 map of the James Cleland Farm in the Town of Cohocton. According to documentation on file in the CRIS database, the notation indicating the potential location of the Native American burial was made in the late 1980s or early 1990s and appears to have been made in error (Folts, 1999). Folts (1999) notes that there was a 19th century Euroamerican grave in the field near the location of the alleged "Indian Burial" and that the notation on the 1889 map may erroneously refer to the historic Euroamerican grave as the Native American burial. He goes on to note that the grave site was plowed over at some

point in the 1990s and the grave is no longer visible on the ground surface (Folts, 1999), although its subsurface components presumably remain intact.

One NYSM site (NYSM 2489) occurs within 1-mile of the Archaeological Study Area, although not actually within the Archaeological Study Area. The site is located on a slope overlooking the Cohocton River Valley to the east. Despite its NYSM number, this site is described in the CRIS database as "Bart's gravel pit – paleofauna" indicating it is a paleontological site, likely containing the remains of Pleistocene megafauna, with no human associations. Additionally, Six NYSM sites (NYSM Nos. 1691, 1692, 1693, 1694, 1695, and 4852) are present in the vicinity of the Village of Avoca along the Cohocton River approximately 1.8 miles (2.9 km) east of the Archaeological Study Area. The consist primarily of prehistoric sites reported by the State University of New York at Buffalo during the 1960s (Engelbrecht, 1970). These sites are well outside the Facility site and will not be impacted by the proposed Facility; however, they serve to illustrate the predominant pattern of prehistoric settlement in the area which focused on large alluvial valleys (e.g., Funk, 1993; PAF, 2009).

Table 3. Archaeological Sites Located in the Vicinity of the Facility.

Site Identifier	Site Name	Time Period	Site Description	Distance from Archaeological Study Area	S/NRHP Eligibility
10113.000008	Malter Site (SUBi 2603)	Historic	Historic foundations and artifacts	Within Archaeological Study Area	Recommended not eligible
10109.000024 Indian Burial Site F		Prehistoric	Possible prehistoric Native American burial site/possibly 19 th century Euroamerican grave/family plot	Approximately 1 mile (1.6 km) east of the Archaeological Study Area	Unevaluated
NYSM 2489	Bart's Gravel Pit – Paleofauna	Paleontological	Fossilized mammal remains – no archaeological component	Approximately 0.3 miles from Archaeological Study Area	N/A
		Avoca Villag	je Area NYSM Sites		
NYSM 1691	BTH 5-1:UB 517	Prehistoric	(Engelbrecht, 1970:144-145)	Approximately 1.8 miles from Archaeological Study Area	Unevaluated
NYSM 1692	BTH 6-1:UB 609	Prehistoric	(Engelbrecht, 1970:146-147)	Approximately 1.8 miles from Archaeological Study Area	Unevaluated
NYSM 1693	BTH 7-1, UB 610	Prehistoric	Albert Fox collection of pottery from the Cohocton River and Castle Creek (Engelbrecht, 1970:148-149)	Approximately 1.8 miles from Archaeological Study Area	Unevaluated

Site Identifier	Site Name	Time Period	Site Description	Distance from Archaeological Study Area	S/NRHP Eligibility
NYSM 1694	BTH 8-1, UB 515	Prehistoric	(Engelbrecht, 1970:150-151)	Approximately 1.8 miles from Archaeological Study Area	Unevaluated
NYSM 1695	BTH 9-1, UB 514	Prehistoric	One possible Adena Point with broken base, tip, and two pieces of blue glass. (Engelbrecht, 1970:152-153)	Approximately 1.8 miles from Archaeological Study Area	Unevaluated
NYSM 4852	Village	Prehistoric	"Village site in Avoca on the Haskins Farm" (Parker, 1922:697)	Approximately 1.8 miles from Archaeological Study Area	Unevaluated

2.5 Existing Conditions

The Facility is proposed to be located in a rural portion of Steuben County, which is characterized by a mix of agricultural and forested land (see Appendix A: Photographs 1-10). Currently, the APE for Direct Effects occurs predominantly in agricultural lands (see Appendix A: Photographs 4-10). According to the Steuben County Agricultural and Farmland Protection Plan, "agriculture has historically been a critical component of the economy of Steuben County. While changing economic conditions and consolidation of the food and agriculture industries have challenged community-based farms, 15% of Steuben County employees still work in the agricultural industry and related supply chains. The impact of agriculture on the county's economy is significant." Of the 1,667 farms in operation in 2012, the vast majority were small operations. The Towns of Howard, Cohocton, and Wayland have the highest concentration of large farming operations in the County, and the highest concentration of field crops (Steuben County Planning Department et al., 2015).

Existing conditions within the Archaeological Study Area have been observed and evaluated via examination of aerial imagery for the vicinity and limited site visits. Land-use in the area is fairly typical of the Southern Tier and consists of agricultural fields (see Appendix A: Photographs 4-10), scattered residential development along area roadways, and large tracts of undeveloped second-growth forest (see Appendix A: Photographs 1-3). General observations of existing conditions within the vicinity of the Facility site include the following:

 The Archaeological Study Area is characterized by a patchwork of forested woodlots, open agricultural fields (primarily hay and corn), pasture, reverting former agricultural lands in various stages of secondary succession, and scattered residences and farms.

along area ro	adways.			

3.0 ARCHAEOLOGICAL SENSITIVITY ASSESSMENT

3.1 Prehistoric Native-American Archaeological Sensitivity Assessment

As described in Section 2.3 of this report, one previously recorded archaeological site with a potential prehistoric component (USN 10109.000024, the possible "Indian Burial") occurs within 1 mile of the Archaeological Study Area. A cluster of six previously recorded prehistoric sites occurs in the vicinity of the Village of Avoca on the Cohocton River approximately 1.8 miles east of the Archaeological Study Area. In general, major prehistoric sites in this region occur within large alluvial valleys, often at stream/river confluences and often within the floodplain or on a lower terrace. Therefore, given the overall upland nature of the Facility site, it is considered of low sensitivity for major prehistoric archaeological sites.

As part of the background research for the current Phase 1A survey and Phase 1B work plan, EDR reviewed several previous Phase 1B archaeological surveys conducted for wind facilities in western New York. The studies reviewed were conducted in Steuben and Chautauqua counties and occur in similar landscapes and environmental settings to the currently proposed Baron Winds Project (i.e., the all occurred within the northern Allegheny Plateau, in areas characterized by moderate to high topographic relief). Table 4 summarizes the prehistoric archaeological resources (sites and isolated finds) identified during these surveys, and Table 5 summarizes the number of resources identified within each landscape classification zone. Due to the different terminologies used to describe landscape zones by different researchers, the following tables landscape classifications that are simpler and more general than those used in the current Phase 1B work plan presented in Section 4 of this document. It should be noted that EDR also reviewed the Phase 1B surveys for the (proposed) Allegany and (constructed) Howard wind projects. The Phase 1B surveys for these projects included 1,451 and 880 STPs, respectively, but did not identify any prehistoric archaeological sites or isolated finds.

Per the data summarized in Tables 4 and 5, it is immediately evident that more prehistoric cultural resources (both sites and isolated finds) have been identified in upland settings (ridges or saddles) near water (wetlands or streams) than in any other setting. Part of this is due to the siting of windfarms which preferentially selects upland locations. Therefore, upland settings have seen more extensive archaeological survey than valley walls and valley bottoms. For instance, in the recent archaeological survey for the Cassadaga Wind Project (EDR, 2016a) approximately 63% of the archaeological survey was undertaken on upland landforms (both near water features and away from them). However, the preference for upland locations *near water features* is notable and should be considered significant. It is not surprising that prehistoric peoples preferred locations proximate to streams or wetlands because these water features offer not only fresh water for drinking and cooking, but also more diverse floral and faunal resources than areas away from water.

Table 4. Prehistoric archaeological sites and isolated finds identified during archaeological surveys for wind projects in western New York State.

western new York St	atc.		NDIID		Fauch colored FDD
Project	Site Name/Number	Site Type ¹	NRHP Eiligibility	Landscape Class	Equivalent EDR Landscape Class
Allegany Wind (Cattauragus County) (John Milner Associates, Inc. [JMA])	No prehistoric archaeological sites	N/A	N/A	N/A	N/A
Howard Wind (Steuben County) (JMA, 2006a)	No prehistoric archaeological sites	N/A	N/A	N/A	N/A
	Pine Hill 1 (SUBi- 2612)	Isolated find	Not eligible	Uplands overlooking headwaters	Upland ridge/saddle near wetland/stream
	Pine Hill 2 (SUBi- 2613)	Isolated find	Not eligible	Uplands overlooking headwaters	Upland ridge/saddle near wetland/stream
Cohocton Wind (Steuben County) (PAF, 2006b)	Lent Hill 1 (SUBi- 2614)	Isolated find	Not eligible	Uplands – no headwaters	Upland ridge/saddle – no water
	Lent Hill 2 (SUBi- 2615)	Isolated find	Not eligible	Uplands overlooking headwaters	Upland ridge/saddle near wetland/stream
	Dutch Hill 1 (SUBi- 2618)	Site	Unevaluated	Uplands overlooking headwaters	Upland ridge/saddle near wetland/stream
Prattsburg Wind (Steuben County) (PAF, 2006c)	Burke Road (SUBi- 2545)	Isolated find	Not eligible	Upland plateau overlooking feeder drainage	Upland ridge/saddle near wetland/stream
	AR-AA IF-1	Site	Not eligible	Upland near water	Upland ridge/saddle near wetland/stream
	Arkwright Campground I	Site	Not eligible	Upland near water	Upland ridge/saddle near wetland/stream
	C23 IF-1	Site	Not eligible	Upland near water	Upland ridge/saddle near wetland/stream
Arkwright Wind (Chautauqua	Cannon I	Site	Unevaluated	Valley wall near water	Valley wall near wetland/stream
County) (Tetra Tech, 2008a; 2009a; 2009b) ²	Cannon II	Site	Unevaluated	Upland near water	Upland ridge/saddle near wetland/stream
2009a, 2009b)²	Isolated Find T27/I	Site	Unevaluated	Valley wall – no water	Valley wall – no water
	Isolated Find T46R/I	Isolated Find	Unevaluated	Upland near water	Upland ridge/saddle near wetland/stream
	Jurczak I Site	Site	Unevaluated	Upland no water	Upland ridge/saddle - no water
	Lehman I	Site	Unevaluated	Valley wall near water	Valley wall near wetland/stream

Project	Site Name/Number	Site Type ¹	NRHP Eiligibility	Landscape Class	Equivalent EDR Landscape Class
	Maslach I	Site	Unevaluated	Upland near water	Upland ridge/saddle near wetland/stream
	Allenbrand Precontact Site 2 (USN 01304.002069)	Site	Not eligible	Upland ridge near wetland	Upland ridge near wetland
	Allenbrand Precontact Site 3 (USN 01304.002070)	Site	Not eligible	Upland saddle near wetland	Upland saddle near wetland
Cassadaga Wind (Chautauqua County) (EDR,	Charrington Creek Precontact Site 1 (USN 01306.000351)	Site	Not eligible	Upland ridge near wetland	Upland ridge near wetland
2016b)	Green Highlands Precontact Site 1 (USN 01304.002072)	Isolated Find	Unevaluated	Upland ridge – no water	Upland ridge – no water
	Williams Precontact Site 1 (USN 01304.002079)	Site	Not eligible	Valley wall – no water	Valley wall – no water
	Williams Precontact Site 2 (USN 01304.002080)	Site	Not eligible	Valley wall – no water	Valley wall – no water

¹To compensate for differing methodologies and terminologies, an Isolated Find is defined as a single prehistoric artifact with no associated artifacts or features; whereas a Site was defined as two or more prehistoric artifacts.

Table 5. Summary of Prehistoric Archaeological Sites and Isolated Finds by Generalized Landscape Class for Wind Projects in Western New York State.

Generalized landscape class (simplified from EDR's classification)	Prehistoric Sites	Prehistoric Isolated finds
Upland near water	9 (60%)	4 (57%)
Upland – no water	1 (7%)	2 (29%)
Valley wall near water	2 (13%)	1 (14%)
Valley wall – no water	3 (20%)	0 (0%)
Total	15 (100%)	7 (100%)

Based on EDR's experience conducting archaeological surveys for other wind energy projects, the majority of archaeological sites that are identified during surveys for wind projects are historic period sites (e.g., farmsteads and similar). This is typically attributed to the upland and relatively marginal (from a natural resource perspective) character of many wind project sites, which are often sited on ridges or other elevated areas away from the river valleys and

²AR-AA IF-1, C-23 IF-1, and Jurczak Site I were not assigned specific landscape classifications by Tetra Tech (2009a), so classification was derived from the site descriptions for the purposes of this analysis.

waterbodies that served as attractive resources for larger Native American settlements. This is the case with the currently proposed Facility. As previously discussed, there are several previously recorded Native American archaeological sites in the Village of Avoca approximately 1.8 miles west of the Archaeological Study Area. However, these sites are located on the Cohocton River, a major alluvial valley, in a significantly different environmental setting than any within the current Facility site. Therefore, the overall prehistoric archaeological sensitivity of the Facility Site is considered to be low; however, areas in close proximity to perennial streams and wetlands are considered to have an elevated sensitivity for prehistoric archaeology relative to the rest of the Facility site.

3.2 Historic Period Archaeological Sensitivity Assessment

As described in Section 2.4 and illustrated on historic maps (see Figures 5-7), the Project site has a historic-period occupation history since at least the early-nineteenth century. There is one previously recorded historic archaeological sites within 1 mile of the Archaeological Study Area (USN 10113.000008 – the Malter Site). The Malter site consists of a historic debris scatter and foundation/feature fill which represent the remains of a pre-1918 farmstead. The site was recommended as not eligible for listing on the NRHP by PAF (2006a) with no further work.

The locations of former structures within and near the Project site are shown on the Beers 1881 *Illustrated Historical Atlas of the County of Steuben County, New York* (Figure 5), the 1903 *Naples*, 1904 *Wayland*, 1910 *Bath*, and 1918 *Hornell, NY* 15 minute series topographic maps (Figure 6), and the 1918 Hornell, 1942 *Danville*, 1942 *Naples*, 1943 *Wayland*, 1953 *Avoca*, 1965 *Arkport*, and 1978 *Haskinville*, *NY* 7.5 minute series topographic maps (Figure 7).

MDS locations within the Facility site are generally located adjacent to existing roadways. In some instances, MDS represent existing buildings and/or farms. In other instances, the MDS locations are abandoned structures that now may be represented only by archaeological remains. Potential archaeological resources associated with these MDS locations could include abandoned residential and/or farmstead sites, wherein the complete residential and/or agricultural complex consisting of foundations, structural remains, artifact scatters, and other features, would constitute an archaeological site. In other locations more limited remains of these sites, perhaps represented by only a foundation or an artifact scatter, may be extant.

Areas located in the immediate vicinity (within approximately 200 feet) of MDS locations are considered to have a high potential for the presence of historic-period archaeological resources. The remaining (non-MDS) portions of the Facility site exhibit minimal (if any) likelihood for significant historic period archaeological sites to be present.

3.3 Prior Ground Disturbance

The NYAC Standards indicate that Phase 1 archaeological survey is not necessary in wetland areas, previously disturbed areas, and areas where slopes exceed 12-15% (NYAC, 1994). Slope is anticipated to be a relatively minor factor in the archaeological sensitivity of the Facility site, as steep slopes are fairly limited within the Facility site, and much of the APE for Direct Effects occurs on relatively flat to rolling ridge tops and saddles. Wetland communities within the Project site are being investigated as part of the environmental review for the Facility. In general, Facility components have been and will be sited to minimize impacts to wetland communities.

Previous ground disturbance within the Facility site is for the most part limited to previous or ongoing agricultural activities. Farming is not considered significant in terms of its potential to affect the integrity of archaeological resources (NYAC, 1994; NYSOPRHP, 2005). Additionally, some areas immediately adjacent to existing roads within the Facility site include drainage ditches, culverts, and areas of cut and/or fill. With the exception of these areas, the Facility site in general does not appear to have been subjected to significant previous disturbance.

4.0 ARCHAEOLOGICAL RESOURCES SURVEY WORK PLAN

4.1 Phase 1B Archaeological Survey Methodology

The APE for Direct Effects for the Project includes active agricultural lands (including pastures, corn and hay fields), open meadows, forested/shrubland areas, and steeply sloped areas (i.e., areas in excess of 12-15% slopes per the NYAC Standards [NYAC, 1994]). Following previously used fieldwork methods, it is anticipated that EDR's additional archaeological survey work in these areas will consist of the following:

- Corn fields. In existing corn fields and/or previously cultivated areas with greater than 80% ground-surface visibility, EDR personnel will conduct a pedestrian surface survey to determine whether archaeological sites are present (in accordance with the NYAC Standards; NYAC, 1994). In these areas, EDR personnel will traverse the APE for Direct Effects along transects spaced at three to five-meter intervals while inspecting the ground surface for artifacts and/or archaeological features. The timing for this work is critical because surface survey needs to be conducted after a field has been freshly plowed and disked, and preferably following a rain event. If any artifacts or other indication of an archaeological site is observed on the ground surface, then the location of all finds will be recorded using sub-meter accuracy Global Positioning System (GPS) equipment. After recording the locations of all artifacts and/or features in a given area, EDR personnel will collect observed artifacts (or a sample thereof) for subsequent laboratory identification and analysis, in accordance with standard archaeological methods.
- Hay fields, forests, and shrubland. In selected areas not suitable for pedestrian surface survey, EDR personnel will excavate STPs to determine whether archaeological sites are present. STPs will be excavated along transects or in grid patterns at 5-meter (16-foot) intervals within selected areas to provide for intensive sampling of the various environmental zones within the project site (per the SHPO Wind Guidelines; see Landscape Classification Geographic Information System [GIS] Model section below). STPs excavated for the Project will be 30-50 cm (12-20 inches) in diameter and excavated to sterile subsoil or the practical limits of hand excavation (in accordance with the NYAC Standards; NYAC, 1994). Field notes for each STP will be recorded on standardized forms that describe soil stratigraphy, record whether any artifacts were recovered, and note any other relevant observations. All soils excavated from STPs will be screened through 0.25-inch hardware cloth. If prehistoric Native American artifacts are recovered from an isolated STP, then up to eight additional STPs will be excavated at one-meter and three-meter intervals around the original STP to determine whether the artifacts represent an isolated find or may indicate the presence of a more substantial archaeological site.
- Steeply sloped, wetland, and disturbed areas. No systematic archaeological survey work is proposed in steeply sloped areas, delineated wetlands, or areas where visual inspection can confirm previous soil

disturbance (per the *NYAC Standards*; NYAC, 1994). In these areas, archaeological survey will be restricted to pedestrian walkover supplemented by judgmental shovel testing if indications of a potential archaeological site are observed (e.g., foundations, structural remains, or rock overhangs suitable for use as shelters).

4.2 Archaeological Work Scope

The Phase 1B survey methodology proposed in this Work Plan was designed in accordance with the 2006 SHPO Wind Guidelines (NYSOPRHP, 2006). This approach entails using the acreage of the project's archeological APE (i.e., the APE for Direct Effects) to determine the appropriate level of effort required for the Project, and then concentrating survey efforts within selected portions of each landscape class identified in the Geographic Information System (GIS) model. Table 6 provides the APE for Direct Effects associated with each Facility component, distinguishing proposed pedestrian surface survey areas (i.e., cultivated areas) from proposed shovel testing areas (i.e., wooded or idle areas). Based on review of aerial imagery for the Project site, it is estimated that approximately 35% of the APE for Direct Effects occurs in agricultural fields where pedestrian surface survey will be possible. This is only an estimate and the actual proportion of pedestrian surface survey conducted during the Phase 1B survey effort may be higher or lower than this. The extent of shovel testing will be adjusted in accordance with any adjustments to the extent of pedestrian surface survey so that the overall extent of survey coverage proposed in this work plan will remain the same.

Table 6. Anticipated Phase 1B Archaeological Survey APE and Methods

Project Component	APE for Direct Effects (acres)	Portion of APE within Agricultural Areas Potentially Suitable for Pedestrian Surface Survey (acres)	Portion of APE within Non-Agricultural Areas Where it is Assumed Archaeological Survey Would be Accomplished via Shovel Testing ² (acres)
Wind Turbines	345.4	110.2	235.2
Access Roads ¹	213.3	74.4	138.9
Collection Lines ¹	219.4	55.6	163.8
Meteorological Towers ³	3.0		
Staging Areas ³	20		
O&M Facility ³	2.5		
Collection Substation	5	1.7	3.3
Total	808.6		

¹ In areas where access roads or collection lines overlap turbine workspaces, the overlapping acreage is included under turbine workspaces (and excluded from access road and buried electrical lines) to avoid duplication. Similarly, in areas where buried electrical lines are within the access road width of disturbance, the overlapping acreage is included under access roads.

² For instance, forested and/or idle areas are typically not suitable for pedestrian surface survey. However, these estimates do not take into account steeply sloped areas, where no systematic shovel testing will be conducted (see Section 3.3, above).

³ These components have not been sited as of this Phase 1A report. Therefore, they are not attributed to specific survey techniques (i.e., shovel testing or pedestrian surface survey) or landscape classifications (see Section 4.2).

4.3 Landscape Classification GIS Model

EDR performed a Geographic Information System (GIS)-based landscape classification analysis for the Archaeological Study Area in accordance with the *SHPO Wind Guidelines*. The landscape classification identified environmental zones within the Archaeological Study Area following the example set forth in the New York State Museum Bulletin entitled *Archaeological Investigations in the Upper Susquehanna Valley, New York State* (Funk, 1993).

The landscape classification model was created based on a digital elevation model (DEM) obtained from the United States Geologic Survey (USGS) National Elevation Dataset (NED), which provides basic elevation information for earth science studies and mapping applications in the United States (USGS, 2015). The resolution of the DEM used for this analysis was 10 by 10 meters. According to this data, the elevation within the Archaeological Study Area site ranges from approximately 1,350 to 2,145 feet (412 to 654 meters). Based on elevation alone, the area would fall within the valley wall and upland, or interfluve, environmental zones defined by Funk (1993). Review of the DEM and USGS topographic mapping confirmed that the Archaeological Study Area lacks notable broad valley floor areas characteristic of the valley floor environmental zone, such as those associated with nearby Cohocton River (0.7 mile to the east) and Canisteo River (4.2 miles to the west) and Canaserga Creek (4.9 miles to the northwest). The upland and valley wall environmental zones were further divided into the following 10 landscape classes identified within the Archaeological Study Area site:

- 1. Upland knolls and ridges near streams
- 2. Upland knolls and ridges near wetlands/hydric soils
- 3. Upland knolls and ridges without associated water features
- 4. Upland saddles near streams
- 5. Upland saddles near wetlands/hydric soils
- 6. Upland saddles without associated water features
- 7. Valley Wall near streams
- 8. Valley Wall near wetlands/hydric soils
- 9. Valley Wall without associated water features
- 10. Steep slopes (>12%)

The 10 landscape classes were identified by applying the following methods and definitions to the Archaeological Study Area through the use of ArcGIS software and the associated Spatial Analyst extension:

- Steep Slopes. Slope was calculated from the DEM and areas of greater than 12% slope were extracted for this landscape class.
- Upland, Valley Wall, and Valley Floor. Based on review of the DEM and USGS topographic mapping, areas
 of elevation greater than 1,600 feet were classified within the upland environmental zone, and areas of

- elevation lower than 1,600 feet were classified within valley wall environmental zone. No areas within the Archaeological Study Area were classified within the valley floor environmental zone.
- Knolls and Ridges. For the purposes of this analysis, ridges and knolls were defined as areas of elevation more than 10 feet greater than the local average elevation, where 'local' is defined as a 1,500-foot radius neighborhood around each cell of the DEM.
- Saddles. Areas that were not identified ridges/knolls or steep slopes were considered to be saddles.
- Streams and Wetlands/Hydric Soils. Areas near streams and wetlands/hydric soils were defined by 328-foot (100 meters, per Funk, 1993) buffers applied to ESRI mapped streams; National Wetland Inventory (NWI) and New York State Department of Environmental Conservation (NYSDEC) mapped wetlands; and soil map units with greater than 66 percent hydric soil components. Hydric soils were included in the analysis as a representation of potential historic/paleo wetlands, which are often significant predictors of pre-contact Native American archaeological sites in landscape sensitivity studies (PAF, 2009). The NRCS Web Soil Survey defines five ratings of hydric soils based on percent of hydric components (NRCS, 2015). Although not explicitly defined, these ratings could reasonably be considered to represent: non-hydric (less than 1 percent hydric components), mostly non-hydric (1 to 32 percent hydric components), partially hydric (33 to 65 percent hydric components), mostly hydric (66 to 99 percent hydric components), and hydric (100 percent hydric components). Therefore, a cut off of 66 percent hydric components was selected for this analysis to include areas of mapped soil types most likely to support wetlands, either currently or historically (i.e. prior to significant development/drainage). Areas where a stream and wetland/hydric soil buffer overlapped were classified as near stream.

The final landscape classification was created by combining the files resulting from the list above into one shapefile representing the spatial extent of each of the 10 landscape classes within the Archaeological Study Area. This file was then evaluated with respect to the proposed Facility layout to determine the acreage of soil disturbance anticipated to occur in each of the landscape classes. Note that the proposed meteorological towers, staging areas, and O&M building have not been sited yet. Therefore, although their proposed disturbance is taken into account in the calculations of overall survey extent/APE for Direct Effect, they are not included in the landscape model calculations presented below.

4.4 Archaeological Survey Research Design

The resulting landscape classification for the Facility is presented in Table 7 and Figure 8. Table 6 provides the acreage of APE for Direct Effects associated with each Facility component within each of the identified landscape classes. Figure 8 depicts the extent of the 10 landscape classes within the APE for Direct Effects in relation to the proposed Facility layout.

Table 7. APE for Direct Effects by Facility Component and Landscape Class

	APE for Direct Effects by Project Component (Acres)					Total APE for	
Landscape Classification	Wind Turbine	Access Road ¹	Collection Line ¹	Collection Substation	Met Towers O&M Facility and Staging Areas ²	Direct Effects (Acres)	
Steep Slopes (>12%)	0	<0.1	1.3	0		1.3	
Upland Ridges and Knolls							
No Associated Water	287.7	160.3	117.3	5		570.3	
Near Wetland/Hydric Soil	13.0	10.2	8.5	0		31.7	
Near Stream	0.9	0.2	0.2	0		1.3	
Upland Saddles							
No Associated Water	26.1	30.5	52.4	0		109.0	
Near Wetland/Hydric Soil	15.7	11.5	23.2	0		50.4	
Near Stream	1.9	0.5	4.8	0		7.2	
Valley Wall							
No Associated Water	0	0	5.0	0		5.0	
Near Wetland/Hydric Soil	0	0	0.7	0		0.7	
Near Stream	0	0	5.9	0		5.9	
Landscape Classification TBD					25.5	25.5	
Total	345.3	213.2	219.3	5.0	25.5	808.33	

¹In areas where access roads or collection lines overlap turbine workspaces, the overlapping acreage is included under turbine workspaces (and excluded from access road and buried electrical lines) to avoid duplication. Similarly, in areas where collection lines are within the access road width of disturbance, the overlapping acreage is included under access roads.

As shown in Table 4, approximately 769.9 acres of the APE occurs on uplands and 11.6 acres on valley walls³. A relatively small portion of the Project APE occurs near streams (only 14.4 acres of APE within 328 feet of a mapped stream). Areas of APE near wetlands/hydric soils are more common, but still somewhat rare (82.2 acres) but areas with no associated water features dominate (684.3 acres).

As described in Section 3.1, wind energy projects are typically sited on ridges or other uplands away from the river valleys and waterbodies that served as attractive resources for larger Native American settlements. In most instances, pre-contact sites are located in relatively close proximity to of drainages and/or wetlands, both because of the availability of freshwater and diverse natural resources (e.g., Funk, 1993; PAF, 2009). Therefore, those portions of the APE for Direct Effects generally located proximate to drainages and/or wetlands should be considered as having a relatively higher potential for the presence of prehistoric Native American archaeological resources. In general terms,

²These components have not been sited as of this Phase 1A report. Therefore, they are not attributed to specific survey techniques (i.e., shovel testing or pedestrian surface survey) or landscape classifications (see Section 4.2).

³ Note: previously, the APE for Direct Effects had been calculated as 808.6 acres, however, due to rounding in the landscape model calculations, the APE for Direct Effects is shown here at 808.3 acres. The discrepancy is not considered significant.

³ Note, this does not include the impacts associated with the proposed meteorological towers, staging areas, and O&M building. The impacts associated with these Facility components (which total 25.5 acres) will be incorporated into the landscape model, using the same logic applied to the other Facility components discussed herein, prior to the initiation of Phase 1B fieldwork.

areas that are not located close to freshwater sources (and associated ecological habitats) are less likely to include pre-contact Native American archaeological sites.

Per the landscape classification model described in Section 4.3 and depicted in Figure 8, areas within the Facility Site classified as "No Associated Water" include those areas located more than 100 meters (or 328 feet) from a mapped stream, wetland, or areas with greater than 66% hydric soils. To allow for a cost-effective and efficient archaeological survey for the Project, EDR proposes that within those portions of the APE for Direct Effects that are identified as "No Associated Water", only 50% of the overall level of effort that would be typically required for the acreage of the APE be sampled (shovel tested) as part of the Phase 1B survey. In other words, approximately 684.3 acres of the APE for Direct Effects are in areas with "No Associated Water". Typically, the total level of shovel testing for these areas would be equivalent to 10,949 shovel tests (at 16 shovel tests/acre). However, because these areas have a relatively lower potential for Native American archaeological sites to be present, EDR proposes excavating 5,474 shovel tests (or 50%) in areas with "No Associated Water" (see Table 8).

In addition to the 50% reduction of Phase 1B survey scope in areas with "No Associated Water", EDR proposes to increase the emphasis on pedestrian survey with a corresponding reduction in shovel testing in these areas. Whereas in areas proximate to water features, EDR has assumed that 35% of the APE for Direct Effects will be suitable for pedestrian survey, we currently propose that in areas with "No Associated Water", 75% of the required Phase 1B survey will be undertaken via pedestrian survey of agricultural fields, with the remaining 25% of survey undertaken via shovel testing (see Table 8). This means that a certain amount of pedestrian surface survey will occur in agricultural fields outside the APE for Direct Effects (but within the Facility site – i.e., in areas that could potentially be included in the APE); however, all shovel testing survey will still occur within the APE for Direct Effects. This proposed methodology should increase the potential to identify prehistoric archaeological materials as well as reducing time spent surveying in relatively unproductive "No Associated Water" areas. It is worth noting that cultivated land within these areas that is suitable for pedestrian survey will be surveyed consistent with the methods described in Section 4.1. In addition, any map-documented structures or areas with other indicators of a potential historic-period archaeological site will be investigated without any reduction in effort.

Without the proposed **reduction in sampling in areas with 'No Associated Water'**, the survey would require the excavation of up to 7,320 shovel tests, which is significantly greater than the level of effort for previous archaeological surveys for wind energy projects in New York. Examples of previous Phase 1B archaeological surveys for wind projects include: Allegany Wind Power Project – 1,455 shovel tests (JMA, 2010); Arkwright Summit (formerly New Grange) Wind Farm – 4,010 shovel tests (Tetra Tech, 2008a, 2009a, 2009b); Copenhagen Wind Farm – 3,425 shovel tests (EDR, 2014); Hardscrabble (formerly Top Notch) Wind Farm – 4,097 shovel tests (Panamerican Consultants, Inc.

[PCI], 2006); Howard Wind Farm – 880 shovel tests (JMA, 2006a); Jericho Rise Wind – 3,455 shovel tests (Tetra Tech, 2008b); Jordanville Wind Farm – 1,562 shovel tests (JMA 2006b); Marble River Wind Farm – 4,913 shovel tests (JMA, 2007a, 2007b); and the Roaring Brook Wind Farm – 3,068 shovel tests (JMA, 2009). The total level of effort proposed for the archaeological survey for the Baron Winds Project is expected to generate an adequate testing sample to evaluate the **Facility's** potential effect on archaeological resources, particularly given the relatively low density of prehistoric archaeological sites encountered by previous archaeological surveys in the vicinity (see Table 6).

Table 8. Summary of Archaeological Survey Method by Landscape Class

Landscape Classification	Number of Shovel Tests (Idle Areas)	Surface Survey Acreage (Cultivated Areas)
Steep Slopes (>12%)	n/a	0
Upland Ridges and Knolls		
No Associated Water	1,141 1	213.9
Near Wetland/Hydric Soil	330	11.1
Near Stream	14	0.5
Upland Saddles		
No Associated Water	218 ¹	40.9
Near Wetland/Hydric Soil	524	17.6
Near Stream	75	2.5
Valley Wall		
No Associated Water	10 ¹	1.9
Near Wetland/Hydric Soil	7	0.3
Near Stream	61	2.1
Landscape Classification TBD ²		
	306	6.4
Total	2,686	297.2

The proposed number of shovel tests in areas with "No Associated Water" (i.e., those areas located more than 100 meters or 328 feet from a mapped stream, wetland, or areas with greater than 66% hydric soils) was reduced by 50% to reflect that Native American archaeological sites are not typically located in these areas. Additionally, 75% of the required survey in these areas will be undertaken via pedestrian surface survey and 25% will be undertaken via shovel testing.

Table 8 provides the research design for the Phase 1B Archaeological Survey. The research design reflects the distribution of various landscape classes according to existing land cover/land use (e.g., agricultural fields, wooded areas) and associated archaeological survey methods (pedestrian surface survey and shovel testing), as appropriate. In addition, the research design assumes that 50% reduction in shovel testing for those portions of the APE for Direct Effects located in areas with "No Associated Water" as well as the shift to 75% pedestrian surface survey and 25% shovel testing for these areas.

The locations of areas selected for intensive archaeological sampling within the APE for Direct Effects will be made on a judgmental basis in the field under the direction of a Registered Professional Archaeologist. Selection of areas for shovel testing, in accordance with the research design presented in Table 3, will prioritize areas of high sensitivity for historic or prehistoric archaeological sites within or adjacent to proposed Facility components. In general, high

² As previously noted, these include the proposed meteorological towers, staging areas, and O&M building.

prehistoric archaeological sensitivity will be assigned to areas with little to no slope, moderate- to well-drained soils, and close proximity to water sources. High historic archaeological sensitivity will be assigned to areas of the APE in close proximity to historical MDS locations. Additionally, shovel testing at or near MDS locations will emphasize archaeological site boundary definition for the purposes of site avoidance. This may involve testing adjacent to identified archaeological features such as foundations; or testing within the APE for Direct Effects in the vicinity of MDS locations with or without identified archaeological features.

4.5 Phase 1B Archaeological Survey Report and Delivery of Electronic Data

Results of the Phase 1B archaeological survey will be summarized in an illustrated report prepared in accordance with the *New York State Historic Preservation Office (SHPO) Phase 1 Archaeological Report Format Requirements* issued in April 2005 (NYSOPRHP, 2005). Descriptive information for any archaeological sites identified during the Phase 1B survey will be uploaded to NYSOPRHP's online CRIS database at the same time as the survey report. In accordance with the *SHPO Wind Guidelines* (NYSOPRHP, 2006), EDR will also provide accurate location information for any sites identified during the Phase 1B survey. EDR anticipates these data will be provided when uploading site descriptions into the CRIS database.

5.0 SUMMARY AND CONCLUSIONS

5.1 Potential Effect on Archaeological Resources

Relative to the potential for archaeological sites to be located in the Facility site, the results of the Phase 1A archaeological resources survey for the proposed Baron Winds Project can be summarized as follows:

- There is one previously recorded historic archaeological site and no previously recorded prehistoric Native American archaeological sites located within the Archaeological Study Area for the wind generating Facility Site. There is one previously reported potential prehistoric Native American burial site located within 1 mile of the Archaeological Study Area; however, it is likely that this represents a historic period Euroamerican burial. Although none occur within the Archaeological Study Area. Native American archaeological sites that have been identified in the area typically consist of lithic and ceramic scatters, and villages which are generally located within the larger alluvial valleys. In general terms, areas that are not located close to freshwater sources (and associated ecological habitats) are less likely to include pre-contact Native American archaeological sites. Therefore, those portions of the Facility site generally located proximate to drainages and/or wetlands should be considered as having a relatively higher potential for the presence of prehistoric Native American archaeological resources.
- As previously, noted, one previously recorded historic archaeological site (a pre-1918 farmstead) occurs within the Archaeological Study Area. Historic maps (see Figures 5-7) identify the locations of farmsteads and other potential historic-period archaeological sites within the Facility site; archaeological resources associated with these sites could include foundations, structural remains, artifact scatters, and/or other features. The sensitivity for historic period archaeological remains is considered to be high within close proximity to these MDS and low for the rest of the Facility site.

Proposed construction of the Facility will include ground disturbing activities that have the potential to impact archaeological resources. The APE for Direct Effects includes all areas within the limits of disturbance for proposed construction activities. These areas include proposed turbine pad and assembly areas, access roads, buried and overhead collection lines, overhead transmission lines, laydown and staging areas, operations and maintenance facilities, and substations. Any archaeological sites located within the Facility Site, or within the broader Archaeological Study Area, but that are not within the limits of disturbance for proposed Facility components will not be affected by the Facility.

5.2 Summary of Archaeological Survey Work Plan

On behalf of Baron Winds LLC. EDR has prepared a Phase 1A Archaeological Resources Survey and Phase 1B Archaeological Survey Work Plan for the proposed Baron Winds Project, located in the Towns of Avoca, Cohocton, Dansville, Fremont, Howard, and Wayland, Steuben County, New York. Per the *SHPO Wind Guidelines*, a **project's** APE for Direct Effects is defined as those areas where soil disturbance is proposed to occur during construction (NYSOPRHP, 2006). Based on the current Facility design, the **Facility's** APE for Direct Effects is 808.6 acres in size. Please note that the Facility layout will be reviewed prior to conducting the Phase 1B survey. The Project APE and survey effort will be adjusted in accordance with Facility layout modifications consistent with the assumptions and methodology for determining the APE as presented herein.

Based on the current Facility design, it is anticipated that the Phase 1B archaeological survey for the Facility will include:

- The excavation of approximately 2,841 shovel tests and the pedestrian surface survey of approximately 287.3 acres APE for Direct Effects located within agricultural fields.
- Preparation of a Phase 1B archaeological survey report, to be submitted to NYSOPRHP via the CRIS website.
 The report will be prepared in accordance with NYSOPRHP's Phase 1 Archaeological Report Format Requirements (NYSOPRHP, 2005).
- Submission of site information for any identified archaeological sites via the CRIS website.

EDR has provided this work plan to NYSOPRHP in advance of conducting the Phase 1B archaeological survey to confirm the landscape classification model, proposed sampling strategy, and anticipated field methodology and to ensure that the proposed scope of the survey is consistent with NYSOPRHP's expectations. Please provide a formal response indicating NYSOPRHP's concurrence with and/or comments on the work plan described herein.

6.0 REFERENCES

Beers, D.G. 1873. Atlas of Steuben County, New York. D.G. Beers & Co., Philadelphia, PA.

Burr, David. 1829. *Map of the County of Steuben*. In *An Atlas of the State of New York*. Published by the Surveyor General of New York State. Available at http://www.davidrumsey.com/.

Clayton, W. W. 1879. History of Steuben County, New York. Lewis, Peck & Company, Philadelphia, PA.

Engelbrecht, William E. 1970. *Archaeological Salvage Work on New York State Highways: 1963-1969.* State University of New York at Buffalo, NY.

Environmental Systems Research Institute and Natural Resources Conservation Service (ESRI and NRCS). 2016a. SSURGO Downloader: Chemung Subbasin Soils. Available online at: http://www.arcgis.com/apps/ OnePane/basicviewer/index.html?appid=a23eb436f6ec4ad6982000dbaddea5ea.

Environmental Systems Research Institute and Natural Resources Conservation Service (ESRI and NRCS). 2016b. SSURGO Downloader: Tioga Subbasin Soils. Available online at: http://landscapeteam.maps.arcgis.com/apps/SimpleViewer/index.html?appid=4dbfecc52f1442eeb368c435251591ec

Environmental Systems Research Institute and Natural Resources Conservation Service (ESRI and NRCS). 2016c. SSURGO Downloader: Upper Genesee Subbasin Soils. Available online at: http://landscapeteam.maps.arcgis.com/apps/SimpleViewer/index.html?appid=4dbfecc52f1442eeb368c435251591ec

EDR. 2016a. Phase 1A Historic Architectural Resources Survey & Work Plan: Baron Winds Project. Prepared for Everpower Wind Holdings by EDR, Syracuse, New York.

EDR. 2016b. Phase 1B Archaeological Survey Report: Cassadaga Wind Project, Chautauqua County, NY. Prepared for Everpower Wind Holdings by EDR, Syracuse, NY.

Folts, James D. 1996. Cohocton. *Steuben County: The First 200 Years, A Pictorial History*, edited by Richard Sherer, p. 79-90. The Donning Company of Publishers, Virginia Beach, VA.

Folts, Jim. 1999. RE: Indian Site in the Town of Cohocton, Steuben County, New York. Correspondence submitted to the New York State Archaeologist's Office by the Cohocton Town Historian, Cohocton, NY.

Folts, James D. 2005. Steuben County. In *The Encyclopedia of New York State*, edited by P. Eisenstadt, p. 1478-1481. Syracuse University Press, Syracuse, NY

Fox, Grace Marie. 1996. Avoca. *Steuben County: The First 200 Years, A Pictorial History*, edited by. Richard Sherer, p. 11-20. The Donning Company of Publishers, Virginia Beach, VA.

Funk, Robert E. 1993. Archaeological Investigations in the Upper Susquehanna Valley, New York State. Volume I. Persimmon Press, Buffalo, NY.

John Milner Associates, Inc. (JMA). 2006a. *Howard Wind Farm: Phase 1B Archaeological Survey, Town of Howard, Steuben County, New York.* John Milner Associates, Inc., Croton-on-Hudson, NY, 10520.

JMA. 2006b. Jordanville Wind Farm: Phase 1B Archaeological Survey, Towns of Warren and Stark, Herkimer County, New York. John Milner Associates, Inc., Croton-on-Hudson, NY, 10520.

JMA. 2007a. Marble River Wind Farm: Phase 1B Archaeological Survey, Towns of Clinton and Ellenburg, Clinton County, New York. John Milner Associates, Inc., Croton-on-Hudson, NY, 10520.

JMA. 2007b. Marble River Wind Farm: Addendum Phase 1B Archaeological Survey and Phase 1B-2 Archaeological Investigations Clinton Mills Historic Site (NYSOPRHP 01907.000088), Towns of Clinton and Ellenburg, Clinton County, New York. John Milner Associates, Inc., Croton-on-Hudson, NY, 10520.

JMA. 2009. Roaring Brook Wind Farm: Phase 1B Archaeological Survey, Town of Martinsburg, Lewis County, New York. John Milner Associates, Inc., Croton-on-Hudson, NY, 10520.

JMA. 2010. Allegany Wind Power Project: Phase 1B Archaeological Survey, Town of Allegany, Cattaraugus County, New York. John Milner Associates, Inc., Croton-on-Hudson, NY, 10520.

Lay, Amos. 1817. Map of the State of New York with part of the States of Pennsylvania, New Jersey, &c. Amos Lay, New York, NY. Available at http://www.davidrumsey.com/.

McCallum, Olga. 1996. Howard. Steuben County: The First 200 Years, A Pictorial History, edited by Richard Sherer, p. 179-188. The Donning Company of Publishers, Virginia Beach, VA.

McMaster, Guy Humphrey. 1853. *History of the Settlement of Steuben County, New York*. R.S. Underhill & Company, Bath, NY.

Natural Resources Conservation Service (NRCS). 2016. Web Soil Survey. Available online at: http://websoilsurvey.sc.eqov.usda.qov/App/HomePage.htm.

New York Archaeological Council (NYAC). 1994. Standards for Cultural Resources Investigations and the Curation of Archaeological Collections in New York State. New York State Office of Parks, Recreation, and Historic Preservation, Waterford. NY.

New York State Office of Parks, Recreation, and Historic Preservation (NYSOPRHP). 2005. New York State Historic Preservation Office (SHPO) Phase 1 Archaeological Report Format Requirements. New York State Office of Parks, Recreation, and Historic Preservation, Waterford, NY.

NYSOPRHP. 2006. New York State Historic Preservation Office Guidelines for Wind Farm Development Cultural Resources Survey Work. New York State Office of Parks, Recreation, and Historic Preservation, Waterford, NY.

Panamerican Consultants, Inc. (PCI). 2006. Phase 1B Cultural Resources Investigation for the Proposed Top Notch Wind Power Project, Towns of Fairfield and Norway, Herkimer County, NY. Panamerican Consultants, Inc., Buffalo, NY.

Perry, David W. 2010. *Phase I Archaeological Survey: Babcock Road Cell Tower, Town of Fremont, Steuben County, New York.* Prepared for PES, LLC by David W. Perry, Quarryville, PA.

Public Archaeology Facility, State University of New York at Binghamton (PAF). 2006a. *Archaeological Reconnaissance Survey PIN 6084.32.101/BIN 1016400 NY 21 Over Neils Creek Tributary, Town of Fremont, Steuben County, New York*. Prepared for the New York State Museum, State Education Department by the Public Archaeology Facility, State University of New York at Binghamton, Binghamton, NY.

PAF. 2006b. Phase 1B Archaeological/Architectural Reconnaissance: Cohocton Wind Power Project, Towns of Cohocton, Steuben County, New York. Prepared for UPC Wind Management, LLC by PAF, Binghamton, NY.

PAF. 2006c. Phase 1B Archaeological/Architectural Reconnaissance: Windfarm Prattsburg Project, Towns of Prattsburg and Italy, Steuben County, New York. Prepared for Windfarm Prattsburg, LLC by PAF, Binghamton, NY.

PAF. 2009. Cultural Resource Management Report, Cornell University Gas Transmission Line Project 07PR06440 Cascadilla Creek Prehistoric Archaeological District Alternative Mitigation, Town of Ithaca, Tompkins County, New York. Binghamton University, State University of New York, Binghamton, New York.

Scott, Marion E. 1996. Wayland. *Steuben County: The First 200 Years, A Pictorial History*, edited by Richard Sherer, p. 277-286. The Donning Company of Publishers, Virginia Beach, VA.

Soil Conservation Service (SCS). 1978. Soil Survey of Steuben County, New York. Produced in cooperation with the Cornell University Agricultural Experiment Station by the United States Department of Agriculture, Soil Conservation Service, Washington, D.C.

Spencer, Joanne. Fremont. Steuben County: The First 200 Years, A Pictorial History, edited by Richard Sherer, p. 125-134. The Donning Company of Publishers, Virginia Beach, VA.

Steuben County Planning Department, Steuben County Industrial Development Agency, and Cornell Cooperative Extension of Steuben County. 2015. Steuben County Agricultural and Farmland Protection Plan. Prepared with funding and support from the NYS Department of Agriculture and Markets. Adopted June 22, 2015.

Tetra Tech, In. 2008a. Phase I Cultural Resources Investigation Report: New Grange Wind Farm Project: Town of Arkwright, Chautauqua County, New York. Tetra Tech, Buffalo, New York.

Tetra Tech, Inc. 2008b. *Phase 1B Archaeological Investigation: Jericho Rise Wind Farm, Towns of Bellmont and Chateaugay, Franklin County, NY*. Tetra Tech, Morris Plains, NJ.

Tetra Tech, Inc. 2009a. Supplemental Phase I Archaeological Investigation Report: Arkwright Summit Wind Farm Project: Town of Arkwright, Chautauqua County, New York. Tetra Tech, Buffalo, New York.

Tetra Tech, Inc. 2009b. Addendum Phase 1 Archaeological Investigation Report: Arkwright Summit Wind Farm Project, Town of Arkwright, Chautauqua County, New York. Tetra Tech, Buffalo, New York.

Thrall, W. B. 1942. Pioneer History and Atlas of Steuben County, New York. Southern Tier News, Inc., Addison, NY.

Turner, Orasmus. 1850. *Pioneer History of the Holland Purchase of Western New York*. Jewett, Thomas, & Company, Buffalo, NY.

United States Geological Survey (USGS). 1903. *Naples, New York* Topographic Quadrangle. 15 Minute Series. United States Department of the Interior, Geological Survey, Reston, VA.

USGS. 1904. Wayland, New York Topographic Quadrangle. 15 Minute Series. United States Department of the Interior, Geological Survey, Reston, VA.

USGS. 1910. Bath, New York Topographic Quadrangle. 15 Minute Series. United States Department of the Interior, Geological Survey, Reston, VA.

USGS. 1918. Hornell, New York Topographic Quadrangle. 15 Minute Series. United States Department of the Interior, Geological Survey, Reston, VA.

USGS. 1942. Danville, New York Topographic Quadrangle. 7.5 Minute Series. United States Department of the Interior, Geological Survey, Reston, VA.

USGS. 1942. Naples, New York Topographic Quadrangle. 7.5 Minute Series. United States Department of the Interior, Geological Survey, Reston, VA.

USGS. 1943. Wayland, New York Topographic Quadrangle. 7.5 Minute Series. United States Department of the Interior, Geological Survey, Reston, VA.

USGS. 1953. Avoca, New York Topographic Quadrangle. 7.5 Minute Series. United States Department of the Interior, Geological Survey, Reston, VA.

USGS. 1965. Arkport, New York Topographic Quadrangle. 7.5 Minute Series. United States Department of the Interior, Geological Survey, Reston, VA.

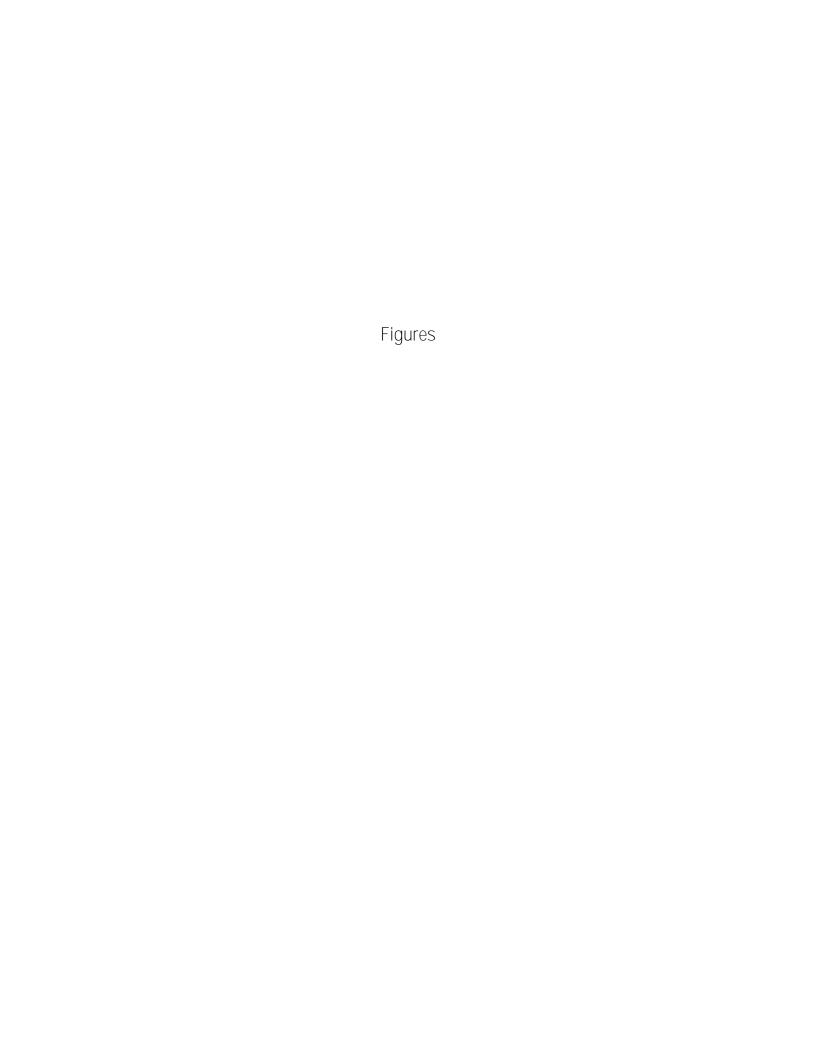
USGS. 1978. Haskinville, New York Topographic Quadrangle. 7.5 Minute Series. United States Department of the Interior, Geological Survey, Reston, VA.

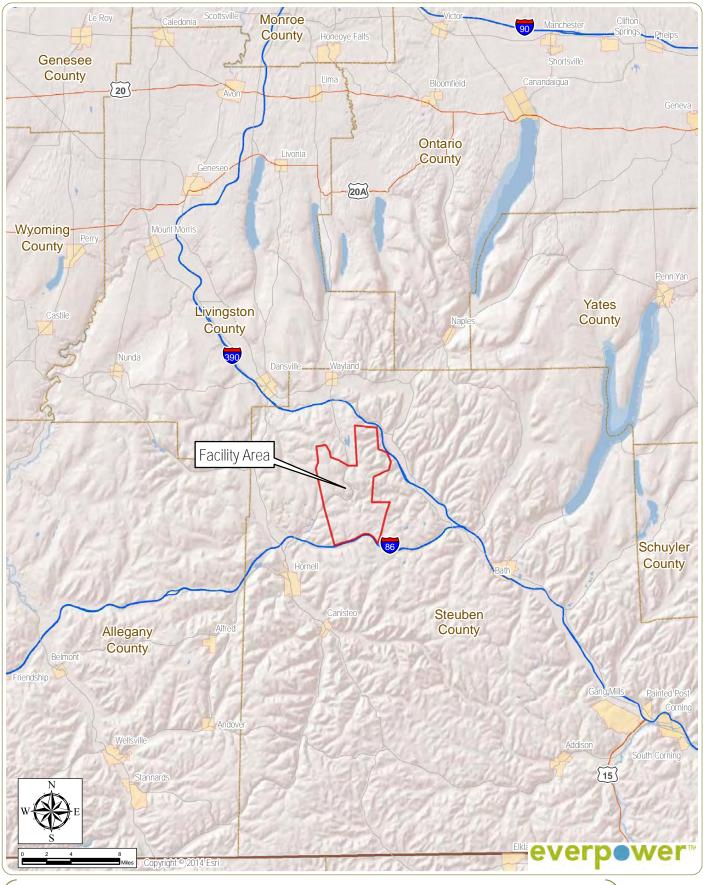
USGS. 2015. National Elevation Dataset. Available at: http://ned.usgs.gov/.

Wright, Jerry and Virginia L. Wright. 2005a. *Arkport*. In *The Encyclopedia of New York State*, edited by P. Eisenstadt, p. 117. Syracuse University Press, Syracuse, NY.

Wright, Jerry and Virginia L. Wright. 2005b. *Avoca*. In *The Encyclopedia of New York State*, edited by P. Eisenstadt, p. 140. Syracuse University Press, Syracuse, NY

Wright, Jerry and Virginia L. Wright. 2005c. *Cohocton*. In *The Encyclopedia of New York State*, edited by P. Eisenstadt, p. 335. Syracuse University Press, Syracuse, NY





Towns of Avoca, Cohocton, Dansville, Fremont, Howard and Wayland - Steuben County, New York

Figure 1: Regional Facility Location

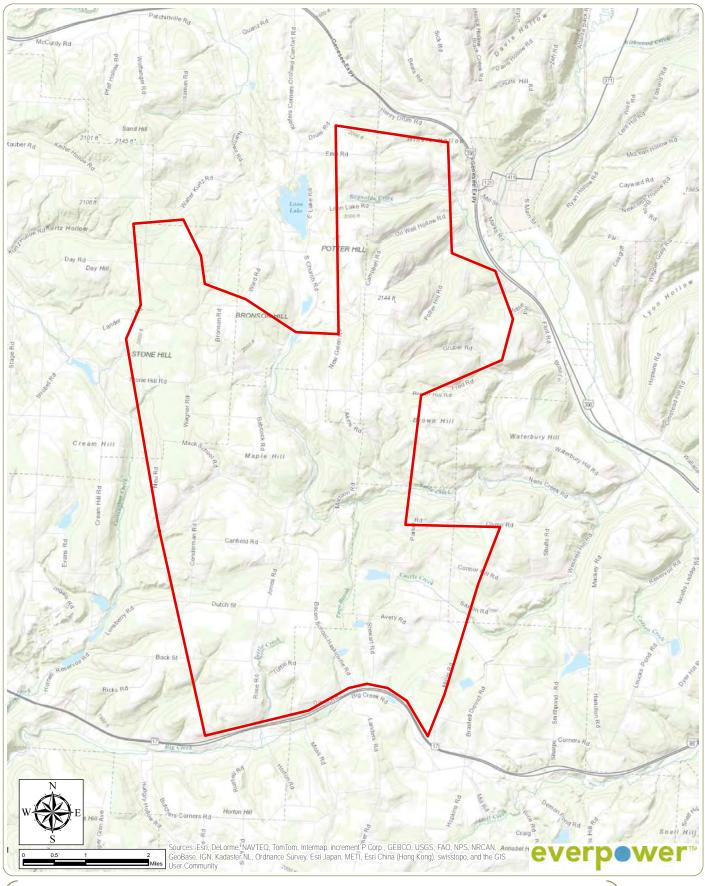
June 2016

Notes: 1. Basemap: ESRI ArcGIS Online "World Shaded Relief" Map Service and ESRI StreetMap North America, 2008.

This is a color graphic. Reproduction in grayscale may misrepresent the data.







Baron Winds Project
Towns of Avoca, Cohocton, Dansville, Fremont, Howard and Wayland -Steuben County, New York

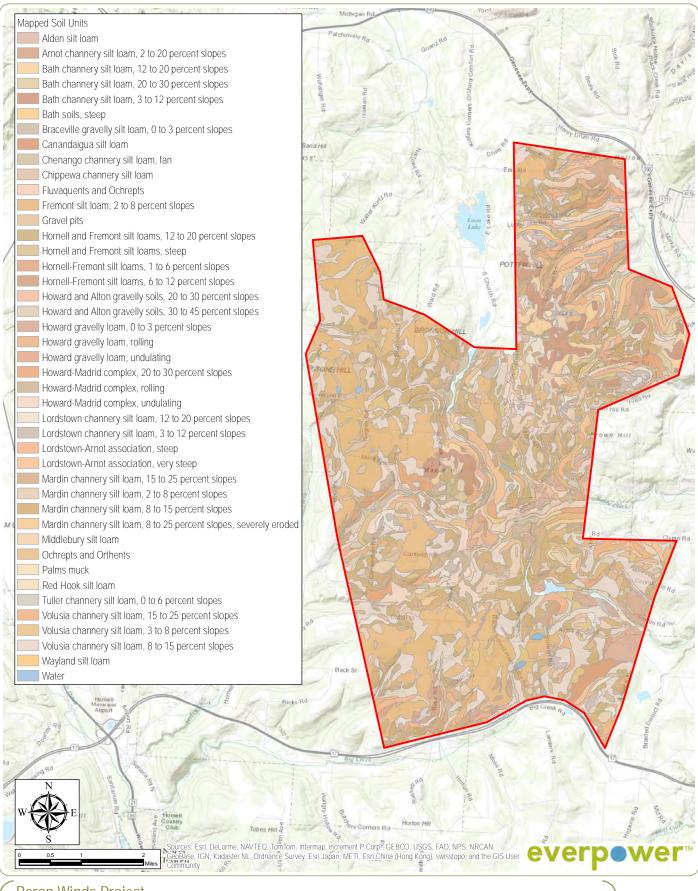
Figure 2: Facility Topography

June 2016

Notes: 1. Basemap: ESRI ArcGIS Online "World Topographic" Map Service.
2. This is a color graphic. Reproduction in grayscale may misrepresent the data.







Towns of Avoca, Cohocton, Dansville, Fremont, Howard and Wayland - Steuben County, New York

Figure 3: Facility Area Soils

June 2016

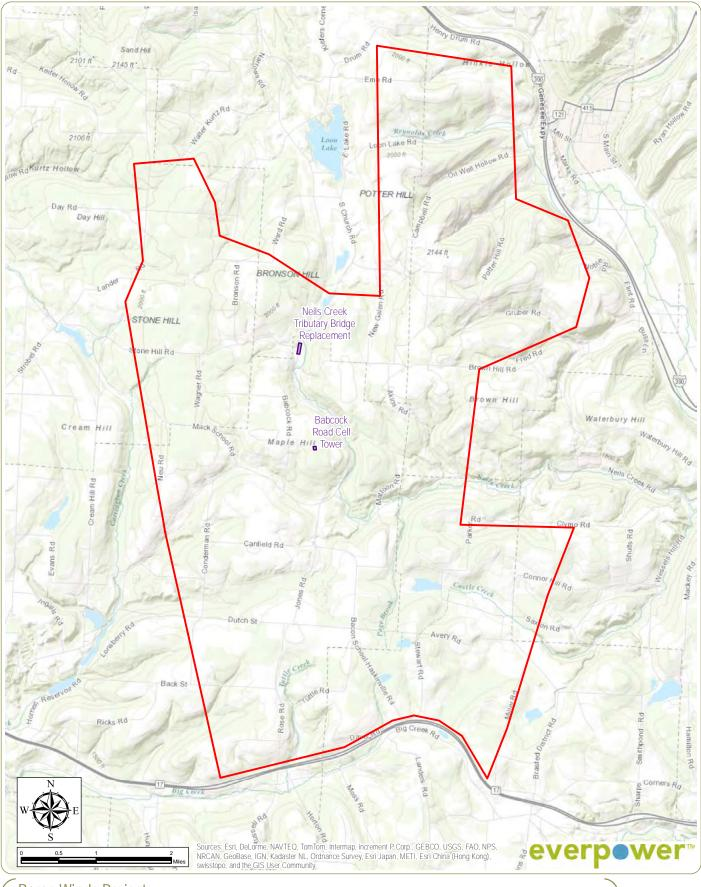
Notes: 1. Basemap: ESRI ArcGIS Online "World Topographic" Map Service.

2. This is a color graphic. Reproduction in grayscale may misrepresent the data.

3. Soils data from Esri SSURGO online soil downloader.







Towns of Avoca, Cohocton, Dansville, Fremont, Howard and Wayland - Steuben County, New York

Figure 4: Previous Archaeological Surveys

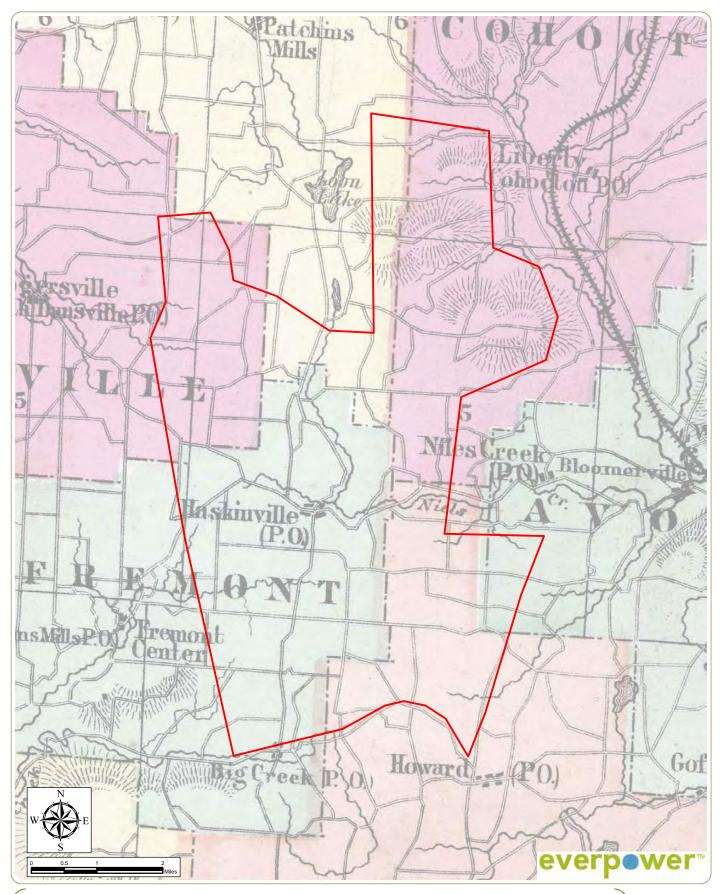
June 2016

Notes: 1. Basemap: ESRI ArcGIS Online "World Topographic" Map Service.

2. This is a color graphic. Reproduction in grayscale may misrepresent the data.







Towns of Avoca, Cohocton, Dansville, Fremont, Howard and Wayland -Steuben County, New York

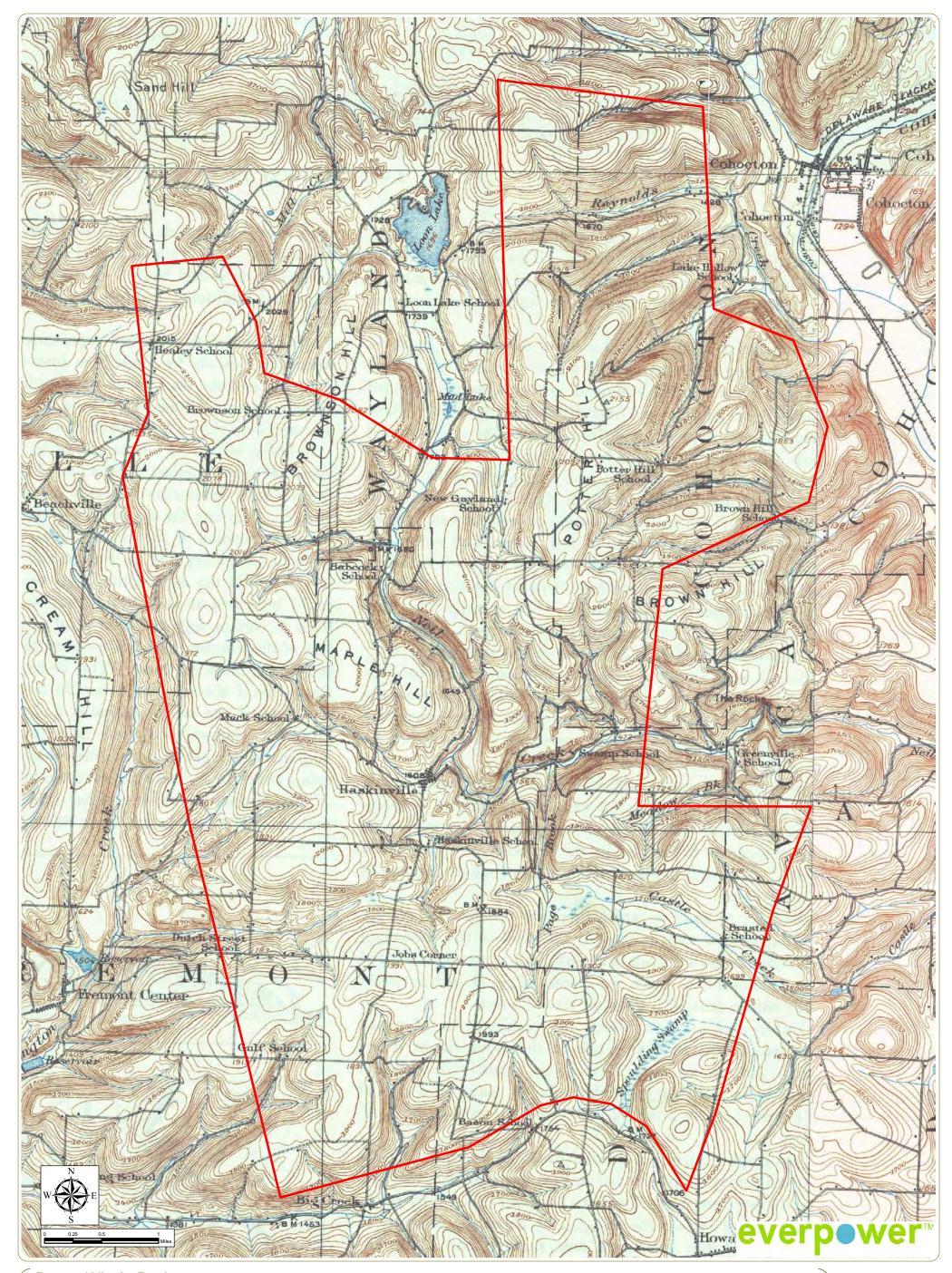
Figure 5: 1873 Beers Map of Steuben County

June 2016

Notes: 1. Basemap: 1873 Beers Map of Steuben County.
2. This is a color graphic. Reproduction in grayscale may misrepresent the data.

Archaeological Study Area





Towns of Avoca, Cohocton, Dansville, Fremont, Howard and Wayland -Steuben County, New York

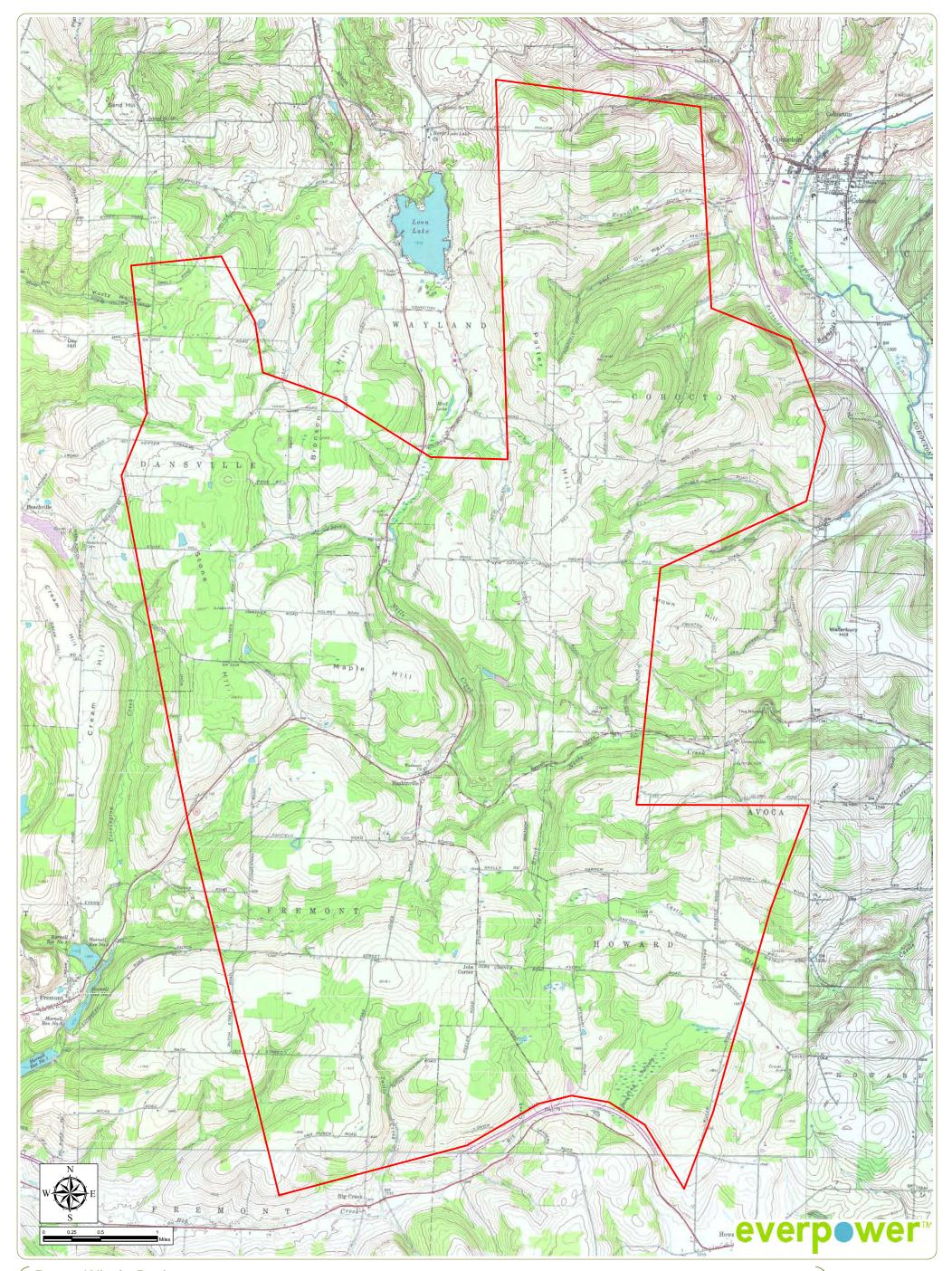
Figure 6: 1903 Naples, NY, 1904 Wayland, NY, 1910 Bath, NY, and 1918 Hornell, NY USGS 1:62000 topographic quadrangle maps

Archaeological Study Area

June 2016

Notes: 1. Basemap: Figure 6: 1903 *Naples, NY*, 1904 *Wayland, NY*, 1910 *Bath, NY*, and 1918 *Hornell, NY* USGS 1:62000 topographic quadrangle maps. 2. This is a color graphic. Reproduction in grayscale may misrepresent the data.





Baron Winds Project
Towns of Avoca, Cohocton, Dansville, Fremont, Howard and Wayland -Steuben County, New York

Archaeological Study Area

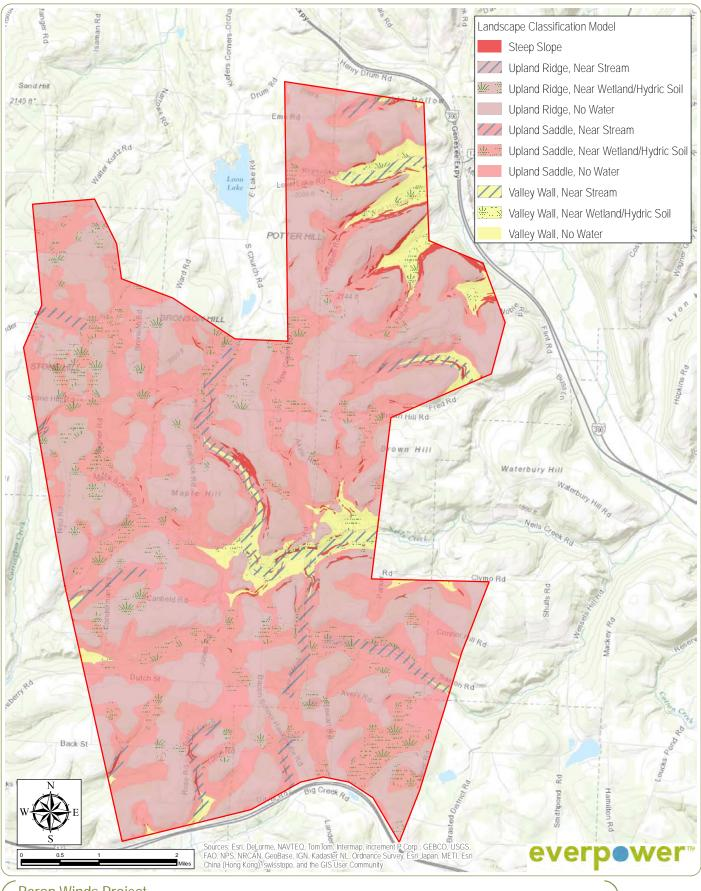
Figure 7: 1942 *Dansville, NY*, 1942 *Naples, NY*, 1943 *Wayland, NY*, 1953 *Avoca, NY*, 1953 *Towlesville, NY*, 1954 *Canisteo, NY*, 1965 *Arkport, NY*, 1978 *Haskinville, NY*, and 1978 *Hornell, NY* USGS 1:24000 topographic quadrangle maps

June 2016

Notes: 1. Basemap: 1942 Dansville, NY, 1942 Naples, NY, 1943 Wayland, NY, 1953 Avoca, NY, 1953 Towlesville, NY, 1954 Canisteo, NY, 1965 Arkport, NY, 1978 Haskinville, NY, and 1978 Hornell, NY USGS 1:24000 topographic quadrangle maps, photorevised editions published 1971-1978.

2. This is a color graphic. Reproduction in grayscale may misrepresent the data.





Towns of Avoca, Cohocton, Dansville, Fremont, Howard and Wayland - Steuben County, New York

Figure 8: Archaeological Survey Landscape Model

June 2016

Notes: 1. Basemap: ESRI ArcGIS Online "World Topographic" Map Service.

2. This is a color graphic. Reproduction in grayscale may misrepresent the data.

Archaeological Study Area



Appendix A:

Photographs



Photo 1

Example of a woods road through successional vegetation and second growth forest within the Archaeological Study Area.



Photo 2

Example of mature second growth forest within the Archaeological Study Area.

Baron Winds Project
Towns of Avoca, Cohocton, Dansville, Fremont, Howard, and Wayland, Steuben County, New York
Appendix A: Photographs
June 2016





Photo 3

Example of a woods road through successional vegetation and second growth forest within the Archaeological Study Area.



Photo 4

Example of planted agricultural field within Archaeological Study Area.

Baron Winds Project
Towns of Avoca, Cohocton, Dansville, Fremont, Howard, and Wayland, Steuben County, New York

Appendix A: Photographs





Photo 5

Example of hay field within Archaeological Study Area.



Photo 6

Example of planted corn field within Archaeological Study Area.

Baron Winds Project
Towns of Avoca, Cohocton, Dansville, Fremont, Howard, and Wayland, Steuben County, New York

Appendix A: Photographs





Photo 7

Example of successional old-field vegetation within the Archaeological Study Area.



Photo 8

Example of hay field within Archaeological Study Area.



Baron Winds Project
Towns of Avoca, Cohocton, Dansville, Fremont, Howard, and Wayland, Steuben County, New York

Appendix A: Photographs





Photo 9

Example of fallow corn field within Archaeological Study Area.



Photo 10

Example of corn field (left) and hay field (right) within Archaeological Study Area.

Baron Winds Project
Towns of Avoca, Cohocton, Dansville, Fremont, Howard, and Wayland, Steuben County, New York

Appendix A: Photographs



Appendix C
Photographs



Photo 1 Survey Area A2, view to the northeast.



Photo 2 Survey Area B1, view to the east.

Baron Winds Facility
Towns of Cohocton, Dansville, Fremont, and Wayland, Steuben County, New York Phase 1B Archaeological Survey Appendix C: Site Photographs Sheet 1 of 45





Photo 3 Survey Area B3, view to the southeast.



Photo 4 Survey Area C3, view to the west-southwest.

Baron Winds Facility
Towns of Cohocton, Dansville, Fremont, and Wayland, Steuben County, New York Phase 1B Archaeological Survey Appendix C: Site Photographs Sheet 2 of 45





Photo 5 Survey Area C3, view to the northwest.



Photo 6 An example of successional vegetation at Survey Area C3.

Baron Winds Facility
Towns of Cohocton, Dansville, Fremont, and Wayland, Steuben County, New York Phase 1B Archaeological Survey Appendix C: Site Photographs Sheet 3 of 45





Photo 7 Survey Area C4, view to the east.



Photo 8 Survey Area C5, view to the south.

Baron Winds Facility
Towns of Cohocton, Dansville, Fremont, and Wayland, Steuben County, New York Phase 1B Archaeological Survey Appendix C: Site Photographs Sheet 4 of 45





Photo 9 Survey Area C6 and MDS 20 Site, view to the north.



Photo 10 Survey Area C6 and MDS 20 Site, view to the northwest.

Baron Winds Facility
Towns of Cohocton, Dansville, Fremont, and Wayland, Steuben County, New York Phase 1B Archaeological Survey Appendix C: Site Photographs Sheet 5 of 45





Photo 11 Survey Area E1, view to the north-northwest.



Photo 12 Survey Area E2, view to the northwest.

Baron Winds Facility
Towns of Cohocton, Dansville, Fremont, and Wayland, Steuben County, New York Phase 1B Archaeological Survey Appendix C: Site Photographs Sheet 6 of 45





Photo 13 Survey Area E3, view to the east.



Photo 14 Survey Area E4 (foreground) and E7 (background), view to west.

Baron Winds Facility
Towns of Cohocton, Dansville, Fremont, and Wayland, Steuben County, New York Phase 1B Archaeological Survey Appendix C: Site Photographs Sheet 7 of 45





Photo 15 Survey Area E5, view to the west.



Photo 16 Survey Area E6, view to the east.

Baron Winds Facility
Towns of Cohocton, Dansville, Fremont, and Wayland, Steuben County, New York Phase 1B Archaeological Survey Appendix C: Site Photographs Sheet 8 of 45





Photo 17 Survey Areas F1, F2, F3, and F4, view to the west.



Photo 18 Survey Area G1, view to the east.

Baron Winds Facility
Towns of Cohocton, Dansville, Fremont, and Wayland, Steuben County, New York Phase 1B Archaeological Survey Appendix C: Site Photographs Sheet 9 of 45





Photo 19 Survey Area G2, view to the east.



Photo 20 Stratigraphy in Shovel Test G2.19, view to the northeast.

Baron Winds Facility
Towns of Cohocton, Dansville, Fremont, and Wayland, Steuben County, New York Phase 1B Archaeological Survey Appendix C: Site Photographs Sheet 10 of 45





Photo 21 Survey Area G3, view to the south.



Photo 22 Stratigraphy in Shovel Test G3.03, view to the northeast.

Baron Winds Facility
Towns of Cohocton, Dansville, Fremont, and Wayland, Steuben County, New York Phase 1B Archaeological Survey Appendix C: Site Photographs Sheet 11 of 45





Photo 23 Survey Area G4, view to the west.



Photo 24 Survey Area G5, view to the southwest.

Baron Winds Facility
Towns of Cohocton, Dansville, Fremont, and Wayland, Steuben County, New York Phase 1B Archaeological Survey Appendix C: Site Photographs Sheet 12 of 45





Photo 25 Survey Area G6, view to the north.



Photo 26 Survey Area G7, view to the north.

Baron Winds Facility
Towns of Cohocton, Dansville, Fremont, and Wayland, Steuben County, New York Phase 1B Archaeological Survey Appendix C: Site Photographs Sheet 13 of 45





Photo 27 Survey Area G8, view to the south.



Photo 28 Survey Area G9, view to the north.

Baron Winds Facility
Towns of Cohocton, Dansville, Fremont, and Wayland, Steuben County, New York Phase 1B Archaeological Survey Appendix C: Site Photographs Sheet 14 of 45





Photo 29 Survey Area H1, view to the west.



Photo 30 Overview of Survey Area H2 and H2.56 Isolate, looking northeast.

Baron Winds Facility
Towns of Cohocton, Dansville, Fremont, and Wayland, Steuben County, New York Phase 1B Archaeological Survey Appendix C: Site Photographs Sheet 15 of 45





Photo 31 Survey Area H3, view to the east.



Photo 32 Stratigraphy of Shovel Test H3.05R1, view to the southwest.

Baron Winds Facility
Towns of Cohocton, Dansville, Fremont, and Wayland, Steuben County, New York Phase 1B Archaeological Survey Appendix C: Site Photographs Sheet 16 of 45





Photo 33 Survey Area H4, view to the southeast.



Photo 34 Survey Area H5, view to the southwest.

Baron Winds Facility
Towns of Cohocton, Dansville, Fremont, and Wayland, Steuben County, New York Phase 1B Archaeological Survey Appendix C: Site Photographs Sheet 17 of 45





Photo 35 Stratigraphy in Shovel Test H5.10, view to the west.



Photo 36 Survey Area H6 and R & V Evaporator Site overview, looking west.

Baron Winds Facility
Towns of Cohocton, Dansville, Fremont, and Wayland, Steuben County, New York Phase 1B Archaeological Survey Appendix C: Site Photographs Sheet 18 of 45





Photo 37 Survey Area H7/Canfield Road Site, view to the north-northeast.



Photo 38 Survey Area I1, view to the west.

Baron Winds Facility
Towns of Cohocton, Dansville, Fremont, and Wayland, Steuben County, New York Phase 1B Archaeological Survey Appendix C: Site Photographs Sheet 19 of 45





Photo 39 Survey Area I2, view to the south.



Photo 40 Survey Area I3, view to the west.

Baron Winds Facility
Towns of Cohocton, Dansville, Fremont, and Wayland, Steuben County, New York Phase 1B Archaeological Survey Appendix C: Site Photographs Sheet 20 of 45





Photo 41 Survey Area 14, view to the south-southwest.



Photo 42 Survey Area J3, view to the north-northwest

Baron Winds Facility
Towns of Cohocton, Dansville, Fremont, and Wayland, Steuben County, New York Phase 1B Archaeological Survey Appendix C: Site Photographs Sheet 21 of 45





Photo 43 Survey Area J4, view to the north.



Photo 44 Survey Area K2 and Van Keuren Site 2, view to the south.

Baron Winds Facility
Towns of Cohocton, Dansville, Fremont, and Wayland, Steuben County, New York Phase 1B Archaeological Survey Appendix C: Site Photographs Sheet 22 of 45





Photo 45 Survey Area K3 and Van Keuren Site 1, view to the west.



Photo 46 Survey Area K4, view to the south.

Baron Winds Facility
Towns of Cohocton, Dansville, Fremont, and Wayland, Steuben County, New York Phase 1B Archaeological Survey Appendix C: Site Photographs Sheet 23 of 45





Photo 47 Burns Site 1 overview, looking west with the site in the clump of trees in the middle ground.



Photo 48 Burns Site 1 Foundation corner, view to the west.

Baron Winds Facility
Towns of Cohocton, Dansville, Fremont, and Wayland, Steuben County, New York Phase 1B Archaeological Survey Appendix C: Site Photographs Sheet 24 of 45





Photo 49 Burns Site 1 foundation corner and possible well, view to the west.



Photo 50 Burns Site 1 Foundation wall, view to the southwest.

Baron Winds Facility
Towns of Cohocton, Dansville, Fremont, and Wayland, Steuben County, New York Phase 1B Archaeological Survey Appendix C: Site Photographs Sheet 25 of 45





Photo 51 Burns Site 1 second foundation, view to the southwest.



Photo 52 Rock pile and sheet metal at Burns Site 1, view to the east.

Baron Winds Facility
Towns of Cohocton, Dansville, Fremont, and Wayland, Steuben County, New York Phase 1B Archaeological Survey Appendix C: Site Photographs Sheet 26 of 45





Photo 53 C5.09 Precontact Isolate, view to the east.



Photo 54 Lamoka projectile point collected from C5.09 Precontact Isolate.

Baron Winds Facility
Towns of Cohocton, Dansville, Fremont, and Wayland, Steuben County, New York Phase 1B Archaeological Survey Appendix C: Site Photographs Sheet 27 of 45





Photo 55 Canfield Road Site Ontario stove grate, view to the north.



Photo 56 Canfield Road Site crosscut saw and foundation, view to the north.

Baron Winds Facility
Towns of Cohocton, Dansville, Fremont, and Wayland, Steuben County, New York Phase 1B Archaeological Survey Appendix C: Site Photographs Sheet 28 of 45





Photo 57 Canfield Road Site leg-hold trap, view to the west.



Photo 58 Conderman Road Precontact Site, view to the east.

Baron Winds Facility
Towns of Cohocton, Dansville, Fremont, and Wayland, Steuben County, New York Phase 1B Archaeological Survey Appendix C: Site Photographs Sheet 29 of 45






Photo 59

Artifacts collected from the Conderman Road Pre-contact Site.



Photo 60

D1 Pre-contact Isolate, view to the north.

Baron Winds Facility
Towns of Cohocton, Dansville, Fremont, and Wayland, Steuben County, New York Phase 1B Archaeological Survey Appendix C: Site Photographs Sheet 30 of 45





Photo 61 Isolated flake collected from D1 Pre-contact Isolate.



Photo 62 Dutch Street Foundation, view to the east-northeast.

Baron Winds Facility
Towns of Cohocton, Dansville, Fremont, and Wayland, Steuben County, New York Phase 1B Archaeological Survey Appendix C: Site Photographs Sheet 31 of 45





Photo 63 Dutch Street Foundation structural remains, view to the northeast.



Photo 64 F1 Historic Site overview, looking west.

Baron Winds Facility
Towns of Cohocton, Dansville, Fremont, and Wayland, Steuben County, New York Phase 1B Archaeological Survey Appendix C: Site Photographs Sheet 32 of 45





Photo 65

Representative artifacts from Shovel Tests F1.56 and F1.60 at the F1 Historic Site.



Photo 66

Bifacial core collected from H2.56 Isolate.

Baron Winds Facility

Towns of Cohocton, Dansville, Fremont, and Wayland, Steuben County, New York
Phase 1B Archaeological Survey Appendix C: Site Photographs
Sheet 33 of 45





Photo 67 H3 Historic Site, view to the east.



Photo 68 Artifacts collected from the H3 Historic Site.

Baron Winds Facility
Towns of Cohocton, Dansville, Fremont, and Wayland, Steuben County, New York Phase 1B Archaeological Survey Appendix C: Site Photographs Sheet 34 of 45





Photo 69 H3 Pre-contact Site overview, looking south.



Photo 70 Artifacts collected from the H3 Pre-contact Site.

Baron Winds Facility
Towns of Cohocton, Dansville, Fremont, and Wayland, Steuben County, New York Phase 1B Archaeological Survey Appendix C: Site Photographs Sheet 35 of 45





Photo 71

Artifacts collected from the I4 Pre-contact Site.



Photo 72

Mack School Pre-contact Site, view to the north.

Baron Winds Facility

Towns of Cohocton, Dansville, Fremont, and Wayland, Steuben County, New York
Phase 1B Archaeological Survey Appendix C: Site Photographs
Sheet 36 of 45





Photo 73 Artifacts collected from the Mack School Precontact Site.



Photo 74 MDS 6 Site, view to the east.

Baron Winds Facility
Towns of Cohocton, Dansville, Fremont, and Wayland, Steuben County, New York Phase 1B Archaeological Survey Appendix C: Site Photographs Sheet 37 of 45





Photo 75 MDS 6 Site details of historic debris, view to the east.



Photo 76 MDS 7 Site, view to the east.

Baron Winds Facility
Towns of Cohocton, Dansville, Fremont, and Wayland, Steuben County, New York Phase 1B Archaeological Survey Appendix C: Site Photographs Sheet 38 of 45





Photo 77 MDS 8 Site, view to the east.



Photo 78 Artifacts collected from the MDS 20 Historic Site.

Baron Winds Facility
Towns of Cohocton, Dansville, Fremont, and Wayland, Steuben County, New York Phase 1B Archaeological Survey Appendix C: Site Photographs Sheet 39 of 45





Photo 79 MDS 27 Site, view to the west.



Photo 80 MDS Pusharound Site, view to the north.

Baron Winds Facility
Towns of Cohocton, Dansville, Fremont, and Wayland, Steuben County, New York Phase 1B Archaeological Survey Appendix C: Site Photographs Sheet 40 of 45





Photo 81 R & V Evaporator detail of Evaporator door, view to the south.



Photo 82 R & V Evaporator Site detail of Evaporator side, view to the east.

Baron Winds Facility
Towns of Cohocton, Dansville, Fremont, and Wayland, Steuben County, New York Phase 1B Archaeological Survey Appendix C: Site Photographs Sheet 41 of 45





Photo 83 R & V Evaporator Site detail of milk can, view to the east.



Photo 84 Isolated flake collected from the Van Keuren Pre-

Baron Winds Facility
Towns of Cohocton, Dansville, Fremont, and Wayland, Steuben County, New York Phase 1B Archaeological Survey Appendix C: Site Photographs Sheet 42 of 45





Photo 85 Artifacts collected from the Van Keuren Pre-



Photo 86 Apple trees at the Walters Road Site, view to the west.

Baron Winds Facility
Towns of Cohocton, Dansville, Fremont, and Wayland, Steuben County, New York Phase 1B Archaeological Survey Appendix C: Site Photographs Sheet 43 of 45





Photo 87 Driveway/road at the Walters Road Site, view to the north.



Photo 88 Stonework along the road at the Walters Road Site, view to the west

Baron Winds Facility
Towns of Cohocton, Dansville, Fremont, and Wayland, Steuben County, New York Phase 1B Archaeological Survey Appendix C: Site Photographs Sheet 44 of 45





Photo 89

Foundation stones and artifacts at the Walters Road Site, view to the northwest.



Photo 90

Structural remains at the Walters Road Site, view to the north.

Baron Winds Facility
Towns of Cohocton, Dansville, Fremont, and Wayland, Steuben County, New York Phase 1B Archaeological Survey Appendix C: Site Photographs Sheet 45 of 45



Appendix D Shovel Test Stratigraphic Profiles

	Soil Color	Soil Texture	
	10yr 4/4	SiLo	Comments/Artifacts NCM
16-32	10yr 4/2	SiCl	NCM
	10yr 4/4	SiCl	NCM
	10yr 6/4	SiCILo	NCM
	10yr 4/4	SiLo	NCM
	10yr 6/6	SiCILo	NCM
	10yr 4/4	SiLo	NCM
26-36	10yr 6/6	SiCILo	NCM
A1.05 0-30	10yr 4/4	SiLo	NCM
30-40	10yr 5/4	SiCILo	NCM
	10yr 4/4	SiLo	NCM
26-36	10yr 5/4	SiLo	NCM
A1.07 0-18	10yr 4/4	SiLo	NCM
	10yr 5/4	SiCl	NCM
	10yr 4/4	CILo	Rocks; NCM
	10yr 4/4	SiLo	NCM
	10yr 5/4	SiCILo	NCM
A1.10 0-31	10yr 4/4	SiLo	NCM NCM
	10yr 6/2	SiCILo	NCM NCM
	10yr 4/4	SiLo	NCM NCM
	10yr 5/4	SiCILo	NCM NOM
	10yr 4/4	SiLo	NCM
	10yr 5/4	CILo	NCM NCM
A1.13 0-27	10yr 4/4	CILo	NCM NCM
	10yr 5/4	CILo	NCM NCM
	10yr 4/4	CILO	NCM NCM
	10yr 5/4	SiCl SiLo	NCM NCM
	10yr 4/4	SiCILo	NCM NCM
	10yr 4/2 10yr 4/4	SiLo	NCM NCM
	10yr 4/4 10yr 6/2-6/6	SiCILo	NCM
	10yr 4/4	SiLo	NCM
	10yr 5/4	SiCILo	NCM
	10yr 4/4	SiLo	NCM
	10yr 5/4	CILo	NCM
	10yr 4/4		Rocks; NCM
	10yr 4/4	CILo	NCM
	10yr 5/4	SiCILo	NCM
	10yr 4/4	SiLo	NCM
	10yr 4/2-6/4	SiCILo	NCM
	10yr 4/4	SiLo	NCM
	10yr 6/2-6/6	SiCILo	NCM
	10yr 4/4	SiLo	NCM
	10yr 5/4	CILo	NCM
	10yr 4/4	CILo	NCM
	10yr 5/4	SiCl	NCM
	10yr 4/4	CILo	NCM
	10yr 5/4	SiCl	NCM
	10yr 4/4	CILo	NCM
	10yr 6/2-6/6	SiCl	NCM
A1.27 0-30	10yr 4/4	SiLo	NCM
30-40	10yr 4/2-6/4	SiCILo	NCM
	10yr 4/4	SiLo	NCM
	10yr 6/2	SiCILo	NCM
	10yr 4/4	SiLo	NCM
22-32	10yr 5/4	SiLo	NCM
	10yr 4/4	SiLo	NCM

	22-32	10yr 5/4	SiLo	NCM
A2.03	0-33	10yr 4/4	SiLo	NCM
	33-43	10yr 5/5	SiLo	NCM
A2.04	0-31	10ýr 4/4	SiLo	Rocks; NCM
A2.05	0-30	10ýr 4/4	SiLo	NCM
	30-40	10yr 4/3	SiLo	NCM
A2.06	0-4	10yr 2/2	Lo	NCM
712100	4-20	10yr 4/4	SiLo	NCM
A2.07	0-26	10yr 4/4	SiLo	NCM
7 (2.07	26-36	10yr 5/4	SaSi	NCM
A2.08	0-27	10yr 4/4	SiLo	Rocks; NCM
A2.09	0-25	10yr 4/4	SiLo	NCM
M2.07	25-35	10yr 5/4	SiCILo	NCM
A2.10	0-25	10yr 4/4	SiLo	Rocks; NCM
A2.10 A2.11	0-25	10yr 4/4	SiLo	NCM
AZ.11	25-35	10yr 4/4 10yr 5/4	CILo	NCM
A O 1 O	0-17			NCM
A2.12		10yr 4/4	SiLo	
A 2 12	17-27	10yr 5/4	Si	NCM NCM
A2.13	0-29	10yr 4/4	SiLo	NCM NCM
A O 1 A	29-39	10yr 5/5	SiLo	NCM
A2.14	0-26	10yr 4/4	SiLo	NCM
10.15	26-36	10yr 5/4	SiCILo	NCM
A2.15	0-20	10yr 4/4	SiLo	NCM
	20-30	10yr 4/6	SiCILo	NCM
A2.16	0-26	10yr 4/4	SiLo	Rocks; NCM
A2.17	0-29	10yr 4/4	SiLo	NCM
	29-39	10yr 5/4	SiCILo	NCM
A2.18	0-28	10yr 4/4	SiLo	NCM
	28-38	10yr 6/3	SiCILo	NCM
A2.19	0-28	10yr 4/4	SiLo	NCM
	28-38	10yr 5/4	SiCILo	NCM
A2.20	0-28	10yr 4/4	SiLo	NCM
	28-38	10yr 5/6	SiCl	NCM
A2.21	0-24	10yr 4/4	SiLo	Rocks; NCM
A2.22	0-23	10yr 4/4	SiLo	NCM
	23-33	10yr 5/4	SaSi	NCM
A2.23	0-30	10ýr 4/4	SiLo	NCM
	30-40	10yr 5/5	SiCILo	NCM
A2.24	0-26	10yr 4/4	SiLo	NCM
	26-36	10yr 5/4	SiCILo	NCM
A2.25	0-31	10yr 4/4	SiLo	NCM
-	31-42	10yr 5/6	SiCILo	NCM
A2.26	0-14	10yr 4/4	SiLo	Rocks; NCM
A2.27	0-25	10yr 4/4	SiLo	NCM
	25-35	10yr 5/6	SaSi	NCM
A2.28	0-27	10yr 4/4	SiLo	NCM
, 12.20	27-37	10yr 5/6	SiCILo	NCM
A2.29	0-25	10yr 4/4	SiLo	NCM
1 14.4 /	25-35	10yr 5/6	SiCILo	NCM
A2.30	0-32	10yr 4/4	SiLo	NCM
112.00	32-42	10yr 5/6	SICILO	NCM
A2.31	0-29	10yr 4/4	SiLo	NCM
MZ.J I	29-39	10yr 4/4 10yr 5/6	SiLo	NCM
A2.32	0-26	10yr 3/6	SiLo	NCM
MZ.JZ	26-36	10yr 4/4 10yr 5/4	SaSi	NCM
A 2 2 2				
A2.33	0-29	10yr 4/4	SiLo	NCM NCM
A 2 2 4	29-39	10yr 5/6	SiCILo	NCM NCM
A2.34	0-23	10yr 4/4	SiLo	NCM

	23-33	10yr 5/6	SiCILo	NCM
A2.35	0-30	10yr 3/6	SiLo	NCM
A2.33	30-40	10yr 4/4 10yr 5/6	SiCILo	NCM
A2.36	0-30		SiLo	NCM
A2.30	30-40	10yr 4/4 10yr 5/6	SiLo	NCM
A2.37	0-20		SiLo	NCM
A2.37	20-30	10yr 4/4	SaSi	NCM
A 2 20		10yr 5/6		
A2.38	0-21	10yr 4/4	SiLo	NCM NCM
	21-27 27-37	10yr 5/6	SiLo SiCILo	NCM NCM
A 2 20		10yr 5/4	SiLo	NCM
A2.39	0-20 20-33	10yr 4/4	SiCILo	NCM
A 2 40	0-33	10yr 5/6		NCM
A2.40		10yr 4/4	SiLo SiCl	NCM
A 2 . 41	33-43	10yr 4/2		
A2.41	0-24 0-37	10yr 4/4	SaSiLo	Rocks; NCM
A2.42		10yr 4/4	SiLo	Rocks; NCM
A2.43	0-24	10yr 4/4	SiLo	NCM NCM
A O 44	24-34	10yr 5/5	SiCILo	NCM NCM
A2.44	0-20	10yr 4/4	SiLo	NCM NCM
A 2 4 F	20-30	10yr 5/6	SiCILo	NCM NCM
A2.45	0-30	10yr 4/4	SiLo	NCM NCM
A O 47	30-40	10yr 4/2	SiCl	NCM Paglia NCM
A2.46	0-34	10yr 4/4	SaSiLo	Rocks; NCM
A2.47	0-23	10yr 4/4	SiLo	NCM NCM
A 2 40	23-33	10yr 5/6	SaSi	NCM NCM
A2.48	0-27	10yr 4/4	SiLo	NCM
A 2 40	27-37	10yr 5/6	SiCILo	NCM NGM
A2.49	0-21	10yr 4/4	SiLo	NCM
A 2 F 0	21-31	10yr 5/6	SiCILo	NCM NCM
A2.50	0-28	10yr 4/4	SiLo	NCM NCM
A O F 1	38-38	10yr 6/4	SiCI	NCM NCM
A2.51	0-27	10yr 4/4	SiLo	NCM NCM
A 2 F 2	27-37	10yr 5/6	Si SiLo	NCM NCM
A2.52	0-29 29-39	10yr 4/4		NCM NCM
A 2 F 2		10yr 5/6	SaSi SiLo	
A2.53	0-29 29-39	10yr 4/4	SiCILo	NCM NCM
A2.54	0-25	10yr 5/4 10yr 4/4	SiLo	NCM NCM
A2.54	25-35	10yr 4/4 10yr 5/4	SiCILo	NCM
A O E E		10yr 5/4 10yr 4/4		NCM
A2.55	0-30 30-40	10yr 4/4 10yr 6/4	SiLo SiCILo	NCM
A 2 5 6				NCM
A2.56	0-27 27-37	10yr 4/4	SiLo CISi	NCM
A2.57	0-34	10yr 5/4 10yr 4/4	SiLo	Rocks; NCM
A2.57 A2.58	0-34	10yr 4/4 10yr 4/4	SiLo	NCM
MZ.00	27-37	10yr 4/4 10yr 5/5	SiCILo	NCM
A2.59	0-27	10yr 5/5 10yr 4/4	SiLo	NCM
MZ.07	27-37	10yr 4/4 10yr 5/6	SiCILo	NCM
A2.60	0-30	10yr 3/6	SiLo	NCM
12.00	30-36	10yr 4/4 10yr 6/4	SiCl	Rocks; NCM
B1.01	0-25	10yr 6/4 10yr 4/4	SiLo	NCM
וט.וט	25-35	10yr 4/4 10yr 6/3	SiCl	NCM
B1.02	0-35	10yr 6/3 10yr 4/4	SiLo	NCM
D1.UZ	35-45	10yr 4/4 10yr 6/2	SiCILo	NCM
B1.03	0-27		SiLo	NCM
D1.U3		10yr 4/4	SiCILo	NCM
D1 04	27-37	10yr 5/4		
B1.04	0-29	10yr 4/4	SiLo	NCM NCM
	29-39	10yr 5/4	Si	NCM

B1.06 0-31 10YR 4/4 SiLo NCM B1.07 0-24 10YR 4/4 SiLo NCM B1.08 0-35 10yr 4/4 SiLo NCM B1.09 0-33 10YR 4/4 SiLo Rocks; NCM B1.10 0-29 10YR 4/4 SiLo NCM B1.11 0-23 10YR 4/4 SiLo NCM B1.12 0-25 10YR 4/4 SiLo NCM	D4 05	10.00	140 444	0.11	D. I. MOM
10.78 6/2 SIGLO NCM	B1.05	0-20	10yr 4/4	SiLo	Rocks; NCM
BI 07	B1.06				
24-37 10yr 544 SICILO NCM					
B1.08	B1.07			SiLo	
St. 45					
B109	B1.08				
Bit 10			10yr 5/4		
29-39 10yr 6/2 SIGI 0 NCM					
B1.11	B1.10		10YR 4/4		
23-33 10yr 5/4 SICLO NCM					
B1.12	B1.11	0-23	10YR 4/4	SiLo	NCM
25.29		23-33	10yr 5/4	SiCILo	NCM
B113	B1.12		10YR 4/4	SiLo	NCM
B113		25-29	10yr 6/2	SiCILo	Rocks; NCM
30-40 10yr 6/8 SiCli 0 NCM	B1.13	0-30		SiLo	NCM
B1.14		30-40		SiCILo	NCM
81.15	B1.14	0-43		SiLo	
B1.15					
B1.16	B1.15				
B1.16					
B1.17	B1.16				
B1.17					
B1.18	R1 17				
B1.18	D1.17				
B1.19	R1 18				
B1.19	D1.10				
20-30 10yr 5/4 SiCILO NCM	R1 10				
B1.20	D1.17			SICILO	
B1.21	R1 20				
B1.21	D1.20				
B1.22	R1 21				
B1.22	D1.21				
B1.23	R1 22				
B1.23	D1.22				
24-34	D1 22				
B1.24 0-29 10yr 4/4 SiLo NCM 29-39 10yr 5/4 Si NCM B1.25 0-30 10yr 4/4 SiLo NCM B1.26 0-26 10yr 4/4 SiLo NCM B1.26 0-26 10yr 6/2 SiCILo NCM B1.27 0-23 10yr 4/4 SiLo NCM B1.27 0-23 10yr 4/4 SiLo NCM B1.28 0-27 10yr 5/4 SiCILo NCM B1.29 0-30 10yr 4/2 SiLo NCM B1.29 0-30 10yr 4/4 SiLo NCM B1.30 0-19 10yr 5/4 SiCILo NCM B1.31 0-25 10yr 4/4 SiLo NCM B1.31 0-25 10yr 4/4 SiLo NCM B1.32 0-20 10yr 4/2 SiCILo NCM B1.33 0-33 10yr 4/2 SiLo NCM B1.34 0-14 <td< td=""><td>D1.23</td><td></td><td></td><td></td><td></td></td<>	D1.23				
29-39	D1 2/				
B1.25 0-30 10yr 4/4 SiLo NCM B1.26 0-26 10yr 4/4 SiLo NCM B1.27 0-23 10yr 4/4 SiLo NCM B1.27 0-23 10yr 4/4 SiLo NCM B1.28 0-27 10yr 4/2 SiLo NCM B1.28 0-27 10yr 4/2 SiLo NCM B1.29 0-30 10yr 4/4 SiLo NCM B1.29 0-30 10yr 4/4 SiLo NCM B1.30 0-19 10yr 5/4 SiCILo NCM B1.31 0-25 10yr 4/4 SiLo NCM B1.31 0-25 10yr 4/4 SiLo NCM B1.32 0-20 10yr 4/2 SiLo NCM B1.33 0-33 10yr 6/3 SiCILo NCM B1.34 0-14 10yr 4/4 SiLo NCM	D1.24				
30-40 10yr 5/4 Si NCM B1.26 0-26 10yr 4/4 SiLo NCM 26-36 10yr 6/2 SiCILO NCM B1.27 0-23 10yr 4/4 SiLO NCM 23-33 10yr 5/4 SiCILO NCM B1.28 0-27 10yr 4/2 SiLO NCM 27-37 10yr 6/8 SiCILO NCM B1.29 0-30 10yr 4/4 SiLO NCM B1.30 0-19 10yr 4/4 SiLO NCM B1.31 0-25 10yr 6/2 SiCILO NCM B1.32 0-20 10yr 4/2 SiLO NCM B1.33 0-33 10yr 4/4 SiLO NCM B1.34 0-14 10yr 5/4 SiCILO NCM B1.34 0-14 10yr 5/4 SiCILO NCM SiCILO NCM SiCILO NCM NCM NCM NCM NCM NCM NCM NCM NCM NCM NCM NCM NCM NCM NCM NCM NCM NCM NCM NCM NCM NCM NCM NCM NCM NCM NCM NCM	D1 25				
B1.26 0-26 10yr 4/4 SiLo NCM B1.27 0-23 10yr 4/4 SiLo NCM B1.27 0-23 10yr 4/4 SiLo NCM B1.28 0-27 10yr 4/2 SiLo NCM B1.29 0-30 10yr 4/4 SiLo NCM B1.29 0-30 10yr 4/4 SiLo NCM B1.30 0-19 10yr 5/4 SiClLo NCM B1.31 0-29 10yr 6/2 SiClLo NCM B1.31 0-25 10yr 4/4 SiLo NCM B1.32 0-20 10yr 4/2 SiLo NCM B1.33 0-33 10yr 6/3 SiClLo NCM B1.33 0-33 10yr 4/4 SiLo NCM B1.34 0-14 10yr 4/4 SiLo NCM	D1.20				
26-36	D1 74				
B1.27 0-23 10yr 4/4 SiLo NCM B1.28 0-27 10yr 4/2 SiLo NCM B1.29 0-30 10yr 4/4 SiLo NCM B1.29 0-30 10yr 4/4 SiLo NCM B1.30 0-19 10yr 4/4 SiLo NCM B1.31 0-29 10yr 6/2 SiCILo NCM B1.31 0-25 10yr 4/4 SiLo NCM B1.32 0-20 10yr 4/2 SiLo NCM B1.33 0-30 10yr 6/3 SiCILo NCM B1.33 0-33 10yr 6/3 SiCILo NCM B1.34 0-14 10yr 4/4 SiLo NCM	D1.20				
23-33 10yr 5/4 SiCILO NCM	D1 07				
B1.28 0-27 10yr 4/2 SiLo NCM B1.29 0-30 10yr 4/4 SiLo NCM B1.29 0-30 10yr 4/4 SiLo NCM B1.30 0-19 10yr 4/4 SiLo NCM B1.31 0-29 10yr 6/2 SiCILo NCM B1.31 0-25 10yr 4/4 SiLo NCM B1.32 0-20 10yr 4/2 SiLo NCM B1.33 0-30 10yr 6/3 SiCILo NCM B1.33 0-33 10yr 4/4 SiLo NCM B1.34 0-14 10yr 4/4 SiLo NCM	D1.21				
27-37 10yr 6/8 SiCILO NCM	D1 20				
B1.29 0-30 10yr 4/4 SiLo NCM B1.30 10yr 5/4 SiCILo NCM B1.30 0-19 10yr 4/4 SiLo NCM B1.31 19-29 10yr 6/2 SiCILo NCM B1.31 0-25 10yr 4/4 SiLo NCM B1.32 0-20 10yr 5/4 SiCILo NCM B1.32 0-20 10yr 4/2 SiLo NCM B1.33 0-33 10yr 6/3 SiCILo NCM B1.33 0-33 10yr 4/4 SiLo NCM B1.34 0-14 10yr 4/4 SiLo NCM	Ď1.∠ŏ				
30-40 10yr 5/4 SiCILO NCM	D1 00				
B1.30 0-19 10yr 4/4 SiLo NCM 19-29 10yr 6/2 SiCILo NCM B1.31 0-25 10yr 4/4 SiLo NCM 25-35 10yr 5/4 SiCILo NCM B1.32 0-20 10yr 4/2 SiLo NCM 20-30 10yr 6/3 SiCILo NCM B1.33 0-33 10yr 4/4 SiLo NCM B1.34 0-14 10yr 4/4 SiLo NCM	B1.7A				
19-29 10yr 6/2 SiCILO NCM	D1 20				
B1.31 0-25 10yr 4/4 SiLo NCM 25-35 10yr 5/4 SiCILo NCM B1.32 0-20 10yr 4/2 SiLo NCM 20-30 10yr 6/3 SiCILo NCM B1.33 0-33 10yr 4/4 SiLo NCM B1.34 0-14 10yr 4/4 SiLo NCM B1.34 0-14 10yr 4/4 SiLo NCM	R1.30				
25-35 10yr 5/4 SiCILO NCM	D1 01				
B1.32 0-20 10yr 4/2 SiLo NCM 20-30 10yr 6/3 SiCILo NCM B1.33 0-33 10yr 4/4 SiLo NCM 33-43 10yr 5/4 Si NCM B1.34 0-14 10yr 4/4 SiLo NCM	R1.31				
20-30 10yr 6/3 SiCILo NCM B1.33 0-33 10yr 4/4 SiLo NCM 33-43 10yr 5/4 Si NCM B1.34 0-14 10yr 4/4 SiLo NCM	D4 00				
B1.33 0-33 10yr 4/4 SiLo NCM 33-43 10yr 5/4 Si NCM B1.34 0-14 10yr 4/4 SiLo NCM	B1.32				
33-43 10yr 5/4 Si NCM B1.34 0-14 10yr 4/4 SiLo NCM	D4 00				
B1.34 0-14 10yr 4/4 SiLo NCM	B1.33				
	D1.01				
[14-24	B1.34				
		14-24	10yr 6/2	SiClLo	INCM

B1.35	0-23	10yr 4/4	SiLo	NCM
	23-33	10yr 5/4	SiCILo	NCM
B1.36	0-19	10yr 4/2	SiLo	NCM
	19-28	10yr 6/3	SiCILo	NCM
B1.37	0-30	10yr 4/4	SiLo	NCM
B1.38	0-22	10yr 4/4	SiLo	NCM
21100	22-32	10yr 6/2	SiCILo	NCM
B1.39	0-27	10yr 4/4	SiLo	NCM
D1.07	27-37	10yr 5/4	SiCILo	NCM
B1.40	0-21	10yr 4/2	SiLo	NCM
D1.40	21-31	10yr 6/3	SiCILo	NCM
B1.41	0-33	10yr 6/3	SiLo	Rocks; NCM
B1.42	0-33	10yr 4/4	SiLo	NCM
D1.42			SiCILo	
D1 42	18-28	10yr 6/2		NCM NCM
B1.43	0-26	10yr 4/4	SiLo	NCM
D4 44	26-36	10yr 5/4	SiCILo	NCM
B1.44	0-20	10yr 4/2	SiLo	NCM
	20-30	2.5y 5/3	SiCILo	NCM
B1.45	0-30	10yr 4/4	SiLo	Rocks; NCM
B1.46	0-17	10yr 4/4	SiLo	NCM
	17-27	10yr 6/2	SiCILo	NCM
B1.47	0-30	10yr 4/4	SiLo	NCM
	30-40	10yr 5/4	SiCILo	NCM
B1.48	0-20	10yr 4/2	SiLo	Rocks; NCM
B1.49	0-18	10ýr 4/4	SiLo	NCM
	18-30	10yr 4/2	SiLo	NCM
B1.50	0-19	10yr 4/4	SiLo	NCM
	19-29	10yr 6/2	SiCILo	NCM
B1.51	0-25	10yr 4/4	SiLo	NCM
3.101	25-35	10yr 5/4	SiCILo	NCM
B1.52	0-32	10yr 4/2	SiLo	NCM
D1.02	32-42	10yr 6/2	SiCILo	NCM
B1.53	0-34	10yr 4/4	SiLo	NCM
D1.00	34-44	10yr 4/2	SiLo	NCM
B1.54	0-19	10yr 4/4	SiLo	NCM
D1.34	19-29	10yr 6/2	SiCILo	NCM
B1.55	0-23	10yr 6/2	SiLo	NCM
D1.00	23-33	10yr 4/4	SiCILo	NCM
B1.56	0-26	10yr 3/4 10yr 4/2	SiLo	NCM
B1.30			SiCILo	
D1 F7	26-36	2.5y 5/3		NCM NCM
B1.57	0-35	10yr 4/4	SiLo	NCM NCM
B1.58	0-26	10yr 4/4	SiLo	NCM NCM
D1 F0	26-36	10yr 6/2	SiCILo	NCM
B1.59	0-24	10yr 4/4	SiLo	NCM
D1 / C	24-34	10yr 5/4	SiCILo	NCM
B1.60	0-35	10yr 4/2	SiLo	NCM
	35-45	2.5y 5/3	SiCILo	NCM
B1.61	0-30	10yr 4/4	SiLo	NCM
	30-40	10yr 6/2	SiLo	NCM
B1.62	0-24	10yr 4/4	SiLo	NCM
	24-34	10yr 6/2	SiCILo	NCM
B1.63	0-23	10yr 4/4	SiLo	NCM
	23-33	10yr 5/4	SiCILo	NCM
B1.64	0-30	10yr 4/2	SiLo	NCM
	30-40	10ýr 6/8	SiCILo	NCM
B1.65	0-26	10yr 4/4	SiLo	NCM
	26-36	10yr 5/4	SiLo	NCM
B1.66	0-27	10yr 4/4	SiLo	NCM
l-				•

	27-37	10yr 6/2	SiCILo	NCM
B1.67	0-25	10yr 6/2 10yr 4/4	SiLo	NCM
D1.07	25-35	10yr 4/4 10yr 5/4	SiCILo	NCM
B1.68	0-29	10yr 3/4 10yr 4/4	SiLo	NCM
B1.08	29-39	10yr 4/4 10yr 6/2	SiCILo	NCM
B1.69	0-19	10yr 6/2 10yr 4/4	SiLo	Rocks; NCM
B1.70	0-19	10yr 4/4	SiLo	NCM
B1.70	29-39		SiCILo	NCM
B1.71	0-25	10yr 6/2 10yr 4/4	SiLo	NCM
D1./1	25-35	10yr 4/4 10yr 5/4	SiCILo	NCM
B1.72	0-34		SiLo	NCM
B1.72	34-44	10yr 4/4 10yr 6/2	SiCILo	NCM
B1.73	0-30	10yr 6/2 10yr 4/4	SiLo	NCM
D1.73	30-41	10yr 4/4 10yr 6/8	SiCILo	NCM
B1.74	0-34	10yr 6/6	SiLo	NCM
D1.74	34-44	10yr 4/4 10yr 6/2	SiCILo	NCM
B2.01	0-18	10yr 6/2 10yr 4/4	SiLo	Rocks; NCM
B2.01	0-10	10yr 4/4 10yr 4/6	SiLo	NCM
DZ.UZ	20-25	10yr 4/6	SiCILo	NCM
B2.03	0-7	10yr 6/6	SiLo	Rocks; NCM
B2.03	0-7	10yr 4/4 10yr 4/4	SiLo	NCM
DZ.U4	20-30	10yr 4/4 10yr 6/6	SiCILo	NCM
B2.05	0-31	10yr 4/4	SiLo	NCM
B2.05	0-31	10yr 4/4	SiLo	NCM
D2.00	23-37	10yr 4/4	SiCILo	NCM
B2.07	0-26	10yr 4/4	SiLo	Rocks; NCM
B2.07	0-20	10yr 4/4 10yr 4/6	SiLo	NCM
DZ.00	20-27	10yr 4/6	SiCILo	NCM
B2.09	0-26	10yr 4/4	SiLo	Rocks; NCM
B2.07	0-20	10yr 4/4	SiLo	Rocks; NCM
B2.10	0-10	10yr 4/4	SiLo	NCM
DZ.11	10-20	10yr 4/4	SiCILo	NCM
B2.12	0-25	10yr 4/4	SiLo	NCM
DZ. IZ	25-29	10yr 4/4	SiCILo	Rocks; NCM
B2.13	0-16	10yr 4/4	SiLo	Rocks; NCM
B2.14	0-26	10yr 4/6	SiLo	Rocks; NCM
B2.15	0-26	10yr 4/4	SiLo	NCM
B2.16	0-14	10yr 4/4	SiLo	NCM
D2.10	14-24	10yr 5/2	SiCILo	NCM
B2.17	0-19	10yr 4/4	SiLo	Rocks; NCM
B2.17	0-19	10yr 4/4	SiLo	NCM
52.10	28-33	10yr 4/8	SiCILo	Rocks; NCM
B2.19	0-23	10yr 4/4	SiLo	NCM
52.17	23-33	10yr 5/3	SiCILo	NCM
B2.20	0-25	10yr 4/4	SiLo	NCM
22.20	25-35	10yr 6/6	SiCILo	NCM
B3.01	0-21	10yr 4/4	SiLo	Rocks; NCM
B3.02	0-23	10yr 3/2	SiLo	Rocks; NCM
B3.03	0-26	10yr 4/4	SiLo	NCM
20.00	26-36	10yr 4/4	SiCILo	NCM
B3.04	0-27	10yr 4/4	SiLo	NCM
20.01	27-37	10yr 5/2	SiCILo	NCM
B3.05	0-30	10yr 4/4	SiLo	NCM
20.00	30-40	10yr 5/4	SiLo	NCM
B3.06	0-28	10yr 4/4	SiLo	NCM
20.00	28-38	10yr 6/6	SiCILo	NCM
B3.07	0-24	10yr 4/4	SiLo	NCM
20.07	24-34	10yr 6/3	SiCILo	NCM
L	2101	1031 010	OTOTEO	p

B3.08	0-30	10yr 4/4	SiLo	NCM
B3.09	0-23	10yr 3/2	SiLo	NCM
D3.07	23-33	10yr 6/8	SiCILo	NCM
B3.10	0-28	10yr 4/4	SiLo	NCM
D3.10	28-38	10yr 4/4	SiCILo	NCM
B3.11	0-22	10yr 3/2	SiLo	NCM
D3.11	22-32	10yr 5/2	SiCILo	NCM
B3.12	0-26	10yr 4/4	SiLo	NCM
D3.12	26-36	10yr 4/4	SiCILo	NCM
B3.13	0-23	10yr 4/4	SiLo	NCM
D3.13	23-33	10yr 4/4	SiCILo	NCM
B3.14	0-25	10yr 4/4	SiLo	NCM
B3.15	0-26	10yr 4/4 10yr 3/2	SiLo	NCM
D3.13	26-36	10yr 5/2	SiCILo	NCM
B3.16	0-25	10yr 4/4	SiLo	NCM
D3.10	25-35	10yr 4/4	SiCILo	NCM
B3.17	0-33	10yr 4/4	SiLo	Rocks; NCM
B3.17	0-33	10yr 4/4 10yr 4/4	SiLo	NCM
D3.10	27-30		SiCILo	NCM
C2 01		10yr 6/6		
C2.01	0-14	10yr 4/4	SiLo	NCM Pagico NCM
C2 02	14-32	10yr 4/4	SiLo	Rocks; NCM
C2.02	0-26	10yr 4/3	SiLo	NCM NCM
C2 02	26-36	10yr 4/6	SiCILo	NCM NCM
C2.03	0-34	10yr 4/3	SiLo	NCM NGM
00.04	34-44	10yr 4/6	SiCILo	NCM
C2.04	0-25	10yr 4/3	SiLo	NCM
00.05	25-35	10yr 4/6	SiCILo	NCM
C2.05	0-7	10yr 4/3		NCM
22.24	7-23	10yr 4/6		NCM
C2.06	0-27	10yr 4/6	SiLo	NCM
00.07	27-37	10yr 4/3	SiCILo	NCM
C2.07	0-34	10yr 4/6	SiLo	NCM
00.00	34-45	10yr 4/3	SiCILo	NCM
C2.08	0-29	10yr 4/3	SiLo	NCM
00.00	29-39	10yr 4/6	SiCILo	NCM
C2.09	0-12	10yr 4/3	SiLo	Rocks; NCM
C2.10	0-10	10yr 4/3	SiLo	NCM
22.11	10-20	10yr 5/4	SiCILo	NCM
C2.11	0-23	10yr 4/3	SiLo	NCM
	23-33	10yr 5/4	SiCILo	NCM
C2.12	0-30	10yr 4/3	SiLo	NCM
	30-40	10yr 5/4	SiCILo	NCM
C2.13	0-27	10yr 4/3	SiLo	Rocks; NCM
C2.14	0-23	10yr 4/3	SiLo	NCM
	23-33	10yr 5/4	SiCILo	NCM
C2.15	0-30	10yr 4/3	SiLo	NCM
	30-40	10yr 5/4	SiCILo	NCM
C2.16	0-28	10yr 4/3	SiLo	NCM
	28-40	10yr 5/4	SiCILo	NCM
C2.17	0-23	10yr 4/3	SiLo	NCM
	23-33	10yr 5/4	SiCILo	NCM
C2.18	0-26	10yr 4/3	SiLo	NCM
	26-36	10yr 5/4	SiCILo	NCM
C2.19	0-24	10yr 4/3	SiLo	NCM
	24-34	10yr 5/4	SiCILo	NCM
C2.20	0-28	10yr 4/3	SiLo	NCM
	28-38	10ýr 5/4	SiCILo	NCM
C3.01	0-24	10yr 4/4	SiLo	NCM
	•			

	24-34	10 yr 5/2	SiCILo	NCM
C3.02	0-36	10yr 5/3 10yr 4/3	SiL0	Rocks; NCM
C3.02	0-30	10yr 4/3	SiL0	NCM
C3.U3	25-35	10yr 4/3	SiL0	NCM
C3.04	0-35	10yr 7/2 10yr 4/4	SiL0	Rocks; NCM
C3.04	0-35		SiL0	NCM
C3.05	23-32	10yr 4/4	SiCILo	NCM
C2 04	0-29	10yr 5/3	SiLo	NCM
C3.06	29-39	10yr 4/3 2.5y 5/4	SiCILo	NCM
C3.07	0-23	2.5y 5/4 10yr 4/3	SiLo	NCM
C3.07	23-33	10yr 7/2	SiLo	NCM
C3.08	0-14	10yr 7/2 10yr 4/4	SiL0	NCM
C3.00	14-28	10yr 4/4 10yr 5/3	SiCILo	NCM
C3.09	0-21		SiLo	NCM
C3.09	21-31	10yr 4/4 10yr 5/3	SiCILo	NCM
C3.10	0-23	10yr 3/3	SiLo	NCM
C3.10	23-30		SiCILo	Rocks; NCM
C3.11	0-26	2.5y 5/4 10yr 4/3	SiLo	NCM
C3.11	26-36	10yr 7/2	SiLo	NCM
C2 12			SiL0	
C3.12	0-28 28-38	10yr 4/4 10yr 5/3	SiCILo	NCM NCM
C3.13	0-18	10yr 3/3	SiL0	NCM
C3.13	18-28	10yr 4/4 10yr 5/3	SiCILo	NCM
C3.14	0-25	10yr 3/3	SiLo	NCM
C3.14	25-35	2.5y 5/4	SiCILo	NCM
C2 1E	0-25		SiL0	NCM
C3.15	25-35	10yr 4/3 10yr 7/2	SiL0	NCM
C3.16	0-30		SiL0	NCM
C3.10	30-40	10yr 4/4 10yr 5/3	SiCILo	NCM
C3.17	0-17		SiL0	NCM
C3.17	17-27	10yr 4/4 10yr 5/3	SiCILo	NCM
C3.18	0-28		SiL0	NCM
C3.10	28-38	10yr 4/3 2.5y 5/4	SiCILo	NCM
C3.19	0-29	10yr 4/3	SiLo	NCM
C3.19	29-39	10yr 7/2	SiLo	NCM
C3.20	0-28	10yr 7/2	SiLo	NCM
C3.20	28-38	10yr 4/4 10yr 5/3	SiCILo	NCM
C3.21	0-25	10yr 4/4	SiLo	NCM
C3.21	15-25	10yr 5/3	SiCILo	NCM
C3.22	0-20	10yr 3/3	SiLo	NCM
C3.22	20-30	7.5y 5/4	SiCILo	NCM
C3.23	0-24	10yr 4/3	SiLo	NCM
UJ.ZJ	24-34	10yr 7/2	SiLo	NCM
C3.24	0-28	10yr 7/2	SiLo	NCM
UJ.24	28-40	10yr 4/4 10yr 5/3	SiCILo	NCM
C3.25	0-22	10yr 4/4	SiLo	NCM
03.20	22-32	10yr 4/4 10yr 5/3	SiCILo	NCM
C3.26	0-29	10yr 4/3	SiLo	NCM
03.20	29-39	2.5y 5/4	SiCILo	NCM
C3.27	0-26	10yr 4/3	SiLo	NCM
UJ.Z1	26-36	10yr 7/2	SiLo	NCM
C3.28	0-21	10yr 7/2	SiLo	NCM
UJ.ZU	21-31	10yr 4/4 10yr 6/3	SiCILo	NCM
C3.29	0-23	10yr 6/3	SiLo	NCM
UJ.Z7	23-33	10yr 4/4 10yr 5/3	SiCILo	NCM
C3.30	0-30	10yr 5/3	SiLo	NCM
US.3U	30-40	2.5y 5/4	SiCILo	NCM
C3.31	0-28	2.5y 5/4 10yr 4/3	SiLo	NCM
U3.31	U-ZŎ	10yl 4/3	SILU	INCIVI

	20.20	10.007/0	Cillo	NOM
C2 22	28-38	10yr 7/2	SiLo	NCM NCM
C3.32	0-30	10yr 4/3	SiLo	NCM NCM
00.00	30-40	2.5y 5/4	SiCILo	NCM
C3.33	0-19	10yr 4/4	SiLo	NCM
22.24	19-29	10yr 5/3	SiCILo	NCM
C3.34	0-26	10yr 4/3	SiLo	NCM
	26-36	2.5y 5/4	SICILo	NCM
C3.35	0-27	10yr 4/3	SiLo	NCM
	27-31	10yr 7/2	SiLo	Rocks; NCM
C3.36	0-22	10yr 4/4	SiLo	NCM
	22-33	10yr 5/3	SiCILo	NCM
C3.37	0-19	10yr 4/4	SiLo	NCM
	19-29	10yr 5/3	SiCILo	NCM
C3.38	0-25	10yr 4/3	SiLo	NCM
	25-35	2.5y 5/4	SiCILo	NCM
C3.39	0-26	10yr 4/3	SiLo	NCM
	26-36	10yr 7/2	SiLo	NCM
C3.40	0-24	10yr 4/4	SiLo	NCM
	24-34	10yr 6/3	SiCILo	NCM
C3.41	0-23	10yr 4/4	SILo	NCM
	23-33	10yr 5/3	SiCILo	NCM
C3.42	0-31	10yr 4/3	SiLo	NCM
	31-41	10yr 7/2	SiLo	NCM
C3.43	0-24	10yr 4/3	SiLo	NCM
	24-34	10ýr 6/8	SiCILo	NCM
C3.44	0-30	10yr 4/4	SiLo	NCM
	30-40	10yr 5/3	Si	NCM
C3.45	0-26	10ýr 4/4	SiLo	NCM
	26-36	10yr 6/3	SiCILo	NCM
C3.46	0-29	10yr 4/3	SiLo	NCM
	29-39	10ýr 7/2	SiLo	NCM
C3.47	0-22	10ýr 4/3	SiLo	NCM
	22-32	2.5y 5/4	SiLo	NCM
C3.48	0-30	10yr 4/4	SiLo	NCM
	30-40	10yr 5/3	SiCILo	NCM
C3.49	0-33	10ýr 4/4	SiLo	NCM
	33-43	10yr 6/2	SiCILo	NCM
C3.50	0-28	10yr 4/3	SiLo	NCM
	28-38	10ýr 7/2	SiLo	NCM
C3.51	0-30	10ýr 4/3	SiLo	NCM
	30-40	2.5y 5/4	SiLo	NCM
C3.52	0-28	10yr 4/4	SiLo	NCM
	28-41	10yr 5/3	Si	NCM
C3.53	0-29	10yr 4/4	SiLo	NCM
	29-39	10yr 5/3	SiCILo	NCM
C3.54	0-29	10yr 4/4	SiLo	NCM
	29-39	10yr 7/2	SiLo	NCM
C3.55	0-28	10yr 4/3	SiLo	NCM
	28-38	2.5y 5.4	SiLo	NCM
C3.56	0-33	10yr 4/4	SiLo	NCM
	33-43	10yr 5/3	Si	NCM
C3.57	0-33	10yr 4/4	SiLo	NCM
	33-43	10yr 4/2	SiCILo	NCM
C3.58	0-29	10yr 4/3	SiLo	NCM
	29-39	10yr 7/2	SiLo	NCM
C3.59	0-31	10yr 4/3	SiLo	NCM
33.37	31-41	2.5y 5/4	SiLo	NCM
C3.60	0-25	10yr 4/4	SiLo	NCM
33.30	10 20	1.01.1/1	0.20	1

	25-39	10yr 6/2	SaLo	NCM
C3.61	0-32	10yr 4/4	SiLo	NCM
	32-42	10yr 4/2	SiCILo	NCM
C3.62	0-28	10yr 4/3	SiLo	NCM
	28-38	10yr 4/2	SiLo	NCM
C3.63	0-30	10yr 4/3	SiLo	NCM
	30-40	10yr 5/6	SiLo	NCM
C3.64	0-50	10yr 4/4	SiLo	NCM
C3.65	0-21	10yr 4/4	SiLo	NCM
	21-31	10yr 4/6	SICILo	NCM
C3.66	0-27	10yr 4/3	SiLo	NCM
	27-34	10ýr 4/2	SiLo	Rocks; NCM
C3.67	0-31	10yr 4/3	SiLo	NCM
	31-41	10ýr 5/6	SiLo	NCM
C3.68	0-26	10ýr 4/3	SiLo	NCM
	26-36	2.5y 5/4	SiCILo	NCM
C3.69	0-17	10yr 4/4	SiLo	NCM
	17-27	10yr 6/3	SiCILo	NCM
C3.70	0-31	10yr 4/3	SiLo	NCM
	31-41	10yr 7/2	SiLo	NCM
C3.71	0-28	10yr 4/3	SiLo	NCM
	28-38	2.5y 5/4	SiCILo	NCM
C3.72	0-26	10yr 4/4	SiLo	NCM
	26-36	10yr 5/3	SiCILo	NCM
C3.73	0-14	10yr 4/4	SiLo	NCM
	14-24	10yr 6/3	SiCILo	NCM
C3.74	0-33	10yr 4/3	SiLo	NCM
	33-39	10yr 7/2	SiLo	Rocks; NCM
C3.75	0-26	10yr 4/3	SiLo	NCM
	26-36	2.5y 5/4	SiCILo	NCM
C3.76	0-18	10yr 4/4	SiLo	NCM
	18-28	10yr 5/3	SiCILo	NCM
C3.77	0-16	10yr 4/4	SiLo	NCM
	16-26	10yr 4/6	SiCILo	NCM
C3.78	0-31	10yr 4/3	SiLo	NCM
	31-41	10yr 7/2	SiLo	NCM
C3.79	0-29	10yr 4/3	SiLo	NCM
	29-40	2.5y 5/4	SiCILo	NCM
C3.80	0-37	10yr 4/4	SiLo	NCM
	37-47	10yr 6/3	SiLo	NCM
C3.81	0-5	10yr 4/4	SiLo	NCM
	5-15	10yr 4/6	SiCILo	NCM
C3.82	0-29	10yr 4/3	SiLo	NCM
	29-39	10yr 7/2	SiLo	NCM
C3.83	0-17	10yr 4/3	SiLo	NCM
	17-27	2.5y 5/4	SiCILo	NCM
C3.84	0-29	10yr 4/4	SiLo	NCM
	29-39	10yr 5/3	SiCILo	NCM
C3.85	0-9	10yr 4/3	SiLo	NCM
	9-19	10yr 5/4	SiCILo	NCM
C3.86	0-28	10yr 4/3	SiLo	NCM
	28-38	10yr 7/2	SiLo	NCM
C3.87	0-19	10yr 4/3	SiLo	NCM
	19-29	2.5y 5/4	SiCILo	NCM
C3.88	0-31	10yr 4/4	SiLo	NCM
	31-41	10yr 5/3	SiCILo	NCM
C3.89	0-17	10yr 4/3	SiLo	NCM
	17-27	10yr 5/4	SiCILo	NCM
I—————————————————————————————————————		,		•

C3.90	0-32	10 vr 1/2	SiLo	NCM
C3.90	32-42	10yr 4/3 10yr 7/2	SiLo	NCM
C3.91	0-20		SiLo	NCM
C3.91	20-30	10yr 4/3	SiCILo	NCM
C3.92	0-35	2.5y 5/4	SiLo	NCM
C3.92		10yr 4/4	SiCILo	NCM
C2 02	35-45	10yr 5/2	SiLo	NCM
C3.93	0-14	10yr 4/3	SiCILo	
C2 04	14-24	10yr 5/4		NCM NCM
C3.94	0-29 29-39	10yr 4/3 10yr 7/2	SiLo SiLo	NCM NCM
C2 0F	0-25	10yr 4/3	SiLo	
C3.95			SIL0	Rocks; NCM
C3.96	0-34	10yr 4/3	SiLo SiCILo	NCM NCM
C2 07	34-44	10yr 5/2		NCM NCM
C3.97	0-18	10yr 4/3	SiLo SiCILo	NCM NCM
C2 00	18-28	10yr 5/4		NCM NCM
C3.98	0-30	10yr 4/3	SiLo	NCM NCM
C2 00	30-40	10yr 7/2	SiLo	NCM NCM
C3.99	0-28	10yr 4/3	SiLo	NCM NCM
C2 100	28-38	2.5y 5/4	SiCILo	NCM NCM
C3.100	0-32	10yr 4/3	SiLo	NCM NCM
C4 01	32-42	10yr 5/4	SiCILo	NCM NCM
C4.01	0-28	10yr 4/3	SiLo	NCM NCM
C4.00	28-38	10yr 5/8	SiLo	NCM NCM
C4.02	0-28	10yr 4/3	SiLo	NCM NCM
C4.00	28-38	10yr 5/8	SiLo	NCM NCM
C4.03	0-20	10yr 4/3	SiLo	NCM
04.04	20-30	10yr 5/8	SiLo	NCM
C4.04	0-33	10yr 4/3	SiLo	NCM
04.05	33-43	10yr 5/8	SiCl	NCM
C4.05	0-29	10yr 4/3	SiLo	NCM
04.07	29-39	10yr 4/3	SiLo	NCM
C4.06	0-26	10yr 4/3	SiLo	NCM
04.07	26-36	10yr 5/8	SiLo	NCM
C4.07	0-30	10yr 4/3	SiLo	NCM
04.00	30-40	10yr 5/8	SiLo	NCM
C4.08	0-25	10yr 4/3	SiLo	NCM
04.00	25-35	10yr 5/8	SiLo	NCM Paging NCM
C4.09	0-10	10yr 4/3	SiLo	Rocks; NCM
C4.10	0-25	10yr 4/3	SiLo	NCM
0111	25-35	10yr 5/8	SiLo	NCM
C4.11	0-29	10yr 4/3	SiLo	NCM NCM
04.10	29-39	10yr 5/8	SiLo	NCM NCM
C4.12	0-20	10yr 4/3	SiLo	NCM NCM
C4 12	20-30	10yr 5/8	SiLo	NCM NCM
C4.13	0-30	10yr 4/3	SiLo	NCM NCM
C / 1 /	30-40	10yr 5/8	SiLo	NCM NCM
C4.14	0-29	10yr 4/3	SiLo	NCM NCM
ļ	29-31	10yr 4/6	SiCI	NCM NCM
	31-33	10yr 2/1	Si	NCM NCM
C / 1 F	33-44	10yr 5/8	LoSi	NCM NCM
C4.15	0-23	10yr 4/3	SiLo	NCM NCM
041/	23-33	10yr 5/8	SiLo	NCM
C4.16	0-25	10yr 4/3	SiLo	NCM
04.17	25-35	10yr 5/8	SiLo	NCM
C4.17	0-23	10yr 4/3	SiLo	NCM NOM
04.10	23-33	10yr 5/8	SiLo	NCM NCM
C4.18	0-24	10yr 4/3	SiLo	NCM
	24-34	10yr 5/8	SiLo	NCM

0.4.10	To oo	110 110	lou	Note
C4.19	0-30	10yr 4/3	SiLo	NCM
	30-40	10yr 5/8	SiCl	NCM
C4.20	0-29	10yr 4/3	SiLo	NCM
	29-39	10yr 5/8	SiLo	NCM
C4.21	0-25	10yr 4/3	SiLo	NCM
	25-35	10yr 5/8	SiLo	NCM
C4.22	0-28	10yr 4/3	SiLo	NCM
	28-38	10yr 5/8	SiLo	NCM
C4.23	0-26	10yr 4/3	SiLo	Rocks; NCM
C4.24	0-28	10yr 4/3	SiLo	NCM
	28-40	10yr 5/8	SiLo	NCM
C4.25	0-26	10ýr 4/3	SiLo	Rocks; NCM
C4.26	0-28	10ýr 4/3	SiLo	NCM
	28-38	10yr 5/8	SiLo	NCM
C4.27	0-24	10yr 4/3	SiLo	NCM
	24-34	10yr 5/8	SiLo	NCM
C4.28	0-29	10yr 4/3	SiLo	NCM
0 1120	29-39	10yr 5/8	SiLo	NCM
C4.29	0-10	10yr 4/3	SiLo	Rocks; NCM
C4.30	0-20	10yr 4/2	SiLo	Rocks; NCM
01.00	20-30	10yr 5/8	SiLo	NCM
C4.31	0-22	10yr 4/3	SiLo	NCM
C4.51	22-32	10yr 5/8	SiLo	NCM
C4.32	0-28	10yr 4/3	SiLo	NCM
U4.JZ	28-38	10yr 5/8	SiLo	NCM
C4.33	0-26	10yr 4/3	SiLo	NCM
C4.33	26-36	10yr 4/3	SiL0	NCM
C4.34	0-24	10yr 3/6	SiL0	Rocks; NCM
C4.34	0-24	10yr 4/3	SiL0	Rocks; NCM
C4.36	0-26	10yr 4/3	SiLo SiLo	NCM NCM
C4 27	26-36	10yr 5/8		NCM NCM
C4.37	0-26	10yr 4/3	SiLo	NCM
C4.20	26-36	10yr 5/8	SiLo	NCM
C4.38	0-29	10yr 4/3	SiLo	NCM
04.00	29-39	10yr 5/8	SiLo	NCM
C4.39	0-28	10yr 4/3	SiLo	NCM
0.4.40	28-38	10yr 5/8	SiLo	NCM
C4.40	0-26	10yr 4/2	SiLo	NCM
0.4.44	26-36	10yr 5/8	SiLo	NCM
C4.41	0-21	10yr 4/3	SiLo	NCM
0.1.10	21-31	10yr 5/8	SiLo	NCM
C4.42	0-26	10yr 4/3	SiLo	NCM
0.4.40	26-36	10yr 5/8	SiLo	NCM
C4.43	0-25	10yr 4/3	SiLo	NCM
	25-35	10yr 5/8	SiLo	NCM
C4.44	0-24	10yr 4/3	SiLo	NCM
	24-34	10yr 5/8	SiLo	NCM
C4.45	0-24	10yr 4/3	SiLo	NCM
	24-34	10yr 5/8	SiLo	NCM
C4.46	0-26	10yr 4/3	SiLo	NCM
	26-36	10yr 5/8	SiLo	NCM
C4.47	0-30	10yr 4/3	SiLo	NCM
	30-40	10yr 5/8	SiLo	NCM
C4.48	0-24	10ýr 4/3	SiLo	NCM
	24-34	10ýr 5/8	SiCILo	NCM
C4.49	0-26	10yr 4/3	SiLo	NCM
	26-36	10yr 5/8	SiLo	NCM
C4.50	0-25	10yr 4/3	SiLo	NCM
	•		•	

) TE 2E	10 yr E /0	CICILO	NOM
C4 F1	25-35	10yr 5/8	SiCILo	NCM NCM
C4.51	0-24	10yr 4/3	SiLo	NCM NCM
04.50	24-34	10yr 5/8	SiLo	NCM
C4.52	0-30	10yr 4/3	SiLo	NCM
04.50	30-40	10yr 5/8	SiLo	NCM
C4.53	0-22	10yr 4/2	SiLo	NCM
	22-32	10yr 5/8	SiCILo	NCM
C4.54	0-26	10yr 4/3	SiLo	NCM
	26-40	10yr 5/8	SiCl	NCM
C4.55	0-27	10yr 4/3	SiLo	NCM
	27-37	10yr 5/8	SiLo	NCM
C4.56	0-20	10yr 4/3	SiLo	NCM
	20-30	10yr 5/8	SiLo	NCM
C4.57	0-29	10yr 4/3	SiLo	NCM
	29-33	10yr 5/8	SiLo	Rocks; NCM
C4.58	0-23	10yr 4/2	SiLo	NCM
	23-37	10yr 5/8	SiCILo	NCM
C4.59	0-23	10yr 4/3	SiLo	Rocks; NCM
C4.60	0-28	10yr 4/3	SiLo	NCM
	28-38	10yr 5/8	SiLo	NCM
C4.61	0-25	10yr 4/3	SiLo	NCM
	25-35	10yr 5/8	SiLo	NCM
C4.62	0-30	10yr 4/3	SiLo	NCM
	30-40	10yr 5/8	SiLo	NCM
C4.63	0-28	10yr 4/2	SiCILo	NCM
	28-38	10yr 5/8	SiCILo	NCM
C4.64	0-26	10ýr 4/3	SiLo	NCM
	26-38	10ýr 5/8	Si	NCM
C4.65	0-25	10yr 4/3	SiLo	NCM
	25-35	10yr 5/8	SiLo	NCM
C4.66	0-28	10yr 4/3	SiLo	NCM
	28-38	10yr 5/8	SiLo	NCM
C4.67	0-23	10yr 4/3	SiLo	NCM
	23-33	10yr 5/8	SiLo	NCM
C4.68	0-23	10ýr 4/2	SiLo	NCM
	23-33	10ýr 5/8	SiCILo	NCM
C4.69	0-28	10yr 4/3	SiLo	Rocks; NCM
C4.70	0-21	10yr 4/2	SiLo	NCM
	21-31	10yr 5/8	SiCILo	NCM
C4.71	0-27	10yr 4/3	SiLo	NCM
	27-37	10yr 5/8	SiLo	NCM
C4.72	0-23	10yr 4/3	SiLo	NCM
	23-33	10yr 5/8	SiLo	NCM
C4.73	0-26	10yr 4/2	SiLo	NCM
	26-36	10yr 5/8	SiCILo	NCM
C4.74	0-38	10yr 4/3	SiLo	Rocks; NCM
C4.75	0-30	10yr 4/2	SiLo	NCM
	23-33	10yr 5/8	SiCILo	NCM
C4.76	0-23	10yr 4/3	SiLo	NCM
2 3	23-33	10yr 5/8	SiLo	NCM
C4.77	0-26	10yr 4/3	SiLo	NCM
	26-36	10yr 5/8	SiLo	NCM
C4.78	0-29	10yr 4/2	SiLo	NCM
3 0	29-39	10yr 5/8	SiCILo	NCM
C4.79	0-37	10yr 4/3	SiLo	Rocks; NCM
C4.80	0-25	10yr 4/3	SiLo	NCM
31.00	25-35	10yr 5/8	SiLo	NCM
C4.81	0-29	10yr 4/3	SiLo	NCM
01.01	0 4 /	1011710	JILU	I i v 🔾 i v i

C4.82		29-39	10yr 5/8	SiLo	NCM
28.38	C4.82				
G483	C4.02				
38-44	C1 02				
C4 84 0.36 Dyr 4/3 SILO Rocks: NCM C4 85 0.30 Dyr 4/3 SILO NCM C4 86 0.30 Dyr 4/3 SILO NCM C3 87 0.30 Dyr 4/3 SILO NCM C4 88 0.28 Dyr 5/8 SILO NCM C4 88 0.28 Dyr 4/2 SILO NCM C4 89 0.10 Toy 4/3 SILO NCM C4 90 0.23 Toy 4/3 SILO NCM C4 91 0.24 Toy 4/3 SILO NCM C4 91 0.24 Toy 4/3 SILO NCM C4 92 0.24 Toy 4/2 SILO NCM C4 92 0.24	C4.03				
C4.85	CAOA				
State					
C4 86	C4.03				
30-40 10yr 5/8 SILD NCM	C1 04				
C4.88	C4.00				
C4.88	C 4 0 7				
C4.88	C4.87				
28.38	C4 00				
C4.89 O-10 10yr 4/3 SiLo Rocks: NCM C4.90 O-23 10yr 4/3 SiLo NCM C4.91 O-24 10yr 4/3 SiLo NCM C4.91 O-24 10yr 4/3 SiLo NCM C4.92 O-24 10yr 4/3 SiLo NCM C4.93 10yr 5/8 SiLo NCM C4.94 10yr 5/8 SiLo NCM C4.94 10yr 4/2 SiLo NCM C4.94 0-23 10yr 4/3 SiLo NCM C4.94 0-23 10yr 4/2 SiLo NCM C4.95 0-33 10yr 4/2 SiLo NCM C4.95 0-31 10yr 4/2 SiLo NCM C4.96 0-25 10yr 4/3 SiLo NCM C4.97 0-25 10yr 4/3 SiLo NCM C4.98 0-26 10yr 4/3 SiLo NCM C4.99 0-30 10yr 4/3 SiLo	C4.88				
C4.90 Q-23 10yr 4/3 SiLo NCM C4.91 Q-24 10yr 4/3 SiLo NCM C4.92 Q-24 10yr 4/3 SiLo NCM C4.92 Q-24 10yr 4/3 SiLo NCM C4.93 Q-24 10yr 4/2 SiLo NCM C4.93 Q-24 10yr 4/2 SiLo NCM C4.94 Q-23 10yr 4/3 SiLo NCM C4.94 Q-23 10yr 4/3 SiLo NCM C4.95 Q-23 10yr 4/3 SiLo NCM C4.96 Q-23 10yr 4/2 SiLo NCM C4.97 Q-25 10yr 4/3 SiLo NCM C4.96 Q-25 10yr 4/3 SiLo NCM C4.97 Q-25 10yr 4/3 SiLo NCM C4.97 Q-25 10yr 4/3 SiLo NCM C4.98 Q-26 10yr 4/3 SiLo NCM C4.99 Q-30<	C4.00				
23-33 10yr 5/8 SiLo NCM					
C4.91 0.24 10yr 4/3 SiLo NCM C4.92 0.24 10yr 4/3 SiLo NCM C4.92 0.24 10yr 4/3 SiLo NCM C4.93 0.24 10yr 4/2 SiLo NCM C4.94 0.23 10yr 4/3 SiLo NCM C4.94 0.23 10yr 4/3 SiLo NCM C4.95 0.23 10yr 5/8 SiCl NCM C4.96 0.25 10yr 4/3 SiLo NCM C4.97 0.25 10yr 4/3 SiLo NCM C4.97 0.25 10yr 4/3 SiLo NCM C4.98 0.26 10yr 5/8 SiLo NCM C4.99 0.30 10yr 5/8 SiLo NCM C4.100 0.25	C4.90				
C4.92	C4 01				
C4.92 0-24 10yr 4/3 SiLo NCM C4.93 0-24 10yr 4/2 SiLo NCM C4.93 0-24 10yr 4/2 SiLo NCM C4.94 0-23 10yr 4/3 SiLo NCM C4.95 0-23 10yr 5/8 SiCl NCM C4.95 0-23 10yr 5/8 SiClu NCM C4.96 0-25 10yr 4/3 SiLo NCM C4.97 0-25 10yr 4/3 SiLo NCM C4.97 0-25 10yr 4/3 SiLo NCM C4.98 0-26 10yr 4/3 SiLo NCM C4.98 0-26 10yr 4/3 SiLo NCM C4.99 0-30 10yr 5/8 SiClu NCM C4.99 0-30 10yr 5/8 SiClu NCM C4.100 0-25 10yr 5/8 SiClu NCM C4.100 0-25 10yr 5/8 SiClu NCM C5.01 <t< td=""><td>C4.91</td><td></td><td></td><td></td><td></td></t<>	C4.91				
C4.93	C4.00				
C4.93 0.24 10yr 4/2 Sil.0 NCM C4.94 0.23 10yr 4/3 Sil.0 NCM C4.94 0.23 10yr 4/3 Sil.0 NCM C4.95 0.23 10yr 5/8 SiCl NCM C4.96 0.25 10yr 4/3 SiLo NCM C4.96 0.25 10yr 4/3 SiLo NCM C4.97 0.25 10yr 4/3 SiLo NCM C4.97 0.25 10yr 5/8 SiLo NCM C4.98 0.26 10yr 4/3 SiLo NCM C4.98 0.26 10yr 4/2 SiLo NCM C4.99 0.30 10yr 4/2 SiLo NCM C4.99 0.30 10yr 4/3 SiLo NCM C4.100 0.25 10yr 4/2 SiLo NCM C5.01 0.20 10yr 3/2 SiLo NCM C5.02 0.25 10yr 3/2 SiLo NCM C5.03 0	C4.9Z				
C4.94 0.23 10yr 4/3 SiCIL o NCM C4.94 0.23 10yr 4/3 SiLO NCM 23.34 10yr 5/8 SiCI NCM C4.95 0.23 10yr 4/2 SiLO NCM C4.96 0.25 10yr 4/3 SiLO NCM C4.97 0.25 10yr 4/3 SiLO NCM C4.97 0.25 10yr 4/3 SiLO NCM C4.97 0.25 10yr 4/3 SiLO NCM C4.98 0.26 10yr 4/3 SiLO NCM C4.98 0.26 10yr 4/2 SiLO NCM C4.99 0.30 10yr 4/2 SiLO NCM C4.99 0.30 10yr 4/2 SiLO NCM C4.100 0.25 10yr 4/2 SiLO NCM C5.01 0.20 10yr 5/8 SiClD NCM C5.02 0.25 10yr 3/2 SiLO NCM C5.02 0.25	C4 02				
C4.94 0-23 10yr 5/8 SICI NCM C4.95 0-23 10yr 5/8 SICI NCM C4.96 0-23 10yr 4/2 SILO NCM C4.96 0-25 10yr 4/3 SILO NCM C4.97 0-25 10yr 4/3 SILO NCM C4.97 0-25 10yr 4/3 SILO NCM C4.98 0-26 10yr 5/8 SILO NCM C4.98 0-26 10yr 5/8 SICILO NCM C4.99 0-30 10yr 5/8 SICILO NCM C4.100 0-25 10yr 4/2 SILO NCM C5.01 0-20 10yr 3/2 SILO NCM C5.01 0-20 10yr 3/2 SILO NCM C5.02 0-25 10yr 3/2 SILO NCM C5.03 0-5 10yr 3/2 SILO NCM C5.04 0-18 10yr 5/6 SILO NCM C5.05 0	C4.93				
C4.95	C4 O4				
C4.95 0-23 10yr 4/2 SILO NCM C4.96 0-25 10yr 4/3 SILO NCM C4.96 0-25 10yr 4/3 SILO NCM C4.97 0-25 10yr 4/3 SILO NCM C4.98 0-26 10yr 4/3 SILO NCM C4.98 0-26 10yr 5/8 SICILO NCM C4.99 0-30 10yr 4/2 SILO NCM C4.99 0-30 10yr 4/3 SILO NCM C4.100 0-25 10yr 4/2 SILO NCM C5.01 0-25 10yr 5/8 SICILO NCM C5.01 0-20 10yr 5/8 SILO NCM C5.01 0-20 10yr 3/2 SILO NCM C5.02 0-25 10yr 3/2 SILO NCM C5.03 0-5 10yr 3/2 SILO NCM C5.04 0-18 10yr 3/2 SILO NCM C5.05 0	C4.94				
C4.96	CAOF				
C4.96 0-25 10yr 4/3 SiLo NCM 25.35 10yr 5/8 SiLo NCM C4.97 0-25 10yr 4/3 SiLo NCM 25.35 10yr 5/8 SiLo NCM C4.98 0-26 10yr 4/2 SiLo NCM C4.99 0-30 10yr 4/3 SiLo NCM C4.100 0-25 10yr 4/2 SiLo NCM C4.100 0-25 10yr 5/8 SiCILo NCM C5.01 0-20 10yr 3/2 SiLo NCM C5.01 0-20 10yr 3/2 SiLo NCM C5.02 0-25 10yr 3/2 SiLo NCM C5.03 0-5 10yr 3/2 SiLo NCM C5.04 0-18 10yr 3/2 SiLo NCM C5.05 0-16 10yr 3/2 SiLo NCM C5.06 0-10 10yr 3/2 SiLo NCM C5.07 0-19 10yr 3/2 <t< td=""><td>C4.95</td><td></td><td></td><td></td><td></td></t<>	C4.95				
25-35	04.07				
C4.97 0-25 10yr 4/3 SiLo NCM 25-35 10yr 5/8 SiLo NCM C4.98 0-26 10yr 4/2 SiLo NCM 26-36 10yr 5/8 SiCLo NCM C4.99 0-30 10yr 4/3 SiLo Rocks; NCM C4.100 0-25 10yr 4/2 SiLo NCM C5.01 0-20 10yr 3/2 SiLo NCM C5.01 0-20 10yr 3/2 SiLo NCM C5.02 0-25 10yr 3/2 SiLo NCM C5.02 0-25 10yr 3/2 SiLo NCM C5.03 0-5 10yr 3/2 SiLo NCM C5.04 0-18 10yr 3/2 SiLo NCM C5.04 0-18 10yr 3/2 SiLo NCM C5.05 0-16 10yr 3/2 SiLo NCM C5.06 0-10 10yr 3/2 SiLo NCM C5.07 0-19 10yr 3/2	C4.96				
C4.98	04.07				
C4.98 0-26 10 yr 4/2 SiLo NCM 26-36 10 yr 5/8 SiCILo NCM C4.99 0-30 10 yr 4/3 SiLo Rocks; NCM C4.100 0-25 10 yr 4/2 SiLo NCM 25-35 10 yr 5/8 SiCILo NCM C5.01 0-20 10 yr 3/2 SiLo NCM C5.02 0-25 10 yr 3/2 SiLo NCM C5.02 0-25 10 yr 3/2 SiLo NCM C5.03 0-5 10 yr 3/2 SiLo NCM C5.04 0-18 10 yr 3/2 SiLo NCM C5.05 0-16 10 yr 3/2 SiLo NCM C5.05 0-16 10 yr 3/2 SiLo NCM C5.06 0-10 10 yr 3/2 SiLo NCM C5.07 0-19 10 yr 5/6 SiLo NCM C5.09 0-21 10 yr 3/2 SiLo NCM C5.09 0-21 1	C4.97				
26-36	04.00				
C4.99 0-30 10yr 4/3 SiLo Rocks; NCM C4.100 0-25 10yr 4/2 SiLo NCM C5.01 0-20 10yr 3/2 SiLo NCM C5.01 0-20 10yr 3/2 SiLo NCM C5.02 0-25 10yr 3/2 SiLo NCM C5.03 0-5 10yr 3/2 SiLo NCM C5.04 0-18 10yr 3/2 SiLo NCM C5.04 0-18 10yr 5/6 SiLo NCM C5.05 0-16 10yr 3/2 SiLo NCM C5.06 0-10 10yr 5/6 SiLo NCM C5.06 0-10 10yr 3/2 SiLo NCM C5.07 0-19 10yr 5/6 SiLo NCM C5.07 0-19 10yr 5/6 SiLo NCM C5.08 0-16 10yr 5/6 SiLo NCM C5.09 0-21 10yr 3/2 SiLo NCM C5.09 +2mN	C4.98				
C4.100 0-25 10yr 5/8 SiClLo NCM C5.01 0-20 10yr 3/2 SiLo NCM C5.01 0-20 10yr 3/2 SiLo NCM C5.02 0-25 10yr 3/2 SiLo NCM C5.03 0-5 10yr 3/2 SiLo NCM C5.04 0-18 10yr 3/2 SiLo NCM C5.05 0-16 10yr 3/2 SiLo NCM C5.05 0-16 10yr 3/2 SiLo NCM C5.06 0-10 10yr 3/2 SiLo NCM C5.07 0-19 10yr 3/2 SiLo NCM C5.08 0-16 10yr 3/2 SiLo NCM C5.09 0-21 10yr 5/6 SiLo NCM C5.09 +2mN 0-17 10yr 3/2 SiLo NCM C5.09 +2mW 0-20 10yr 3/2 SiLo NCM C5.09 +2mW 0-20 10yr 3/2 SiLo NCM C5.09 +2mW<	04.00				
25-35					
C5.01 0-20 10yr 3/2 SiLo NCM 20-30 10yr 5/6 SiLo NCM C5.02 0-25 10yr 3/2 SiLo NCM C5.03 0-5 10yr 3/2 SiLo NCM C5.04 0-18 10yr 3/2 SiLo NCM C5.04 18-28 10yr 5/6 SiLo NCM C5.05 0-16 10yr 3/2 SiLo NCM C5.05 0-16 10yr 3/2 SiLo NCM C5.06 0-10 10yr 3/2 SiLo NCM C5.07 0-19 10yr 5/6 SiLo NCM C5.07 0-19 10yr 5/6 SiLo NCM C5.08 0-16 10yr 3/2 SiLo NCM C5.09 0-21 10yr 3/2 SiLo NCM C5.09 +2mN 0-17 10yr 3/2 SiLo NCM C5.09 +2mW 0-20 10yr 5/6 SiLo NCM C5.09 +2mW 0-20	C4.100				
20-30	05.04				
C5.02 0-25 10yr 3/2 SiLo NCM 25-35 10yr 5/6 SiLo NCM C5.03 0-5 10yr 3/2 SiLo Rocks; NCM C5.04 0-18 10yr 3/2 SiLo NCM C5.05 0-16 10yr 3/2 SiLo NCM C5.05 0-16 10yr 3/2 SiLo NCM C5.06 0-10 10yr 3/2 SiLo NCM C5.06 0-10 10yr 3/2 SiLo NCM C5.07 0-19 10yr 3/2 SiLo NCM C5.08 0-16 10yr 3/2 SiLo NCM C5.08 0-16 10yr 3/2 SiLo NCM C5.09 0-21 10yr 3/2 SiLo NCM C5.09 +2mN 0-17 10yr 3/2 SiLo NCM C5.09 +2mW 0-20 10yr 3/2 SiLo NCM C5.09 +2mW 0-20 10yr 3/2 SiLo NCM C5.09 +2mW 0	C5.01				
25-35 10yr 5/6 SiLo NCM	05.00				
C5.03 0-5 10yr 3/2 SiLo Rocks; NCM C5.04 0-18 10yr 3/2 SiLo NCM 18-28 10yr 5/6 SiLo NCM C5.05 0-16 10yr 3/2 SiLo NCM C5.06 0-10 10yr 3/2 SiLo NCM C5.06 0-10 10yr 5/6 SiLo NCM C5.07 0-19 10yr 5/6 SiLo NCM C5.08 0-16 10yr 3/2 SiLo NCM C5.08 0-16 10yr 3/2 SiLo NCM C5.09 0-21 10yr 3/2 SiLo NCM C5.09 +2mN 0-17 10yr 3/2 SiLo NCM C5.09 +2mW 0-20 10yr 3/2 SiLo NCM C5.09 +2mW 0-20 10yr 3/2 SiLo NCM C5.09 +2mW 0-20 10yr 3/2 SiLo NCM	C5.02				
C5.04 0-18 10yr 3/2 SiLo NCM 18-28 10yr 5/6 SiLo NCM C5.05 0-16 10yr 3/2 SiLo NCM C5.06 16-30 10yr 5/6 SiLo NCM C5.06 0-10 10yr 3/2 SiLo NCM C5.07 10-19 10yr 5/6 SiLo NCM C5.07 0-19 10yr 3/2 SiLo NCM C5.08 0-16 10yr 3/2 SiLo NCM C5.08 0-16 10yr 3/2 SiLo NCM C5.09 0-21 10yr 3/2 SiLo NCM C5.09 +2mN 0-17 10yr 3/2 SiLo NCM C5.09 +2mW 0-20 10yr 3/2 SiLo NCM C5.09 +2mW 0-20 10yr 3/2 SiLo NCM C5.09 +2mW 0-20 10yr 3/2 SiLo NCM	25.00				
18-28					
C5.05 0-16 10yr 3/2 SiLo NCM C5.06 16-30 10yr 5/6 SiLo NCM C5.06 0-10 10yr 3/2 SiLo NCM C5.07 10-19 10yr 3/2 SiLo NCM C5.07 19-29 10yr 5/6 SiLo NCM C5.08 0-16 10yr 3/2 SiLo NCM C5.09 16-26 10yr 5/6 SiLo NCM C5.09 0-21 10yr 3/2 SiLo NCM C5.09 +2mN 0-17 10yr 3/2 SiLo NCM C5.09 +2mW 0-20 10yr 3/2 SiLo NCM C5.09 +2mW 0-20 10yr 5/6 SiLo NCM	C5.04				
16-30	05.05				
C5.06 0-10 10yr 3/2 SiLo NCM 10-20 10yr 5/6 SiLo NCM C5.07 0-19 10yr 3/2 SiLo NCM 19-29 10yr 5/6 SiLo NCM C5.08 0-16 10yr 3/2 SiLo NCM C5.09 16-26 10yr 5/6 SiLo NCM C5.09 0-21 10yr 3/2 SiLo NCM C5.09 +2mN 0-17 10yr 5/6 SiLo NCM C5.09 +2mW 0-20 10yr 3/2 SiLo NCM C5.09 +2mW 0-20 10yr 3/2 SiLo NCM C5.09 +2mW 0-20 10yr 3/2 SiLo NCM	C5.05				
10-20 10yr 5/6 SiLo NCM	25.04				
C5.07 0-19 10yr 3/2 SiLo NCM 19-29 10yr 5/6 SiLo NCM C5.08 0-16 10yr 3/2 SiLo NCM C5.09 0-21 10yr 3/2 SiLo 1 projectile point C5.09 + 2mN 0-17 10yr 5/6 SiLo NCM C5.09 + 2mN 0-17 10yr 3/2 SiLo NCM C5.09 + 2mW 0-20 10yr 3/2 SiLo NCM C5.09 + 2mW 0-20 10yr 3/2 SiLo NCM C5.09 + 2mW 0-20 10yr 5/6 SiLo NCM C5.09 + 2mW 0-20 10yr 5/6 SiLo NCM	C5.06				
19-29 10yr 5/6 SiLo NCM	25.07				
C5.08 0-16 10yr 3/2 SiLo NCM 16-26 10yr 5/6 SiLo NCM C5.09 0-21 10yr 3/2 SiLo 1 projectile point 21-31 10yr 5/6 SiLo NCM C5.09 +2mN 0-17 10yr 3/2 SiLo NCM 17-27 10yr 5/6 SiLo NCM C5.09 +2mW 0-20 10yr 3/2 SiLo NCM 20-35 10yr 5/6 SiLo NCM	C5.07				
16-26 10yr 5/6 SiLo NCM	25.00				
C5.09 0-21 10yr 3/2 SiLo 1 projectile point 21-31 10yr 5/6 SiLo NCM C5.09 +2mN 0-17 10yr 3/2 SiLo NCM 17-27 10yr 5/6 SiLo NCM C5.09 +2mW 0-20 10yr 3/2 SiLo NCM 20-35 10yr 5/6 SiLo NCM	C5.08				
21-31 10yr 5/6 SiLo NCM C5.09 +2mN 0-17 10yr 3/2 SiLo NCM 17-27 10yr 5/6 SiLo NCM C5.09 +2mW 0-20 10yr 3/2 SiLo NCM 20-35 10yr 5/6 SiLo NCM NCM C5.09 +2mW C5.09 +2mW 0-20 10yr 3/2 SiLo NCM C5.09 +2mW C5.09					
C5.09 +2mN 0-17 10yr 3/2 SiLo NCM 17-27 10yr 5/6 SiLo NCM C5.09 +2mW 0-20 10yr 3/2 SiLo NCM 20-35 10yr 5/6 SiLo NCM	C5.09				
17-27 10yr 5/6 SiLo NCM C5.09 +2mW 0-20 10yr 3/2 SiLo NCM 20-35 10yr 5/6 SiLo NCM					
C5.09 +2mW	C5.09 +2mN				
20-35 10yr 5/6 SiLo NCM					
	C5.09 +2mW				
C5.00 + 2mS					
CJ.U7 +ZIIID U-10 IUYI JIZ SILU INCIVI	C5.09 +2mS	0-18	10yr 3/2	SiLo	NCM

	10 20	10 vr 5/4	Cillo	INOM
CE OO Jame	18-28 0-13	10yr 5/6	SiLo SiLo	NCM NCM
C5.09 +2mE		10yr 3/2		NCM
CF 00 . 4m\//	13-23 0-17	10yr 5/6 10YR 3/2	SiLo SiLo	NCM
C5.09 +4mW				
OF 10	17-27	10YR 5/2	SiLo	NCM, stopped by rock
C5.10	0-20	10yr 3/2	SiLo	NCM
05.44	20-32	10yr 5/6	SiLo	NCM
C5.11	0-14	10yr 2/2	SiLo	NCM
25.10	14-27	10yr 5/6	SiLo	NCM
C5.12	0-9	10yr 3/3	SiLo	NCM
05.40	9-21	10yr 5/6	SiLo	NCM
C5.13	0-11	10yr 3/2	SiLo	NCM
05.4.4	11-21	10yr 5/6	SiLo	NCM
C5.14	0-15	10yr 3/2	SiLo	NCM
0.5.1.5	15-29	10yr 5/6	SiLo	NCM
C5.15	0-15	10yr 3/2	SiLo	NCM
	15-25	10yr 5/6	SiLo	NCM
C5.16	0-17	10yr 3/2	SiLo	NCM
	17-27	10yr 5/6	SiLo	NCM
C5.17	0-29	10yr 3/2	SiLo	Rocks; NCM
C5.18	0-17	10yr 3/2	SiLo	NCM
	17-27	10yr 5/6	SiLo	NCM
C5.19	0-21	10yr 3/2	Si	NCM
	21-31	10yr 5/6	SiLo	NCM
C5.20	0-12	10yr 3/2	Si	NCM
	12-29	10yr 5/6	SiLo	NCM
C5.21	0-17	10yr 5/2	SiLo	NCM
	17-27	10yr 5/6	SaLo	NCM
C5.22	0-13	10yr 5/2	SiLo	NCM
	13-20	10yr 5/6	SaLo	Roots; NCM
C5.23	0-14	10yr 5/2	SiLo	NCM
	14-24	10yr 5/6	SaLo	NCM
C5.24	0-15	10yr 6/2	SiLo	NCM
	15-25	10yr 5/2	SaLo	NCM
C5.25	0-25	10yr 6/2	SiLo	NCM
	25-35	10yr 5/6	SaLo	NCM
C5.26	0-16	10ýr 5/2	SiLo	NCM
	16-26	10ýr 5/6	SaLo	NCM
C5.27	0-12	10yr 5/2	SiLo	NCM
	12-25	10ýr 5/6	SaLo	NCM
C5.28	0-12	10yr 6/2	SiLo	NCM
	12-26	10yr 5/6	SaLo	NCM
C5.29	0-12	10yr 6/2	SiLo	NCM
	12-22	10yr 5/6	SaLo	NCM
C5.30	0-15	10yr 6/2	SiLo	NCM
	15-25	10yr 5/6	SaLo	NCM
C5.31	0-10	10yr 5/2	SiLo	NCM
23.3.	10-23	10yr 5/6	SaLo	NCM
C5.32	0-14	10yr 7/1	SiLo	NCM
20.02	14-24	10yr 5/6	SaLo	NCM
C5.33	0-15	10yr 5/2	SiLo	NCM
33.00	15-25	10yr 5/6	SaLo	NCM
C5.34	0-10	10yr 7/1	SiLo	NCM
00.01	10-25	10yr 5/6	SaLo	NCM
C5.35	0-7	10yr 5/2	SiLo	Rocks; NCM
C5.36	0-7	10yr 7/1	SiLo	NCM
00.00	15-25	10yr 7/1	SaLo	NCM
C5.37	0-19	10yr 7/1	SiL0	NCM
C0.01	U-17	TUYL //T	SILU	INOIN

	Lina	Lia =u	In .	Tuo.
	19-29	10yr 5/6	SaLo	NCM
C5.38	0-18	10yr 6/2	SiLo	NCM
	18-28	10yr 5/6	SaLo	NCM
C5.39	0-19	10yr 6/2	SiLo	NCM
	19-29	10yr 5/6	SaLo	NCM
C5.40	0-13	10yr 6/2	SiLo	NCM
	13-25	10yr 6/6	SaLo	NCM
C5.41	0-5	10yr 3/2	SiLo	NCM
	5-15	10yr 5/6	SiLo	NCM
C5.42	0-12	10yr 3/2	SiLo	NCM
	12-22	10ýr 5/6	SiLo	NCM
C5.43	0-15	10yr 3/2	SiLo	Rocks; NCM
C5.44	0-10	10yr 3/2	SiLo	NCM
	10-20	10yr 5/6	SiLo	NCM
C5.45	0-18	10yr 3/2	SiLo	NCM
00.10	18-28	10yr 5/6	SiLo	NCM
C5.46	0-15	10yr 3/2	SiLo	NCM
03.40	15-25	10yr 5/6	SiLo	NCM
C5.47	0-13	10yr 3/2	SiLo	NCM
UJ.#1	13-27	10yr 5/6	SiL0	NCM
C5.48	0-18	10yr 3/2	SiL0	NCM
C5.40	18-28	10yr 5/6	SiL0	NCM
CE 40				
C5.49	0-12	10yr 3/2	SiLo	NCM NCM
OF F0	12-25	10yr 5/6	SiLo	NCM
C5.50	0-10	10yr 3/2	SiLo	NCM
05.54	10-23	10yr 5/6	SiLo	NCM
C5.51	0-13	10yr 3/2	SiLo	NCM
	13-26	10yr 5/6	SiLo	NCM
C5.52	0-10	10yr 3/2	SiLo	NCM
	10-21	10yr 5/6	SiLo	NCM
C5.53	0-9	10yr 3/2	SiLo	NCM
	9-20	10yr 5/6	SiLo	NCM
C5.54	0-23	10yr 4/2	SiLo	NCM
	23-33	10yr 5/6	SiLo	NCM
C5.55	0-21	10yr 4/2	SiLo	NCM
	21-31	10yr 5/6	SiLo	NCM
C5.56	0-15	10yr 4/2	SiLo	NCM
	15-25	10yr 5/6	SiLo	NCM
C5.57	0-20	10yr 4/2	SiLo	NCM
	20-30	10yr 5/6	SiLo	NCM
C5.58	0-19	10yr 4/2	SiLo	NCM
	19-29	10ýr 5/6	SiLo	NCM
C5.59	0-17	10yr 4/2	SiLo	NCM
	17-27	10yr 5/6	SiLo	NCM
C5.60	0-20	10yr 4/2	SiLo	NCM
	20-30	10yr 5/6	SiLo	NCM
C5.61	0-12	10yr 3/2	SiLo	NCM
	12-23	10yr 5/6	SiLo	NCM
C5.62	0-10	10yr 3/2	SiLo	NCM
23.02	10-25	10yr 5/6	SiLo	NCM
C5.63	0-12	10yr 3/2	SiLo	NCM
20.00	12-23	10yr 5/6	SiLo	NCM
C5.64	0-14	10yr 5/2	SiLo	NCM
OJ.UT	14-26	10yr 5/6	SiLo	NCM
C5.65	0-14	10yr 5/2	SiLo	NCM
00.00	14-25	10yr 5/6	SiL0	NCM
C5.66	0-13	10yr 5/2	SiL0	NCM
J.00				NCM
<u> </u>	13-25	10yr 5/6	SiLo	INCIVI

C5.67	0-13	10yr 5/2	SiLo	NCM
	13-23	10yr 5/6	SiLo	NCM
C5.68	0-12	10yr 5/2	SiLo	NCM
	12-23	10yr 5/6	SiLo	NCM
C5.69	0-10	10yr 5/2	SiLo	NCM
	10-20	10yr 5/6	SiLo	NCM
C5.70	0-14	10yr 5/2	SiLo	NCM
	14-24	10yr 5/6	SiLo	NCM
C5.71	0-21	10yr 4/2	SiLo	NCM
	21-31	10yr 5/6	SiLo	NCM
C5.72	0-16	10yr 4/2	SiLo	NCM
	16-26	10yr 5/6	SiLo	NCM
C5.73	0-18	10yr 3/2	SiLo	NCM
	18-30	10yr 5/6	SiLo	NCM
C5.74	0-20	10yr 4/2	SiLo	Rocks; NCM
C5.75	0-17	10yr 4/2	SiLo	NCM
00.70	17-27	10yr 5/6	SiLo	NCM
C5.76	0-13	10yr 3/2	SiLo	NCM
00.70	13-23	10yr 5/6	SiLo	NCM
C5.77	0-18	10yr 4/2	SiLo	NCM
C3.11	18-28	10yr 5/6	SiLo	NCM
C5.78	0-8	10yr 3/2	SiLo	NCM
C5.70	8-19	10yr 5/6	SiLo	NCM
C5.79	0-19	10yr 3/2	SiLo	NCM
C3.79	18-30		SiLo	NCM
CE 00	0-17	10yr 5/6	SiLo	NCM
C5.80		10yr 4/2	SIL0	NCM
C/ 01	17-20	10yr 5/6	SiLo SiLo	
C6.01	0-26	10YR 3/3		6 white earthenware, 1 blueflow, 1 clear bottleglass
C6.02	0-12	10YR 3/2	SiLo	NCM
	12-24	10YR 4/3	SiCI	NCM
C6.03	0-34	10YR 3/3	SiLo	2 window glass
C6.04	0-14	10YR 3/2	SiLo	NCM
	14-26	10YR 4/3	SiCI	NCM
C6.05	0-21	10YR 3/3	SiLo	NCM
C6.06	0-17	10YR 3/3	SiLo	NCM
	17-32	10YR 5/2	SiLo	1 white earthenware
	32-33	Yellow	Rock	NCM, gravelly
C6.07	0-14	10YR 3/2	SiLo	2 brick fragments
	14-28	10YR 4/3	SiCI	5 glass fragments
C6.08	0-13	10YR 3/3	SiLo	NCM
00.00	13-27	10YR 5/2	SiLo	1 window glass
	27-30	Yellow	SiLo	NCM
C6.09	0-20	10YR 3/2	SiLo	NCM
C0.09	0-20	10YR 3/2 10YR 3/3 MOTT	JILU	INCINI
1	20.22		Silo	NCM
Γ1 O1	20-32	5/4	SiLo	NCM NCM
E1.01	0-42	10yr 4/4	SiCILo	NCM NCM
F1.00	42-52	10yr 6/4	SiCILo	NCM
E1.02	0-25	10yr 4/4	SiCILo	NCM
F1.00	25-35	10yr 6/4	SiCILo	NCM NCM
E1.03	0-22	10yr 4/4	SiCILo	NCM
E1.04	22-32	10yr 6/4	SiCILo	NCM
E1.04	0-26	10yr 4/3	SiCILo	NCM
= - 05	26-36	10yr 6/4	SiCILo	NCM
E1.05	0-21	10yr 4/3	SiCILo	NCM
	21-31	10yr 6/4	SiCILo	NCM
E1.06	0-16	10yr 4/3	SiCILo	NCM
	16-26	10yr 6/4	SiCILo	NCM
E1.07	0-24	10yr 4/3	SiCILo	NCM

	24.24	10. 15 / //	CICIL	NCM
F1.00	24-34	10yr 6/4	SiCILo	NCM
E1.08	0-23	10yr 4/3	SiCILo	NCM
F4.00	23-33	10yr 6/4	SiCILo	NCM
E1.09	0-21	10yr 4/3	SiCILo	NCM
E1.10	21-31	10yr 5/3	SiCILo	NCM
E1.10	0-23	10yr 4/3	SiCILo	NCM
	23-33	10yr 5/3	SiCILo	NCM
E1.11	0-34	10yr 4/3	SiLo	NCM
	34-44	10yr 5/8	SiLo	NCM
E1.12	0-39	10yr 4/3	SiLo	NCM
	39-40	10yr 5/8	SiLo	Water; NCM
E1.13	0-39	10yr 4/3	SiLo	NCM
	39-49	10yr 5/8	SiLo	Water; NCM
E1.14	0-36	10yr 4/3	SiLo	Water; NCM
E1.15	0-32	10yr 4/3	SILO	Water; NCM
E1.16	0-34	10yr 4/3	SiLo	Water; NCM
E1.17	0-32	10yr 4/3	SILO	NCM
	32-42	10yr 5/6	SILO	NCM
E1.18	0-36	10yr 4/3	SILO	NCM
E1.19	0-32	10yr 4/3	SiLo	Water; NCM
E1.20	0-30	10yr 4/3	SiLo	NCM
E1.21	0-35	10yr 3/2	SiLo	NCM
	35-45	10yr 6/8	SiLo	NCM
E1.22	0-30	10yr 3/2	SiLo	NCM
	30-40	10yr 6/8	SiLo	NCM
E1.23	0-26	10yr 3/2	SiLo	NCM
	26-36	10yr 6/8	SiLo	NCM
E1.24	0-23	10yr 3/2	SiLo	NCM
	23-33	10yr 6/8	SiLo	NCM
E1.25	0-30	10yr 3/2	SiLo	NCM
	30-35	10yr 6/8	SiLo	Water; NCM
E1.26	0-30	10yr 3/2	SiLo	Water; NCM
E1.27	0-30	10yr 3/2	SiLo	NCM
	30-40	10yr 6/8	SiLo	NCM
E1.28	0-31	10yr 3/2	SiLo	NCM
	31-34	10yr 6/8	SiLo	Water; NCM
E1.29	0-29	10yr 3/2	SiLo	NCM
	29-39	10yr 6/8	SiLo	NCM
E1.30	0-28	10yr 3/2	SiLo	NCM
	28-38	10yr 6/8	SiLo	NCM
E1.31	0-22	10yr 4/3	SiLo	NCM
	22-32	10yr 4/2	SiLo	NCM
E1.32	0-32	10yr 4/3	SiLo	NCM
	32-42	10yr 4/2	SiLo	NCM
E1.33	0-28	10yr 4/3	SiLo	NCM
	28-38	10yr 4/2	SiLo	NCM
E1.34	0-30	10yr 4/3	SiLo	NCM
	30-40	10yr 4/2	SiLo	NCM
E1.35	0-28	10yr 4/3	SiLo	NCM
	28-38	10yr 4/2	SiLo	NCM
E1.36	0-30	10yr 4/3	SiLo	NCM
	30-40	10yr 4/2	SiLo	NCM
E1.37	0-28	10yr 4/3	SiLo	NCM
	28-38	10yr 4/2	SiLo	NCM
E1.38	0-27	10yr 4/3	SiLo	NCM
	27-37	10yr 4/2	SiLo	NCM
E1.39	0-34	10yr 4/3	SiLo	NCM
	34-44	10yr 4/2	SiLo	NCM

		•		
E1.40	0-32	10yr 4/3	SiLo	NCM
	32-42	10yr 4/2	SiLo	NCM
E1.41	0-32	10yr 5/2	SiCL	Water; NCM
E1.42	0-36	10yr 5/2	SiCL	Water; NCM
E1.43	0-35	10yr 5/2	SiCL	Water; NCM
E1.44	0-36	10yr 5/2	SiCL	Water; NCM
E1.45	0-35	10yr 5/2	SiCL	Water; NCM
E1.46	0-33	10yr 5/2	SiCL	NCM
	33-40	10yr 5/3	SiCL	Water; NCM
E1.47	0-34	10yr 5/2	SiCL	Water; NCM
E1.48	0-36	10yr 5/2	SiCL	Water; NCM
E1.49	0-33	10yr 5/2	SiCL	Water; NCM
E1.50	0-30	10yr 5/2	SiCL	NCM
L1.30	30-37	10yr 5/3	SiCL	Water; NCM
E1.51	0-28	10yr 4/4	SiLo	Water; NCM
E1.52	0-20	10yr 4/4	SiL0	Water; NCM
	0-34		SIIO	
E1.53		10yr 4/4		Water; NCM
E1.54	0-36	10yr 4/4	SiLo	NCM
E4	36-46	10yr 8/1	SiCLLo	NCM
E1.55	0-34	10yr 4/4	SiLo	Water; NCM
E1.56	0-34	10yr 4/4	SiLo	Water; NCM
E1.57	0-36	10yr 4/4	SiLo	NCM
	36-38	10yr 5/8	SiCILo	Water; NCM
E1.58	0-30	10yr 4/4	SiLo	Water; NCM
E1.59	0-30	10yr 4/4	SiLo	Water; NCM
E1.60	0-30	10yr 4/4	SiLo	Water; NCM
E1.61	0-29	10yr 4/4	SiCILo	NCM
	29-39	10yr 6/3	SiCILo	NCM
E1.62	0-26	10yr 4/3	SiCILo	NCM
	26-36	10yr 6/3	SiCILo	NCM
E1.63	0-28	10yr 4/3	SiCILo	NCM
	28-38	10yr 6/3	SiCILo	NCM
E1.64	0-16	10yr 4/4	SiCILo	NCM
	16-26	10yr 5/3	SiCILo	NCM
E1.65	0-13	10yr 4/3	SiCILo	NCM
	13-23	10yr 5/2	SiCILo	NCM
E1.66	0-16	10yr 4/3	SiCILo	Water; NCM
E1.67	0-19	10yr 4/3	SiCILo	NCM
21107	19-29	10yr 6/3	SiCILo	NCM
E1.68	0-27	10yr 4/3	SiCILo	NCM
L 1.00	27-37	10yr 6/3	SiCILo	NCM
E1.69	0-25	10yr 4/4	SiCILo	NCM
_ 1.0 /	25-35	10yr 6/3	SiCILO	NCM
E1.70	0-29	10yr 4/4	SiCILO	Water; NCM
E1.71	0-40	10yr 3/2	SiLo	Water; NCM
E1.72	0-40	10yr 3/2	SiLo	NCM
L1.12	35-45	10yr 5/2 10yr 6/8	SiL0	NCM
E1.73	0-36	10yr 3/2	SiLo	NCM
L1./J	36-46	10yr 5/2 10yr 6/8	SiL0	NCM
E1.74	0-26	10yr 3/2	SiL0	NCM
L1./4	26-36		SiL0	NCM
Г1 7Е		10yr 6/8		
E1.75	0-30	10yr 3/2	SiLo	NCM NCM
Г1 7/	30-40	10yr 6/8	SiLo	NCM Water NCM
E1.76	0-20	10yr 4/2	SiLo	Water; NCM
E1.77	0-23	10yr 4/2	SiLo	NCM
E1.70	23-33	10yr 6/8	SiLo	NCM
E1.78	0-20	10yr 4/2	SiLo	Water; NCM
E1.79	0-25	10yr 4/2	SiLo	Water; NCM

E1.80	0-30	10yr 4/2	SiLo	NCM
L1.00	30-40	10yr 4/2	SILO	NCM
E1.81	0-38	10yr 4/4	SiLo	NCM
L1.01	38-45	10yr 4/4 10yr 6/4	SiCILo	Water; NCM
E1.82	0-34	10yr 4/4	SILO	Water; NCM
E1.83	0-34	10yr 4/4	SiLo	Water; NCM
E1.84	0-32	10yr 4/4	SiLo	Water; NCM
E1.85	0-15	10yr 4/4	SiLo	NCM
L1.00	36-40	10yr 4/4 10yr 8/1	SiCILo	Water; NCM
E1.86	0-34	10yr 4/4	SiLo	Water; NCM
E1.87	0-34	10yr 4/4	SiL0	Water; NCM
E1.88	0-30	10yr 4/4	SiL0	NCM
□1.00	35-40	10yr 4/4 10yr 8/1	SiCILO	Water; NCM
E1.89	0-35	10yr 4/4	SiL0	Water; NCM
E1.90	0-30	10yr 4/4	SiL0	Water; NCM
E1.90	0-30	10yr 4/4 10yr 4/3	SiL0	NCM
E1.91				
F1.00	30-40	10yr 4/2	SiLo	NCM
E1.92	0-31	10yr 4/3 10yr 4/2	SiLo	NCM
F1.00	31-41		SiLo	NCM
E1.93	0-28	10yr 4/3	SiLo	NCM NCM
T1 04	28-38	10yr 4/2	SiLo	NCM
E1.94	0-24	10yr 4/3	SiLo	NCM
F1.0F	24-34	10yr 4/2	SiLo	NCM
E1.95	0-20	10yr 4/3	SiLo	NCM
E1.0/	20-30	10yr 4/2	SiLo	NCM
E1.96	0-28	10yr 4/3	SiLo	NCM
E4.07	28-38	10yr 4/2	SiLo	NCM
E1.97	0-34	10yr 4/3	SiLo	NCM
E	34-44	10yr 4/2	SiLo	NCM
E1.98	0-25	10yr 4/3	SiLo	NCM
E4.00	25-35	10yr 4/2	SiLo	NCM
E1.99	0-28	10yr 4/3	SiLo	NCM
E1.100	28-38	10yr 4/2	SiLo	NCM
E1.100	0-29	10yr 4/3	SiLo	NCM
= 1 101	29-39	10yr 4/2	SiLo	NCM
E1.101	0-28	10yr 4/3	SiLo	NCM
	28-33	10yr 5/6	SiLo	Water; NCM
E1.102	0-35	10yr 4/3	SiLo	Water; NCM
E1.103	0-28	10yr 4/3	SILO	NCM
	28-36	10yr 5/6	SiLoCL	Water; NCM
E1.104	0-26	10yr 4/3	SILO	NCM
	26-32	10yr 5/6	SiLoCL	Water; NCM
E1.105	0-26	10yr 4/3	SILO	NCM
	26-33	10yr 5/6	SiLoCL	Water; NCM
E1.106	0-27	10yr 4/3	SILo	Water; NCM
E1.107	0-30	10yr 4/3	SiLoCL	Water; NCM
	30-33	10yr 5/6	SILo	Water; NCM
E1.108	0-32	10yr 4/3	SiLo	Water; NCM
E1.109	0-25	10yr 4/3	SILo	Water; NCM
E1.110	0-29	10yr 4/3	SILO	Water; NCM
E1.111	0-39	10yr 5/2	SiCL	Water; NCM
E1.112	0-48	10yr 5/2	SICL	Water; NCM
E1.113	0-30	10yr 5/2	SICL	NCM
	30-40	10yr 5/3	CI	NCM
E1.114	0-36	10yr 6/2	SICL	Water; NCM
E1.115	0-28	10yr 5/2	SiCL	Water; NCM
E1.116	0-33	10yr 5/2	SICL	Water; NCM
E1.117	0-36	10yr 5/2	SiCL	Water; NCM

	T	T	Taxas	T
E1.118	0-28	10yr 5/2	SICL	Water; NCM
E1.119	0-34	10yr 5/2	SICL	Water; NCM
E1.120	0-39	10yr 5/2	SiCL	Water; NCM
E2.01	0-1	10yr 2/1	Lo	NCM
	1-30	10yr 5/4	SiLo	NCM
E2.02	0-1	10yr 2/1	Lo	NCM
	1-30	10yr 5/3	SiLo	NCM
E2.03	0-1	10yr 2/1	LO	NCM
	1-30	10yr 5/4	SiLo	NCM
E2.04	0-7	10yr 2/1	SiLo	NCM
	7-17	2.5y 5/4	SICLLo	NCM
E2.05	0-8	10yr 2/1	SiLO	NCM
L2.00	8-20	2.5y 5/4	SICLLo	NCM
E2.06	0-8	10yr 2/1	SiLO	NCM
LZ.00	8-18	2.5y 5/4	SICLLo	NCM
E2.07	0-10	10yr 2/1	SiLO	NCM
LZ.U1	12-22	2.5y 5/4	SICLLo	NCM
E2.08	0-10	10yr 2/1	SiLO	NCM
EZ.U0	10-20		SICLLO	NCM
F2.00		2.5y 5/4		
E2.09	0-14	10yr 2/1	SiLO	NCM
F0 10	14-24	2.5y 5/4	SICLLo	NCM
E2.10	0-25	10yr 2/1	SiLO	NCM
E0.44	25-35	2.5y 5/4	SICLLo	NCM
E2.11	0-30	10yr 3/4	SiCILo	Disturbed (road); NCM
E2.12	0-30	2.5y 5/4	SiLO	NCM
E2.13	0-17	10yr 2/1	SiLo	NCM
	17-25	10yr 5/8	SiLO	Water; NCM
E2.14	0-12	10yr 2/1	SiLo	NCM
	12-26	10yr 5/8	SiLo	NCM
E2.15	0-12	10yr 2/1	SiLo	NCM
	0-24	10yr 5/8	SiLo	NCM
E2.16	0-14	10yr 2/1	SiLo	NCM
	14-24	10yr 5/8	SiLo	NCM
E2.17	0-8	10yr 2/1	SiLo	NCM
	8-20	10yr 5/8	SiLo	NCM
E2.18	0-10	10yr 2/1	SiLo	NCM
	10-20	10yr 5/8	SiLo	NCM
E2.19	0-12	10yr 2/1	SiLo	NCM
	12-25	10yr 5/8	SiLo	NCM
E2.20	0-8	10ýr 2/1	SiLo	NCM
	8-21	10yr 5/8	SiLo	NCM
E2.21	0-10	10yr 2/1	SiLo	NCM
	10-20	10yr 5/8	SiLo	NCM
E2.22	0-10	10yr 2/1	SiLo	NCM
	10-15	10yr 4/2	SiLoCl	Disturbed (road); NCM
E2.23	0-9	10yr 4/2	SiLo	NCM
	9-15	10yr 2/2	SiLo	NCM
	15-25	10yr 5/4	SiLoCl	NCM
E2.24	0-12	10yr 2/1	SiLo	NCM
	12-30	10yr 5/4	SiLo	NCM
	30-32	10yr 5/6	SiLoCl	NCM
E2.25	0-14	10yr 3/0	SiLo	NCM
	14-24	10yr 5/8	SiLo	NCM
E2.26	0-16	10yr 2/2	SiLo	NCM
LZ.ZU	16-30	10yr 5/8	SiLo	NCM
E2.27	0-16	10yr 3/0	SiLo	NCM
L	16-28	10yr 5/8	SiLo	NCM
E2.28	0-14	10yr 3/8	SiLo	NCM
LZ.ZÜ	U-14	1091 Z/Z	JILU	INOIN

	14.20	10 vr E /0	Cilo	NCM
F2 20	14-30	10yr 5/8	SiLo	NCM NCM
E2.29	0-20	10yr 2/2	SiLo	NCM
F2 20	20-34	10yr 5/8	SiLo	NCM
E2.30	0-15	10yr 2/2	SiLo	NCM
E0.04	15-25	10yr 5/8	SiLo	NCM
E2.31	0-15	10yr 2/2	SiLo	NCM
	15-25	10yr 5/8	SiLo	NCM
E2.32	0-20	10yr 2/2	SiLo	NCM
	20-30	10yr 5/8	SiLo	NCM
E2.33	0-24	10yr 2/2	SiLo	Roots; NCM
E2.34	0-10	10yr 3/2	SiLo	Disturbed (road); NCM
E2.35	0-22	10yr 2/2	SILo	NCM
	22-34	10yr 5/8	SILo	NCM
E2.36	0-20	10yr 2/2	SILo	NCM
	20-30	10yr 5/8	SiLo	NCM
E3.01	0-28	2.5y 5/4	SiLo	NCM
	28-38	2.5y 6/3	SiCILo	NCM
E3.02	0-28	2.5y 5/4	SiLo	NCM
	28-38	2.5y 6/3	SiCILo	NCM
E3.03	0-1	2.5y 5/4	SiLo	NCM
	1-30	2.5y 5/4	SiCILo	NCM
E3.04	0-26	2.5y 5/4	SiLo	Rocks; NCM
E3.05	0-1	2.5y 5/4	SiLo	NCM
	1-30	2.5y 6/3	SiCILo	NCM
E3.06	0-27	2.5y 5/4	SiLo	NCM
	27-37	2.5y 6/3	SiCILo	NCM
E3.07	0-28	2.5y 5/4	SiLo	NCM
	28-38	2.5Y 6/3	SiCILo	NCM
E3.08	0-26	2.5y 5/4	SiLo	NCM
	26-36	2.5y 6/3	SiCILo	NCM
E3.09	0-28	2.5y 5/4	SiLo	NCM
	28-38	2.5y 6/3	SiCILo	NCM
E3.10	0-28	2.5y 5/4	SiLo	NCM
	28-38	2.5y 6/3	SiCILo	NCM
E3.11	0-10	2.5y 5/4	SiLo	Roots; NCM
E3.12	0-9	2.5y 5/4	SiLo	NCM
	9-20	2.5y 6/3	SiCILo	NCM
E3.13	0-7	10yr 3/2	SiLo	NCM
	7-22	10yr 5/4	SiLoCl	NCM
E3.14	0-6	10yr 3/2	SiLo	NCM
	6-19	10yr 5/4	SiLoCl	NCM
E3.15	0-8	10yr 3/2	SiLo	NCM
	8-22	10yr 5/4	SiLoCl	NCM
E3.16	0-6	10yr 3/2	SiLo	NCM
	6-22	10yr 5/4	SiLoCl	NCM
E3.17	0-4	10yr 3/2	SiLo	NCM
	4-16	10yr 5/4	SiLoCl	NCM
E3.18	0-3	10yr 3/2	SiLo	NCM
	3-13	10yr 5/4	SiLoCl	NCM
E3.19	0-6	10yr 3/2	SiLo	NCM
	6-21	10yr 5/4	SiLoCl	NCM
E3.20	0-11	10yr 3/2	SiLo	NCM
	11-24	10yr 5/4	SiLoCl	NCM
E3.21	0-6	10yr 3/4	SiLo	NCM
	6-22	10yr 5/4	SiLoCl	NCM
E3.22	0-6	10yr 3/4	SiLo	NCM
	6-18	10yr 5/2	SiLoCl	NCM
E3.23	0-5	10yr 3/4	SiLo	NCM
LU.LU	U J	10 11 012	UILU	I V OIVI

	5-22	10vr 5/4	SiLoCl	NCM
E3.24	0-6	10yr 5/4 10yr 3/2	SiLoCi SiLo	NCM
E3.24	6-18		SiLoCl	NCM
E3.25	0-18	10yr 5/4		NCM
E3.25	5-25	10yr 2/2	SiLo	NCM
F2 24		10yr 5/8	SiLo SiLo	NCM
E3.26	0-6 6-21	10yr 2/2	SiL0	NCM
F2 27	0-21	10yr 5/8	SiLo	
E3.27	12-22	10yr 2/2 10yr 5/8	SiLo	NCM NCM
E3.28	0-11	10yr 3/8	SiL0	NCM
E3.28	11-22	10yr 5/8	SiLo	NCM
E3.29	0-9	10yr 3/8	SiLo	NCM
E3.29	9-19	10yr 5/8	SiLo	NCM
E3.30	0-10		SiLo	NCM
E3.30	10-20	10yr 2/2	SiCILO	NCM
E3.31	0-11	2.5y 5/3 10yr 2/2	SiLo	NCM
E3.31	11-22		SiLo	NCM
E3.32	0-12	10yr 5/8 10yr 2/2	SiLo	NCM
E3.32	12-22		SiLo	NCM
L2 22		10yr 5/8		
E3.33	0-10 10-16	10yr 3/3	SiLo SiLo	NCM Roots; NCM
E3.34		2.5y 5/3 10yr 2/2	SiLo	NCM
E3.34	0-10 10-22		SiLo	NCM
E3.35	0-13	10yr 5/8 10yr 2/2	SiLo	NCM
E3.30			SiLo	NCM
F2 24	13-23 0-12	10yr 5/8	SiL0	NCM
E3.36	12-24	10yr 2/2	SiLo	NCM
E / O1		10yr 5/8	SiLo	NCM
E4.01	0-28 28-38	10yr 4/4 10yr 5/2	SiL0	NCM
E4.02	0-25		SiLo	NCM
E4.U2	25-35	10yr 4/4 10yr 5/2	SiL0	NCM
E4.03	0-22	10yr 3/2	SiLo	NCM
E4.U3	22-32	10yr 4/4 10yr 5/2	SiLo	NCM
E4.04	0-33	10yr 3/2	SiLo	Rocks; NCM
E4.05	0-33	10yr 4/4	SiLo	NCM
L4.00	19-29	10yr 4/4 10yr 5/6	SiLo	NCM
E4.06	0-28	10yr 4/4	SiLo	NCM
L4.00	28-38	10yr 5/6	SiLo	NCM
E4.07	0-20	10yr 4/4	SiLo	NCM
L4.07	20-24	10yr 4/4 10yr 2/1	SiLo	NCM
	24-28	7.5yr 4/6	SiLo	NCM
	28-39	10yr 4/4	SiL0	NCM
	39-50	10yr 4/4 10yr 5/6	SiLo	NCM
E4.08	0-13	10yr 3/6	SiLo	NCM
L7.00	13-26	10yr 4/4 10yr 5/6	SiLo	NCM
E4.09	0-15	10yr 4/4	SiLo	NCM
L4.U7	15-25	10yr 5/6	SiLo	NCM
E4.10	0-19	10yr 4/4	SiLo	NCM
L7.10	19-29	10yr 4/4	SiLo	NCM
E4.11	0-21	10yr 3/2	SiLo	NCM
LT.	21-31	10yr 6/8	SICLLo	NCM
E4.12	0-21	10yr 3/2	SiLo	NCM
LT. 12	21-31	10yr 5/2	SiLo	NCM
E4.13	0-26	10yr 3/2	SiLo	NCM
L 1.10	26-36	10yr 6/8	SiLo	NCM
E4.14	0-30	10yr 3/2	SiLo	NCM
느ㅋ. 1학	30-40	10yr 6/8	SiLo	NCM
E4.15	0-27	10yr 3/2	SiLo	NCM
L4.10	U-Z1	10 YI 3/2	JILU	I V V I V I

	27-37	10vr 6/0	SiLo	NCM
E4.16	0-30	10yr 6/8 10yr 3/2	SiLo	NCM
£4.10	30-40		SiLo	NCM
E4.17	0-29	10yr 6/8 10yr 3/2	SiLo	NCM
E4.17	29-39		SiLo	NCM
E4.18	0-30	10yr 6/8	SiLo	NCM
E4.18		10yr 3/2		
Γ/ 10	30-40	10yr 6/8	SICLLO	NCM NCM
E4.19	0-24 24-34	10yr 3/2	SiLo SiLo	NCM NCM
E4.20	0-30	10yr 6/8 10yr 3/2	SiLo	NCM
E4.20	30-40	10yr 5/2 10yr 6/8	SiLo	NCM
E4.21	0-19	10yr 6/8	SaCILo	NCM
Ľ4.∠I	19-29	10yr 4/3	SaCILo	NCM
E4.22	0-28	10yr 4/3	SaCILo	NCM
C4.ZZ	28-38	10yr 4/3	Sacilo	NCM
E4.23	0-26	10yr 3/4	SaCILo	NCM
E4.23	26-30	10yr 5/3	SaCILo	Rocks; NCM
E4.24	0-16	10yr 3/3	Sacilo	NCM
□4.∠4	16-20	10yr 5/3	SaCILo	Rocks; NCM
E4.25	0-31		SaCILo	NCM
E4.20	31-41	10yr 3/2 10yr 4/2	Sacilo	NCM
E4.26	0-33	10yr 4/2	SaCILo	NCM
L4.20	33-34	10yr 5/3	SaCILo	NCM
E4.27	0-24	10yr 3/2	Sacilo	NCM
L4.Z1	24-34	10yr 5/2	SaCILo	NCM
E4.28	0-22	10yr 3/2	SaCILo	NCM
L4.20	22-32	10yr 5/2	SaCILo	NCM
E4.29	0-23	10yr 3/2	SaCILo	NCM
L4.29	23-33	10yr 5/3	SaCILo	NCM
E4.30	0-21	10yr 3/3	SaCILo	NCM
L4.30	21-31	10yr 5/3	SaCILo	NCM
E4.31	0-28	10yr 4/4	SiLo	NCM
L4.31	28-38	10yr 5/5	SiCILo	NCM
E4.32	0-26	10yr 4/4	SiLo	NCM
L4.JZ	26-36	10yr 5/5	SiCILo	NCM
E4.33	0-30	10yr 4/4	SiLo	NCM
L4.33	30-40	10yr 5/8	SiCILo	NCM
E4.34	0-31	10yr 4/4	SiLo	NCM
L4.J4	31-41	10yr 5/8	SiCILo	NCM
E4.35	0-34	10yr 4/4	SiLo	NCM
LT.00	34-44	10yr 5/4	SiCILo	NCM
E4.36	0-32	10yr 4/4	SiLo	NCM
_ 1.00	32-42	10yr 5/4	SiCILo	NCM
E4.37	0-30	10yr 4/3	SiLo	NCM
E4.38	0-24	10yr 4/4	SiLo	NCM
_ 1.00	24-34	10yr 5/4	SiCILo	NCM
E4.39	0-24	10yr 4/4	SiLo	NCM
L 1.0 /	24-34	10yr 4/4	SiCILo	NCM
E4.40	0-26	10yr 4/4	SiLo	NCM
L 1. 10	26-36	10yr 8/1	SiCILo	NCM
E4.41	0-19	10yr 4/4	SiLo	NCM
	19-29	10yr 5/4	SiLo	NCM
E4.42	0-19	10yr 4/4	SiLo	NCM
L 1, 12	19-29	10yr 5/4	SiLo	NCM
E4.43	0-20	10yr 4/4	SiLo	NCM
_ 1. 10	20-30	10yr 5/4	SiLo	NCM
E4.44	0-19	10yr 4/4	SiLo	NCM
	19-29	10yr 5/4	SiLo	NCM
	1/ //	10 11 017	OILU	11.00

2-35	E4.46	0-25	10yr 4/4	SiLo	NCM
E.4.47 0.22 10yr 44 SILO NCM 2.2-32 10yr 44 SILO NCM E.4.48 0.26 10yr 63 SILO NCM 2.4.49 0.30 10yr 64 SILO NCM E.4.49 0.30 10yr 64 SILO NCM E.4.50 0.24 10yr 64 SILO NCM E.4.50 0.24 10yr 64 SILO NCM E.4.50 0.24 10yr 64 SILO NCM E.4.51 0.31 10yr 44 SILO NCM E.4.52 0.33 10yr 43 SILO NCM E.4.55 0.33 10yr 43 SILO NCM E.5.54 0.23 10yr 44 SILO NCM E.5.55 0.28 10yr 44 SILO NCM E.5.55 0.28 10yr 44 SILO NCM E.4.55 0.34 10yr 54 SILO NCM E.4.55 0.36 10yr 54 SILO NCM E.4.55 0.38 10yr 44 SILO NCM E.4.55 0.38 10yr 44 SILO NCM E.5.54 0.30 10yr 54 SILO NCM E.5.55 0.28 10yr 44 SILO NCM E.5.55 0.38 10yr 44 SILO NCM E.5.56 0.34 10yr 54 SILO NCM E.5.57 0.38 10yr 44 SILO NCM E.5.58 0.30 10yr 54 SILO NCM E.5.59 0.30 10yr 54 SILO NCM E.5.50 0.31 10yr 44 SILO NCM E.5.50 0.30 10yr 45 SILO NCM E.5.51 0.30 10yr 44 SILO NCM E.5.52 10yr 34 SILO NCM E.5.53 10yr 34 SILO NCM E.5.51 0.30 10yr 34 SILO NCM E.5.51 0.30 10yr 34 S	L4.40				
27 32	E1 17				
E4.48	L4.4 <i>1</i>				
26-36	ΕΛΛΩ				
E.4.49	L4.40				
30.440	E 1 10				
E450 0.24 10yr 4/4 SILO NCM 24.34 10yr 5/4 SILO NCM E4.51 0.31 10yr 4/3 SILO NCM F4.52 0.33 10yr 4/3 SILO Rocks: NCM F4.53 0.1 10yr 4/4 SILO Rocks: NCM F4.54 0.23 10yr 4/4 SILO Rocks: NCM F4.54 0.23 10yr 4/4 SILO Rocks: NCM E4.55 0.28 10yr 4/4 SILO Rocks: NCM E4.55 0.28 10yr 4/4 SILO Rocks: NCM E4.56 0.34 10yr 4/4 SILO Rocks: NCM E4.56 0.34 10yr 4/4 SILO Rocks: NCM E4.57 0.38 10yr 4/4 SILO Rocks: NCM E4.59 0.30 10yr 4/4 SILO Rocks: NCM E4.59 0.30 10yr 4/4 SILO Rocks: NCM E4.50 0.31 10yr 4/4 SILO Rocks: NCM E5.01 0.7 10yr 3/4 SILO Rocks: NCM E5.02 0.10 10yr 3/4 SILO Rocks: NCM E5.03 0.7 10yr 3/4 SILO Rocks: NCM E5.04 0.9 10yr 3/4 SILO Rocks: NCM E5.05 0.6 10yr 3/4 SILO Rocks: NCM E5.06 0.7 10yr 3/4 SILO Rocks: NCM E5.07 0.9 10yr 3/4 SILO ROCks E5.08 0.9 10yr 3/4 SILO ROCks E5.09 0.9 10yr 3/4 SILO ROCks E5.00 0.9 10yr 3/4 SILO ROCK E5.11 0.9 20 10yr 3/4 SILO ROCK E5.11 0.9 20 10yr 3/4 SILO ROCK E5.11 0.9 20 10yr 3/4 SILO ROCK E5.11 0.9 30 10yr 3/4 SILO ROCK	L4.49				
24.34 10yr 5/4 SILD NCM E4.52 0.33 10yr 4/3 SaL0 Rocks: NCM E4.52 0.33 10yr 4/3 SaL0 Rocks: NCM E4.53 0.1 10yr 4/4 SaL0 Rocks: NCM E4.53 0.1 10yr 4/4 SaL0 Rocks: NCM E4.54 0.23 10yr 5/4 SaL0 Rocks: NCM E4.55 0.28 10yr 5/4 SaL0 Rocks: NCM E4.56 0.34 10yr 4/4 SIL0 Rocks: NCM E4.57 0.38 10yr 4/4 SIL0 Rocks: NCM E4.58 0.34 10yr 4/4 SIL0 Rocks: NCM E4.59 0.30 10yr 4/4 SIL0 Rocks: NCM E4.59 0.30 10yr 4/4 SIL0 Rocks: NCM E4.59 0.30 10yr 4/4 SIL0 Rocks: NCM E4.50 0.31 10yr 4/4 SIL0 Rocks: NCM E4.50 0.31 10yr 4/4 SIL0 Rocks: NCM E4.50 0.31 10yr 4/4 SIL0 Rocks: NCM E5.01 0.7 10yr 3/4 SIL0 Rocks: NCM E5.02 0.10 10yr 3/4 SIL0 Rocks: NCM E5.03 0.7 10yr 3/4 SIL0 Rocks: NCM E5.04 0.9 10yr 5/4 SIL0 Rocks: NCM E5.05 0.10 10yr 3/4 SIL0 Rocks: NCM E5.06 0.10 10yr 3/4 SIL0 Rocks: NCM E5.07 0.71 10yr 5/4 SIC10 NCM E5.08 0.7 10yr 3/4 SIL0 Rocks: NCM E5.09 0.10 10yr 3/4 SIL0 Rocks: NCM E5.00 0.10 10yr 3/4 SIL0 Rocks: NCM E5.01 0.71 10yr 5/4 SIC10 NCM E5.02 0.10 10yr 3/4 SIL0 NCM E5.04 0.9 10yr 5/4 SIC10 NCM E5.05 0.6 10yr 3/4 SIL0 NCM E5.06 0.15 10yr 3/4 SIL0 NCM E5.07 0.70 10yr 3/4 SIL0 NCM E5.08 0.7 10yr 3/4 SIL0 NCM E5.09 0.9 10yr 5/4 SIC10 NCM E5.00 0.15 10yr 3/4 SIL0 NCM E5.01 0.22 10yr 3/4 SIL0 NCM E5.02 0.03 10yr 5/4 SIC10 NCM E5.03 0.7 10yr 3/4 SIL0 NCM E5.04 0.7 10yr 3/4 SIL0 NCM E5.05 0.6 10yr 3/4 SIL0 NCM E5.07 0.70 10yr 3/4 SIL0 NCM E5.08 0.7 10yr 3/4 SIL0 NCM E5.10 0.22 10yr 3/4 SIL0 NCM E5.11 0.25 10yr 3/4 SIL0 NCM E5.12 0.30 10yr 5/3 SIC10 NCM E5.13 0.40 10yr 3/4 SIL0 NCM E5.14 0.74 10yr 5/3 SIC10 NCM E5.15 0.30 10yr 3/4 SIL0 NCM E5.16 0.30 10y	E 1 50				
F4.51	L4.50				
E4.52	Γ <i>I</i> Ε1				
E4.53					
E4.54					
23.32 10yr 5/4 Sal.o Rocks: NCM 28.30 10yr 4/4 Sal.o Rocks: NCM 28.30 10yr 4/4 Sal.o Rocks: NCM 28.45 10yr 4/4 Sil.o Rocks: NCM 28.50 10yr 3/4 Sil.o Rocks: NCM 28.50 0.7 10yr 3/4 Sil.o Rocks: NCM 28.50 0.10 10yr 3/4 Sil.o Rocks: NCM 28.50 0.10 10yr 3/4 Sil.o Rocks: NCM 28.50 0.10 10yr 3/4 Sil.o Rocks: NCM 28.50 0.7 10yr 3/4 Sil.o Rocks: NCM 28.50 0.7 10yr 3/4 Sil.o Rock 28.50 0.6 10yr 3/4 Sil.o Rock 28.50 0.7 10yr 3/4 Sil.o Rock 28.51 0.22 10yr 3/4 Sil.o Rock 28.51 0.20 10yr 3/4 Sil.o Rock 28.51 0.30 10yr 3/4 Sil.o Rock 28.51 0.30 10yr 3/4 Sil.o Rock 28.51 0.30 10yr 3/4					
E4.55	E4.54				
28.30					
£4 56 0.34 10yr 4/4 Sil.0 Rocks: NCM £4 57 0.38 10yr 4/4 Sil.0 Rocks: NCM £4 59 0.30 10yr 4/4 Sil.0 Rocks: NCM £4 60 0.31 10yr 4/4 Sil.0 Rocks: NCM £5 01 0.7 10yr 3/4 Sil.0 NCM £5 02 0.10 10yr 3/4 Sil.0 NCM £5 03 0.7 10yr 3/4 Sil.0 NCM £5 04 0.9 10yr 3/4 Sil.0 NCM £5 04 0.9 10yr 3/4 Sil.0 NCM £5 04 0.9 10yr 3/4 Sil.0 NCM £5 05 0.6 10yr 3/4 Sil.0 NCM £5 05 0.6 10yr 3/4 Sil.0 NCM £5 05 0.6 10yr 3/4 Sil.0 NCM £5 0.6 0.15 10yr 5/4 SiCl.0 NCM £5 0.0 10yr 3/4 Sil.0 NCM £5 0.0	E4.33				
F4 57 0-38 10yr 4/4 Sil.0 Rocks: NCM F4 58 0-36 10yr 4/4 Sil.0 Rocks: NCM E4 60 0-31 10yr 4/4 Sil.0 Rocks: NCM E5 01 0-7 10yr 3/4 Sil.0 Rocks: NCM E5 01 0-7 10yr 3/4 Sil.0 NCM F5 02 0-10 10yr 3/4 Sil.0 NCM E5 03 0-7 10yr 3/4 Sil.0 NCM E5 04 0-9 10yr 3/4 Sil.0 NCM E5 05 0-6 10yr 3/4 Sil.0 NCM E5 05 0-6 10yr 3/4 Sil.0 NCM E5 06 0-16 10yr 5/4 SiCIL0 NCM E5 07 10yr 3/4 Sil.0 NCM E5 08 0-7 10yr 3/4 Sil.0 NCM E5 09 10yr 5/4 SiCIL0 NCM E5 00 0-9 10yr 3/4 Sil.0 NCM E5 00 0-9 10yr 3/4 Sil.0 NCM E5 00 0-10 10yr 5/4 SiCIL0 NCM E5 00 0-10 10yr 3/4 Sil.0 NCM E5 00 0-9 10yr 3/4 Sil.0 NCM E5 00 0-9 10yr 3/4 Sil.0 NCM E5 00 0-9 10yr 3/4 Sil.0 Water: NCM E5 00 0-9 10yr 3/4 Sil.0 Water: NCM E5 10 0-22 10yr 3/4 Sil.0 Water: NCM E5 10 0-22 10yr 3/4 Sil.0 NCM E5 11 0-25 10yr 3/4 Sil.0 NCM E5 11 0-26 10yr 3/4 Sil.0 NCM E5 11 0-27 10yr 3/4 Sil.0 NCM E5 11 0-28 10yr 3/4 Sil.0 NCM E5 11 0-29 10yr 3/4 Sil.0 NCM E5 11 0-30 10yr 3/4 Sil.0 NCM	Γ1Ε4				
E4.58 0.36 10yr 4/4 Sil.o Rocks: NCM E4.59 0.30 10yr 4/4 Sil.o Rocks: NCM E4.60 0.31 10yr 4/4 Sil.o Rocks: NCM E5.01 0.7 10yr 3/4 Sil.o NCM E5.02 0.10 10yr 3/4 Sil.o Rocks: NCM E5.03 0.7 10yr 5/4 SiCl.o NCM E5.04 0.9 10yr 3/4 Sil.o NCM E5.05 0.6 10yr 3/4 Sil.o NCM E5.05 0.6 10yr 3/4 Sil.o NCM E5.06 0.15 10yr 5/4 SiCl.o NCM E5.06 0.15 10yr 5/4 SiCl.o NCM E5.07 0.20 10yr 5/4 SiCl.o NCM E5.07 0.20 10yr 5/4 SiCl.o NCM E5.08 0.7 10yr 3/4 Sil.o NCM E5.09 0.9 10yr 5/4 SiCl.o NCM <tr< th=""><td></td><td></td><td></td><td></td><td></td></tr<>					
E4.59 0.30 10yr 4/4 SiLo Rocks: NCM E4.60 0-31 10yr 4/4 SiLo Rocks: NCM E5.01 0-7 10yr 3/4 SiLo NCM E5.02 0-10 10yr 3/4 SiLo Rocks: NCM E5.03 0-7 10yr 3/4 SiLo NCM E5.04 0-9 10yr 3/4 SiLo NCM E5.05 0-6 10yr 3/4 SiLo NCM E5.05 0-6 10yr 5/4 SiClo NCM E5.06 0-15 10yr 3/4 SiLo NCM E5.07 0-20 10yr 5/4 SiClo NCM E5.07 0-20 10yr 3/4 SiLo NCM E5.08 0-7 10yr 3/4 SiLo NCM E5.09 0-9 10yr 3/4 SiLo NCM E5.09 0-9 10yr 3/4 SiLo NCM E5.09 0-9 10yr 3/4 SiLo NCM E5.10					
E4.60 0-31 10yr 4/4 SiLo Rocks: NCM E5.01 0-7 10yr 5/3 SiClLo NCM 7-17 10yr 5/3 SiClLo NCM E5.02 0-10 10yr 3/4 SiLo Rocks: NCM E5.03 0-7 10yr 5/4 SiClLo NCM F5.04 0-9 10yr 5/4 SiClLo NCM E5.05 0-6 10yr 3/4 SiLo NCM E5.05 0-6 10yr 3/4 SiLo NCM E5.06 0-15 10yr 5/4 SiClLo NCM E5.07 0-20 10yr 3/4 SiLo NCM E5.07 0-20 10yr 3/4 SiLo NCM E5.08 0-7 10yr 3/4 SiLo NCM E5.09 0-9 10yr 3/4 SiLo NCM E5.10 0-22 10yr 3/4 SiLo NCM E5.11 0-22 10yr 3/4 SiLo NCM E5.11 0-25					
E5.01 0-7 10yr 3/4 SiLo NCM 7-17 10yr 5/3 SiCILO NCM E5.02 0-10 10yr 3/4 SiLo NCM E5.03 0-7 10yr 3/4 SiLo NCM F5.04 NCM F5.04 NCM F5.05 NCM F5.06 NCM F5.06 NCM F5.07 NCM F5.07 NCM F5.09 NCM F5.00 NCM FF.00					,
F.17					
E5.02 0-10 10yr 3/4 SiLo Rocks; NCM E5.03 0-7 10yr 3/4 SiLo NCM 7-17 10yr 5/4 SiCiLo NCM E5.04 0-9 10yr 3/4 SiLo NCM 9-1 10yr 5/4 SiCiLo NCM E5.05 0-6 10yr 3/4 SiLo NCM E5.06 0-16 10yr 5/4 SiCiLo NCM E5.06 0-15 10yr 3/4 SiLo NCM E5.07 0-20 10yr 3/4 SiLo NCM E5.09 0-9 10yr 3/4 SiLo NCM E5.09 0-9 10yr 3/4 SiLo NCM E5.09 0-9 10yr 3/4 SiLo NCM E5.10 0-22 10yr 3/4 SiLo NCM E5.10 0-22 10yr 3/4 SiLo NCM E5.11 0-25 10yr 5/3 SiCiLo NCM E5.11 0-25 10yr 5/3 SiCiLo NCM E5.11 0-25 10yr 3/4 SiLo NCM E5.12 0-20 10yr 3/4 SiLo NCM E5.13 0-6 10yr 3/4 SiLo NCM E5.14 0-28 10yr 3/4 SiLo NCM E5.15 0-30 10yr 5/3 SiCiLo NCM E5.16 0-25 10yr 3/4 SiLo NCM E5.17 0-30 10yr 5/3 SiCiLo NCM E5.18 0-30 10yr 3/4 SiLo NCM E5.19 0-30 10yr 3/4 SiLo NCM E5.10 NCM E5.11 0-25 10yr 3/4 SiLo NCM E5.12 0-20 10yr 3/4 SiLo NCM E5.13 0-6 10yr 3/4 SiLo NCM E5.14 0-28 10yr 3/4 SiLo NCM E5.15 0-30 10yr 3/4 SiLo NCM E5.16 0-25 10yr 3/4 SiLo NCM E5.17 0-30 10yr 3/4 SiLo NCM E5.18 0-30 10yr 5/3 SiCiLo NCM E5.19 0-30 10yr 5/3 SiCiLo NCM E5.19 0-30 10yr 5/3 SiCiLo NCM E5.19 0-30 10yr 3/4 SiLo NCM E5.19 0-30 10yr 5/3 SiCiLo NCM E5.19 0-30 10yr 5/3 SiCiLo NCM E5.19 0-30 10yr 3/4 SiLo NCM E5.10 NCM E5.10 NCM E5.11 0-25 10yr 3/4 SiLo NCM E5.12 0-30 10yr 3/4 SiLo NCM E5.13 0-40 10yr 5/3 SiCiLo NCM E5.14 0-30 10yr 3/4 SiLo NCM E5.15 0-30 10yr 3/4 SiLo NCM E5.16 0-30 10yr 3/4 SiLo NCM E5.17 0-30 10yr 3/4 SiLo NCM E5.18 0-30 10yr 3/4 SiLo NCM E5.19 0-30 10yr 3/4 SiLo NCM E5.10 NCM	E5.01				
E5.03 0-7 10yr 3/4 SILO NCM 7-17 10yr 5/4 SICILO NCM E5.04 0-9 10yr 3/4 SILO NCM 9-19 10yr 5/4 SICILO NCM E5.05 0-6 10yr 3/4 SICILO NCM E5.06 0-15 10yr 3/4 SILO NCM E5.07 0-20 10yr 3/4 SILO NCM E5.08 0-7 10yr 3/4 SILO NCM E5.08 0-7 10yr 3/4 SILO NCM E5.09 0-9 10yr 3/4 SILO NCM E5.09 0-9 10yr 3/4 SILO NCM E5.10 0-22 10yr 3/4 SILO NCM E5.11 0-25 10yr 5/3 SICILO NCM E5.11 0-25 10yr 5/3 SICILO NCM E5.12 0-20 10yr 3/4 SILO NCM E5.13 0-6 10yr 5/3 SICILO NCM E5.14 SILO NCM E5.15 0-20 10yr 3/4 SILO NCM E5.15 0-20 10yr 3/4 SILO NCM E5.16 0-27 10yr 3/4 SILO NCM E5.17 0-28 10yr 5/3 SICILO NCM E5.18 0-70 10yr 5/3 SICILO NCM E5.19 0-20 10yr 3/4 SILO NCM E5.10 NCM E5.11 0-25 10yr 3/4 SILO NCM E5.12 0-20 10yr 3/4 SILO NCM E5.13 0-6 10yr 3/4 SILO NCM E5.14 SILO NCM E5.15 0-30 10yr 3/4 SILO NCM E5.15 0-30 10yr 3/4 SILO NCM E5.16 0-26 10yr 3/4 SILO NCM E5.17 0-30 10yr 3/4 SILO NCM E5.18 0-30 10yr 3/4 SILO NCM E5.19 0-30 10yr 3/4 SILO NCM E5.10 NCM E5.11 0-28 10yr 3/4 SILO NCM E5.11 0-28 10yr 3/4 SILO NCM E5.12 0-20 10yr 3/4 SILO NCM E5.13 0-6 10yr 3/4 SILO NCM E5.14 SILO NCM E5.15 0-30 10yr 3/4 SILO NCM E5.16 0-27 10yr 3/4 SILO NCM E5.17 0-30 10yr 3/4 SILO NCM E5.18 0-30 10yr 3/4 SILO NCM E5.19 0-30 10yr 3/4 SILO NCM E5.10 NCM E5.11 0-30 10yr 3/4 SILO NCM E5.12 0-30 10yr 3/4 SILO NCM E5.13 0-40 10yr 5/3 SICILO NCM E5.14 NCM E5.15 0-30 10yr 3/4 SILO NCM E5.16 0-25 10yr 3/4 SILO NCM E5.17 0-30 10yr 3/4 SILO NCM E5.18 0-30 10yr 3/4 SILO NCM E5.19 0-30 10yr 3/4 SILO NCM E5.10 NCM E5.1	TT 00				
T-17					
E5.04 0-9 10yr 3/4 SiLo NCM 9-19 10yr 5/4 SiCILo NCM E5.05 0-6 10yr 5/4 SiCILo NCM 6-16 10yr 5/4 SiCILO NCM E5.06 0-15 10yr 3/4 SiLO NCM 15-25 10yr 5/4 SiCILO NCM E5.07 0-20 10yr 3/4 SiLO NCM E5.08 0-7 10yr 3/4 SiLO NCM E5.09 0-9 10yr 3/4 SiLO Water: NCM E5.10 0-22 10yr 3/4 SiLO Water: NCM E5.11 0-25 10yr 3/4 SiLO NCM E5.12 0-20 10yr 3/4 SiLO Water: NCM E5.13 0-6 10yr 3/4 SiLO NCM E5.14 0-28 10yr 3/4 SiLO NCM E5.15 0-30 10yr 5/3 SiCILO NCM E5.16 0-27 10yr 3/4 SiLO NCM E5.17 0-28 10yr 3/4 SiLO NCM E5.18 0-7 NCM E5.19 0-8 NCM E5.19 0-9 NCM E5.10 NCM E5.11 NCM E5.11 NCM E5.12 0-10 NCM E5.13 NCM E5.14 0-10 NCM E5.15 NCM E5.15 NCM E5.16 NCM E5.17 NCM E5.18 NCM E5.19 NCM E5.19 NCM E5.10 NCM E5.10 NCM E5.11 NCM E5.12 NCM E5.12 NCM E5.13 NCM E5.14 NCM E5.15 NCM E5.10 NCM E5.20 NCM E5.20 NCM E5.20 NCM	E5.03				
P-19	TT 0.4				
E5.05 0-6 10yr 3/4 SiLo NCM 6-16 10yr 5/4 SiCILo NCM E5.06 0-15 10yr 3/4 SiLo NCM 15-25 10yr 5/4 SiCILo NCM E5.07 0-20 10yr 3/4 SiLo NCM E5.08 0-7 10yr 3/4 SiLo Water; NCM E5.09 0-9 10yr 3/4 SiLo Water; NCM E5.10 0-22 10yr 3/4 SiLo NCM E5.11 0-22 10yr 3/4 SiLo NCM E5.11 0-25 10yr 3/4 SiLo NCM E5.12 0-20 10yr 3/4 SiLo NCM E5.13 0-6 10yr 3/4 SiLo NCM E5.14 0-28 10yr 3/4 SiLo Water; NCM E5.15 0-30 10yr 3/4 SiLo Water; NCM E5.16 0-25 10yr 3/4 SiLo NCM E5.17 0-30	E5.U4				
BES.06	FF 0F				
E5.06 0-15 10yr 3/4 SiLo NCM 15:25 10yr 5/4 SiClLo NCM E5.07 0-20 10yr 3/4 SiLo NCM 20-30 10yr 5/4 SiClLo NCM E5.08 0-7 10yr 3/4 SiLo Water: NCM E5.09 0-9 10yr 3/4 SiLo Water: NCM E5.10 0-22 10yr 3/4 SiLo NCM E5.11 0-22 10yr 3/4 SiLo NCM E5.11 0-25 10yr 3/4 SiLo NCM E5.12 0-20 10yr 3/4 SiLo NCM E5.12 0-20 10yr 3/4 SiLo NCM E5.13 0-6 10yr 3/4 SiLo Water; NCM E5.14 0-28 10yr 3/4 SiLo Water; NCM E5.15 0-30 10yr 3/4 SiLo NCM E5.16 0-25 10yr 3/4 SiLo NCM E5.16 0-25 <t< th=""><td>E5.05</td><td></td><td></td><td></td><td></td></t<>	E5.05				
15-25	FF 0/				
E5.07 0-20 10 yr 3/4 SiLo NCM 20-30 10 yr 5/4 SiCILo NCM E5.08 0-7 10 yr 3/4 SiLo Water; NCM E5.09 0-9 10 yr 3/4 SiLo NCM E5.10 0-22 10 yr 3/4 SiLo NCM E5.11 0-25 10 yr 3/4 SiLo NCM E5.12 0-25 10 yr 3/4 SiLo NCM E5.12 0-20 10 yr 5/3 SiCILo NCM E5.13 0-6 10 yr 3/4 SiLo NCM E5.14 0-28 10 yr 3/4 SiLo Water; NCM E5.15 0-30 10 yr 3/4 SiLo Water; NCM E5.15 0-30 10 yr 3/4 SiLo NCM E5.17 0-30 10 yr 3/4 SiLo NCM E5.18 0-30 10 yr 3/4 SiLo NCM E5.19 0-30 10 yr 5/3 SiCILo NCM E5.20	E5.06				
20-30	FF 07				
E5.08 0-7 10yr 3/4 SiLo Water; NCM E5.09 0-9 10yr 3/4 SiLo Water; NCM E5.10 0-22 10yr 3/4 SiLo NCM 22-32 10yr 5/3 SiCILo NCM E5.11 0-25 10yr 3/4 SiLo NCM E5.12 0-20 10yr 3/4 SiLo NCM E5.12 0-20 10yr 3/4 SiLo NCM E5.13 0-6 10yr 3/4 SiLo Water; NCM E5.14 0-28 10yr 3/4 SiLo Water; NCM E5.15 0-30 10yr 3/4 SiLo NCM E5.16 0-25 10yr 3/4 SiLo NCM E5.17 0-30 10yr 3/4 SiLo NCM E5.18 0-30 10yr 3/4 SiLo NCM E5.19 0-30 10yr 3/4 SiLo NCM E5.20 0-30 10yr 3/4 SiLo NCM E5.21	E5.07				
E5.09 0-9 10yr 3/4 SiLo Water; NCM E5.10 0-22 10yr 3/4 SiLo NCM E5.11 0-25 10yr 3/4 SiLo NCM E5.12 0-20 10yr 3/4 SiLo NCM E5.12 0-20 10yr 3/4 SiLo NCM E5.13 0-6 10yr 3/4 SiLo NCM E5.14 0-28 10yr 3/4 SiLo Water; NCM E5.15 0-30 10yr 3/4 SiLo NCM E5.16 0-25 10yr 3/4 SiLo NCM E5.17 0-30 10yr 3/4 SiLo NCM E5.18 0-30 10yr 3/4 SiLo NCM E5.18 0-30 10yr 3/4 SiLo NCM E5.19 0-30 10yr 5/3 SiCILo NCM E5.19 0-30 10yr 5/3 SiCILo NCM E5.20 0-30 10yr 5/3 SiCILo NCM E5.21	FF 00				
E5.10 0-22 10yr 3/4 SiLo NCM 22-32 10yr 5/3 SiCILo NCM E5.11 0-25 10yr 3/4 SiLo NCM E5.12 0-20 10yr 5/3 SiCILo NCM E5.13 0-6 10yr 3/4 SiLo NCM E5.14 0-28 10yr 3/4 SiLo Water; NCM E5.15 0-30 10yr 3/4 SiLo NCM E5.16 0-25 10yr 3/4 SiLo NCM E5.17 0-30 10yr 3/4 SiLo NCM E5.18 0-30 10yr 5/3 SiCILo NCM E5.19 0-30 10yr 5/3 SiCILo NCM E5.19 0-30 10yr 5/3 SiCILo NCM E5.20 0-30 10yr 5/3 SiCILo NCM E5.21 0-14 10yr 5/2 SaCILo NCM					
22-32					
E5.11 0-25 10yr 3/4 SiLo NCM 25-35 10yr 5/3 SiCILo NCM E5.12 0-20 10yr 3/4 SiLo NCM E5.13 0-6 10yr 3/4 SiLo Water; NCM E5.14 0-28 10yr 3/4 SiLo Water; NCM E5.15 0-30 10yr 3/4 SiLo NCM E5.16 0-25 10yr 3/4 SiLo NCM E5.17 0-30 10yr 3/4 SiLo NCM E5.18 0-30 10yr 3/4 SiLo NCM E5.18 0-30 10yr 3/4 SiLo NCM E5.19 0-30 10yr 5/3 SiCILo NCM E5.19 0-30 10yr 5/3 SiCILo NCM E5.20 0-30 10yr 5/3 SiCILo NCM E5.21 0-14 10yr 5/2 SaCILo NCM	E5.10				
25-35	==				
E5.12 0-20 10yr 3/4 SiLo NCM 20-30 10yr 5/3 SiClLo NCM E5.13 0-6 10yr 3/4 SiLo Water; NCM E5.14 0-28 10yr 3/4 SiLo Water; NCM E5.15 0-30 10yr 3/4 SiLo NCM E5.16 0-25 10yr 3/4 SiLo Rocks; NCM E5.17 0-30 10yr 3/4 SiLo NCM E5.18 0-30 10yr 3/4 SiLo NCM E5.18 0-30 10yr 3/4 SiLo NCM E5.19 0-30 10yr 3/4 SiLo NCM E5.20 0-30 10yr 3/4 SiLo NCM E5.21 0-14 10yr 4/2 SaCILo NCM E5.21 0-14 10yr 5/2 SaCILo NCM	E5.11				
20-30	EE 10				
E5.13 0-6 10yr 3/4 SiLo Water; NCM E5.14 0-28 10yr 3/4 SiLo Water; NCM E5.15 0-30 10yr 3/4 SiLo NCM E5.16 30-40 10yr 5/3 SiCILo NCM E5.17 0-30 10yr 3/4 SiLo NCM E5.18 0-30 10yr 3/4 SiLo NCM E5.18 0-30 10yr 3/4 SiLo NCM E5.19 0-30 10yr 3/4 SiLo NCM E5.19 0-30 10yr 3/4 SiLo NCM E5.20 0-30 10yr 3/4 SiLo NCM E5.21 0-14 10yr 4/2 SaCILo NCM E5.21 0-14 10yr 5/2 SaCILo NCM	E5.12				
E5.14 0-28 10yr 3/4 SiLo Water; NCM E5.15 0-30 10yr 3/4 SiLo NCM 30-40 10yr 5/3 SiCILo NCM E5.16 0-25 10yr 3/4 SiLo Rocks; NCM E5.17 0-30 10yr 3/4 SiLo NCM Si.18 0-30 10yr 5/3 SiCILo NCM E5.18 0-30 10yr 3/4 SiLo NCM E5.19 0-30 10yr 5/3 SiCILo NCM E5.19 0-30 10yr 3/4 SiLo NCM E5.20 0-30 10yr 3/4 SiLo Water; NCM E5.21 0-14 10yr 4/2 SaCILo NCM	EE 10				
E5.15 0-30 10yr 3/4 SiLo NCM 30-40 10yr 5/3 SiCILo NCM E5.16 0-25 10yr 3/4 SiLo Rocks; NCM E5.17 0-30 10yr 3/4 SiLo NCM E5.18 0-30 10yr 5/3 SiCILo NCM E5.19 0-30 10yr 5/3 SiCILo NCM E5.19 0-30 10yr 3/4 SiLo NCM E5.20 0-30 10yr 3/4 SiLo NCM E5.21 0-14 10yr 4/2 SaCILo NCM E5.21 14-24 10yr 5/2 SaCILo NCM					
30-40 10yr 5/3 SiCILO NCM					
E5.16 0-25 10yr 3/4 SiLo Rocks; NCM E5.17 0-30 10yr 3/4 SiLo NCM 30-40 10yr 5/3 SiCILo NCM E5.18 0-30 10yr 3/4 SiLo NCM E5.19 0-30 10yr 3/4 SiLo NCM E5.19 30-40 10yr 5/3 SiCILo NCM E5.20 0-30 10yr 5/3 SiCILo NCM E5.21 0-14 10yr 4/2 SaCILo NCM E5.21 14-24 10yr 5/2 SaCILo NCM	E5.15				
E5.17 0-30 10yr 3/4 SiLo NCM 30-40 10yr 5/3 SiCILo NCM E5.18 0-30 10yr 3/4 SiLo NCM 30-40 10yr 5/3 SiCILo NCM E5.19 0-30 10yr 3/4 SiLo NCM E5.20 0-30 10yr 5/3 SiCILo NCM E5.21 0-14 10yr 4/2 SaCILo NCM E5.21 14-24 10yr 5/2 SaCILo NCM	EE 4./				
30-40 10yr 5/3 SiCILO NCM E5.18 0-30 10yr 3/4 SiLO NCM 30-40 10yr 5/3 SiCILO NCM E5.19 0-30 10yr 3/4 SiLO NCM 30-40 10yr 5/3 SiCILO NCM E5.20 0-30 10yr 3/4 SiLO Water; NCM E5.21 0-14 10yr 4/2 SaCILO NCM 14-24 10yr 5/2 SaCILO NCM					
E5.18 0-30 10yr 3/4 SiLo NCM 30-40 10yr 5/3 SiCILo NCM E5.19 0-30 10yr 3/4 SiLo NCM 30-40 10yr 5/3 SiCILo NCM E5.20 0-30 10yr 3/4 SiLo Water; NCM E5.21 0-14 10yr 4/2 SaCILo NCM 14-24 10yr 5/2 SaCILo NCM	<u>E5.1/</u>				
30-40 10yr 5/3 SiCILO NCM E5.19 0-30 10yr 3/4 SiLO NCM 30-40 10yr 5/3 SiCILO NCM E5.20 0-30 10yr 3/4 SiLO Water; NCM E5.21 0-14 10yr 4/2 SaCILO NCM 14-24 10yr 5/2 SaCILO NCM	EE 10				
E5.19 0-30 10yr 3/4 SiLo NCM 30-40 10yr 5/3 SiCILo NCM E5.20 0-30 10yr 3/4 SiLo Water; NCM E5.21 0-14 10yr 4/2 SaCILo NCM 14-24 10yr 5/2 SaCILo NCM	E5.18				
30-40 10yr 5/3 SiCILo NCM E5.20 0-30 10yr 3/4 SiLo Water; NCM E5.21 0-14 10yr 4/2 SaCILo NCM 14-24 10yr 5/2 SaCILo NCM	55.15				
E5.20 0-30 10yr 3/4 SiLo Water; NCM E5.21 0-14 10yr 4/2 SaCILo NCM 14-24 10yr 5/2 SaCILo NCM	E5.19				
E5.21	55.04				
14-24 10yr 5/2 SaCILo NCM					
	E5.21				
E5.22 0-9 10yr 4/2 SaCILo NCM					
	E5.22	0-9	10yr 4/2	SaCILo	NCM

Fig. 2		9-19	10yr 5/2	SaCILo	NCM
11-21	EE 72				
F5.24	L0.23				
16-26	LE J1				
F5.55	E3.24				
F5.76	EE 25				
23.33 10yr i62 SaCli					
E527	E3.20				
Fig. 10	ΓΓ 27				
E528	E3.27				
12-24	LL 30				
E529	E5.28				
16.26 10yr 6/2 SaCILO NCM	LL 30				
E5.30	E5.29				
14-24 10yr 6/2 SaCiLo NCM	LL 30				
E5.31	E5.30				
F5.32	FF 01				
E5.32	E5.31				
F5.33	EE 22				
E5.33	E5.32				
14-24	EE 33				
E5.34	E5.33				
19-29	FF 24				
E5.35	E5.34				
B-18					
E5.36 0-12 10yr 4/2 SaCILO NCM 12-22 10yr 5/2 SaCILO NCM 19-29 10yr 4/2 SaCILO NCM 19-29 10yr 5/2 SaCILO NCM 19-29 10yr 5/2 SaCILO NCM 21-31 10yr 5/2 SaCILO NCM 21-31 10yr 5/2 SaCILO NCM 21-31 10yr 5/2 SaCILO NCM 25.39 0-17 10yr 4/2 SaCILO NCM 17-27 10yr 5/2 SaCILO NCM 25.40 0-15 10yr 4/2 SaCILO NCM 15-25 10yr 5/2 SaCILO NCM 26-36 10yr 4/4 SILOCI NCM 26-36 10yr 4/4 SILOCI NCM 26-36 10yr 4/4 SILOCI Water; NCM 25.42 0-25 10yr 4/4 SILOCI Water; NCM 25.44 0-10 10yr 4/4 SILOCI Water; NCM 25.45 0-5 10yr 4/4 SILOCI Water; NCM 26-36 0-25 10yr 4/4 SILOCI Water; NCM 26-36 0-25 10yr 4/4 SILOCI Water; NCM 26-37 0-25 10yr 4/4 SILOCI Water; NCM 26-38 0-20 10yr 4/4 SILOCI Water; NCM 26-39 0-20 10yr 4/4 SILOCI Water; NCM 26-39 0-20 10yr 4/4 SILOCI Water; NCM 26-30 0-30 10yr 4/4 SILOCI Water; NCM	E5.35				
12-22	FF 0/				
E5.37	E5.36				
19-29	E				
E5.38	E5.37				
21-31	EE 00				
E5.39	E5.38				
17-27	EE 00				
E5.40 0-15 10yr 4/2 SaCILo NCM 15-25 10yr 5/2 SaCILo NCM E5.41 0-26 10yr 4/4 SiLoCI NCM E5.42 0-25 10yr 4/4 SiLoCI Water; NCM E5.43 0-15 10yr 4/4 SiLoCI Water; NCM E5.44 0-10 10yr 4/4 SiLoCI Water; NCM E5.45 0-5 10yr 4/4 SiLoCI Water; NCM E5.46 0-25 10yr 4/4 SiLoCI Water; NCM E5.47 0-25 10yr 4/4 SiLoCI Water; NCM E5.48 0-20 10yr 4/4 SiLoCI Water; NCM E5.49 0-27 10yr 4/4 SiLoCI Water; NCM E5.50 0-20 10yr 4/4 SiLoCI Water; NCM E5.51 0-15 10yr 4/4 SiLoCI Water; NCM E5.52 0-15 10yr 4/4 SiLoCI Water; NCM E5.54 0-20 10yr 4/4 SiLoCI </th <td>E5.39</td> <td></td> <td></td> <td></td> <td></td>	E5.39				
15-25	FF 40				
E5.41 0-26 10 yr 4/4 SiLoCI NCM 26-36 10 yr 4/1 SiLoCI NCM E5.42 0-25 10 yr 4/4 SiLoCI Water; NCM E5.43 0-15 10 yr 4/4 SiLoCI Water; NCM E5.44 0-10 10 yr 4/4 SiLoCI Water; NCM E5.45 0-5 10 yr 4/4 SiLoCI Water; NCM E5.46 0-25 10 yr 4/4 SiLoCI Water; NCM E5.47 0-25 10 yr 4/4 SiLoCI Water; NCM E5.48 0-20 10 yr 4/4 SiLoCI Water; NCM E5.49 0-27 10 yr 4/4 SiLoCI Water; NCM E5.50 0-20 10 yr 4/4 SiLoCI Water; NCM E5.51 0-10 10 yr 4/4 SiLoCI Water; NCM E5.52 0-15 10 yr 4/4 SiLoCI Water; NCM E5.53 0-20 10 yr 4/4 SiLoCI Water; NCM E5.55 0-15 10 yr 4/4 <td>E5.40</td> <td></td> <td></td> <td></td> <td></td>	E5.40				
26-36	EE 44				
E5.42 0-25 10yr 4/4 SiLoCI Water; NCM E5.43 0-15 10yr 4/4 SiLoCI Water; NCM E5.44 0-10 10yr 4/4 SiLoCI Water; NCM E5.45 0-5 10yr 4/4 SiLoCI Water; NCM E5.46 0-25 10yr 4/4 SiLoCI Water; NCM E5.47 0-25 10yr 4/4 SiLoCI Water; NCM E5.48 0-20 10yr 4/4 SiLoCI Water; NCM E5.49 0-27 10yr 4/4 SiLoCI Water; NCM E5.50 0-20 10yr 4/4 SiLoCI Water; NCM E5.51 0-10 10yr 4/4 SiLoCI Water; NCM E5.52 0-15 10yr 4/4 SiLoCI Water; NCM E5.53 0-20 10yr 4/4 SiLoCI Water; NCM E5.54 0-20 10yr 4/4 SiLoCI Water; NCM E5.55 0-15 10yr 4/4 SiLoCI NCM E5.56 0-35 <t< th=""><td>E5.41</td><td></td><td></td><td></td><td></td></t<>	E5.41				
E5.43 0-15 10yr 4/4 SiLoCI Water; NCM E5.44 0-10 10yr 4/4 SiLoCI Water; NCM E5.45 0-5 10yr 4/4 SiLoCI Water; NCM E5.46 0-25 10yr 4/4 SiLoCI Water; NCM E5.47 0-25 10yr 4/4 SiLoCI Water; NCM E5.48 0-20 10yr 4/4 SiLoCI Water; NCM E5.49 0-27 10yr 4/4 SiLoCI Water; NCM E5.50 0-20 10yr 4/4 SiLoCI Water; NCM E5.51 0-10 10yr 4/4 SiLoCI Water; NCM E5.52 0-15 10yr 4/4 SiLoCI Water; NCM E5.53 0-20 10yr 4/4 SiLoCI Water; NCM E5.54 0-20 10yr 4/4 SiLoCI Water; NCM E5.55 0-15 10yr 4/4 SiLoCI NCM E5.55 0-15 10yr 4/4 SiLoCI NCM E5.56 0-35 10yr	EE 10				
E5.44 0-10 10yr 4/4 SiLoCI Water; NCM E5.45 0-5 10yr 4/4 SiLoCI Water; NCM E5.46 0-25 10yr 4/4 SiLoCI Water; NCM E5.47 0-25 10yr 4/4 SiLoCI Water; NCM E5.48 0-20 10yr 4/4 SiLoCI Water; NCM E5.49 0-27 10yr 4/4 SiLoCI Water; NCM E5.50 0-20 10yr 4/4 SiLoCI Water; NCM E5.51 0-10 10yr 4/4 SiLoCI Water; NCM E5.52 0-15 10yr 4/4 SiLoCI Water; NCM E5.53 0-20 10yr 4/4 SiLoCI Water; NCM E5.54 0-20 10yr 4/4 SiLoCI Water; NCM E5.55 0-15 10yr 4/4 SiLoCI Water; NCM E5.56 0-35 10yr 4/4 SiLoCI NCM E5.57 0-30 10yr 4/4 SiLoCI Water; NCM E5.58 0-32 <t< th=""><td></td><td></td><td></td><td></td><td></td></t<>					
E5.45 0-5 10yr 4/4 SiLoCI Water; NCM E5.46 0-25 10yr 4/4 SiLoCI Water; NCM E5.47 0-25 10yr 4/4 SiLoCI Water; NCM E5.48 0-20 10yr 4/4 SiLoCI Water; NCM E5.49 0-27 10yr 4/4 SiLoCI Water; NCM E5.50 0-20 10yr 4/4 SiLoCI Water; NCM E5.51 0-10 10yr 4/4 SiLoCI Water; NCM E5.52 0-15 10yr 4/4 SiLoCI Water; NCM E5.53 0-20 10yr 4/4 SiLoCI Water; NCM E5.54 0-20 10yr 4/4 SiLoCI Water; NCM E5.55 0-15 10yr 4/4 SiLoCI Water; NCM E5.56 0-35 10yr 4/4 SiLoCI NCM E5.57 0-30 10yr 4/4 SiLoCI Water; NCM E5.58 0-32 10yr 4/4 SiLoCI Water; NCM E5.59 0-34 <t< th=""><td></td><td></td><td></td><td></td><td></td></t<>					
E5.46 0-25 10yr 4/4 SiLoCI Water; NCM E5.47 0-25 10yr 4/4 SiLoCI Water; NCM E5.48 0-20 10yr 4/4 SiLoCI Water; NCM E5.49 0-27 10yr 4/4 SiLoCI Water; NCM E5.50 0-20 10yr 4/4 SiLoCI Water; NCM E5.51 0-10 10yr 4/4 SiLoCI Water; NCM E5.52 0-15 10yr 4/4 SiLoCI Water; NCM E5.53 0-20 10yr 4/4 SiLoCI Water; NCM E5.54 0-20 10yr 4/4 SiLoCI Water; NCM E5.55 0-15 10yr 4/4 SiLoCI Water; NCM E5.56 0-35 10yr 4/4 SiLoCI NCM E5.57 0-30 10yr 4/4 SiLoCI Water; NCM E5.58 0-32 10yr 4/4 SiLoCI Water; NCM E5.59 0-34 10yr 4/4 SiLoCI Water; NCM					
E5.47 0-25 10yr 4/4 SiLoCI Water; NCM E5.48 0-20 10yr 4/4 SiLoCI Water; NCM E5.49 0-27 10yr 4/4 SiLoCI Water; NCM E5.50 0-20 10yr 4/4 SiLoCI Water; NCM E5.51 0-10 10yr 4/4 SiLoCI Water; NCM E5.52 0-15 10yr 4/4 SiLoCI Water; NCM E5.53 0-20 10yr 4/4 SiLoCI Water; NCM E5.54 0-20 10yr 4/4 SiLoCI Water; NCM E5.55 0-15 10yr 4/4 SiLoCI Water; NCM E5.56 0-35 10yr 4/4 SiLoCI NCM E5.57 0-30 10yr 4/4 SiLoCI Water; NCM E5.58 0-32 10yr 4/4 SiLoCI Water; NCM E5.59 0-34 10yr 4/4 SiLoCI Water; NCM					
E5.48 0-20 10yr 4/4 SiLoCI Water; NCM E5.49 0-27 10yr 4/4 SiLoCI Water; NCM E5.50 0-20 10yr 4/4 SiLoCI Water; NCM E5.51 0-10 10yr 4/4 SiLoCI Water; NCM E5.52 0-15 10yr 4/4 SiLoCI Water; NCM E5.53 0-20 10yr 4/4 SiLoCI Water; NCM E5.54 0-20 10yr 4/4 SiLoCI Water; NCM E5.55 0-15 10yr 4/4 SiLoCI Water; NCM E5.56 0-35 10yr 4/4 SiLoCI NCM E5.57 0-30 10yr 4/4 SiLoCI Water; NCM E5.58 0-32 10yr 4/4 SiLoCI Water; NCM E5.59 0-34 10yr 4/4 SiLoCI Water; NCM					
E5.49 0-27 10yr 4/4 SiLoCI Water; NCM E5.50 0-20 10yr 4/4 SiLoCI Water; NCM E5.51 0-10 10yr 4/4 SiLoCI Water; NCM E5.52 0-15 10yr 4/4 SiLoCI Water; NCM E5.53 0-20 10yr 4/4 SiLoCI Water; NCM E5.54 0-20 10yr 4/4 SiLoCI Water; NCM E5.55 0-15 10yr 4/4 SiLoCI Water; NCM E5.56 0-35 10yr 4/4 SiLoCI NCM E5.57 0-30 10yr 4/4 SiLoCI Water; NCM E5.58 0-32 10yr 4/4 SiLoCI Water; NCM E5.59 0-34 10yr 4/4 SiLoCI Water; NCM					
E5.50 0-20 10yr 4/4 SiLoCl Water; NCM E5.51 0-10 10yr 4/4 SiLoCl Water; NCM E5.52 0-15 10yr 4/4 SiLoCl Water; NCM E5.53 0-20 10yr 4/4 SiLoCl Water; NCM E5.54 0-20 10yr 4/4 SiLoCl Water; NCM E5.55 0-15 10yr 4/4 SiLoCl Water; NCM E5.56 0-35 10yr 4/4 SiLoCl NCM E5.57 0-30 10yr 4/4 SiLoCl Water; NCM E5.58 0-32 10yr 4/4 SiLoCl Water; NCM E5.59 0-34 10yr 4/4 SiLoCl Water; NCM					
E5.51 0-10 10yr 4/4 SiLoCl Water; NCM E5.52 0-15 10yr 4/4 SiLoCl Water; NCM E5.53 0-20 10yr 4/4 SiLoCl Water; NCM E5.54 0-20 10yr 4/4 SiLoCl Water; NCM E5.55 0-15 10yr 4/4 SiLoCl Water; NCM E5.56 0-35 10yr 4/4 SiLoCl NCM E5.57 0-30 10yr 4/4 SiLoCl Water; NCM E5.58 0-32 10yr 4/4 SiLoCl Water; NCM E5.59 0-34 10yr 4/4 SiLoCl Water; NCM					
E5.52 0-15 10yr 4/4 SiLoCl Water; NCM E5.53 0-20 10yr 4/4 SiLoCl Water; NCM E5.54 0-20 10yr 4/4 SiLoCl Water; NCM E5.55 0-15 10yr 4/4 SiLoCl Water; NCM E5.56 0-35 10yr 4/4 SiLoCl NCM E5.57 0-30 10yr 4/4 SiLoCl Water; NCM E5.58 0-32 10yr 4/4 SiLoCl Water; NCM E5.59 0-34 10yr 4/4 SiLoCl Water; NCM					
E5.53 0-20 10yr 4/4 SiLoCl Water; NCM E5.54 0-20 10yr 4/4 SiLoCl Water; NCM E5.55 0-15 10yr 4/4 SiLoCl Water; NCM E5.56 0-35 10yr 4/4 SiLoCl NCM S35-45 10yr 5/8 SiLoCl NCM E5.57 0-30 10yr 4/4 SiLoCl Water; NCM E5.58 0-32 10yr 4/4 SiLoCl Water; NCM E5.59 0-34 10yr 4/4 SiLoCl Water; NCM					
E5.54 0-20 10yr 4/4 SiLoCl Water; NCM E5.55 0-15 10yr 4/4 SiLoCl Water; NCM E5.56 0-35 10yr 4/4 SiLoCl NCM 35-45 10yr 5/8 SiLoCl NCM E5.57 0-30 10yr 4/4 SiLoCl Water; NCM E5.58 0-32 10yr 4/4 SiLoCl Water; NCM E5.59 0-34 10yr 4/4 SiLoCl Water; NCM					
E5.55 0-15 10yr 4/4 SiLoCl Water; NCM E5.56 0-35 10yr 4/4 SiLoCl NCM 35-45 10yr 5/8 SiLoCl NCM E5.57 0-30 10yr 4/4 SiLoCl Water; NCM E5.58 0-32 10yr 4/4 SiLoCl Water; NCM E5.59 0-34 10yr 4/4 SiLoCl Water; NCM					· ·
E5.56 0-35 10yr 4/4 SiLoCl NCM 35-45 10yr 5/8 SiLoCl NCM E5.57 0-30 10yr 4/4 SiLoCl Water; NCM E5.58 0-32 10yr 4/4 SiLoCl Water; NCM E5.59 0-34 10yr 4/4 SiLoCl Water; NCM					
35-45 10yr 5/8 SiLoCl NCM E5.57 0-30 10yr 4/4 SiLoCl Water; NCM E5.58 0-32 10yr 4/4 SiLoCl Water; NCM E5.59 0-34 10yr 4/4 SiLoCl Water; NCM					
E5.57 0-30 10yr 4/4 SiLoCl Water; NCM E5.58 0-32 10yr 4/4 SiLoCl Water; NCM E5.59 0-34 10yr 4/4 SiLoCl Water; NCM	£5.56				
E5.58 0-32 10yr 4/4 SiLoCl Water; NCM E5.59 0-34 10yr 4/4 SiLoCl Water; NCM	55.55				
E5.59 0-34 10yr 4/4 SiLoCl Water; NCM					
E5.60 0-35 10yr 4/4 SiLoCl Water; NCM					
	E5.60	0-35	10yr 4/4	SiLoCl	Water; NCM

28-38 10yr 5/2 SiLo NCM E5.62 0-25 10yr 4/2 SiLo NCM 25-35 10yr 5/2 SiLo NCM E5.63 0-20 10yr 4/2 SiLo Water; NCM E5.64 0-10 10yr 4/2 SiLo Water; NCM E5.65 0-10 10yr 4/2 SiLo Water; NCM E5.66 0-28 10yr 4/2 SiLo Water; NCM E5.67 0-31 10yr 4/2 SiLo NCM E5.68 0-28 10yr 4/2 SiLo NCM E5.68 0-28 10yr 4/2 SiLo NCM E5.68 0-28 10yr 5/2 SiLo NCM	EE /4	0.00	140 4/0	0.11	Inou
Fb.62	E5.61				
25.36	==				
Fa.63	E5.62				
E6.64					
E6.65 0-10 10y 4/2 SILO Water NCM F5.66 0-28 10y 4/2 SILO Water NCM E5.67 0-31 10y 4/2 SILO Water NCM E5.67 0-31 10y 4/2 SILO NCM E5.68 0-28 10y 4/2 SILO NCM E5.69 0-38 10y 4/2 SILO NCM E5.69 0-31 10y 4/2 SILO NCM E5.69 0-31 10y 4/2 SILO NCM E5.69 0-31 10y 4/2 SILO NCM E5.70 0-28 10y 4/2 SILO NCM E5.71 0-31 10y 4/2 SILO NCM E5.72 0-33 10y 4/2 SILO NCM E5.73 0-34 10y 4/2 SILO NCM E5.74 0-34 10y 4/2 SILO NCM E5.75 0-25 10y 4/2 SILO NCM E5.76 0-28 10y 4/2 SILO NCM E5.77 0-25 10y 4/2 SILO NCM E5.78 0-25 10y 4/2 SILO NCM E5.79 0-33 10y 4/2 SILO NCM E5.70 0-28 10y 4/2 SILO NCM E5.71 0-31 10y 4/2 SILO NCM E5.72 0-33 10y 4/2 SILO NCM E5.73 0-24 10y 4/2 SILO NCM E5.74 0-24 10y 4/2 SILO NCM E5.75 0-25 10y 4/2 SILO NCM E5.76 0-28 10y 5/2 SILO NCM E5.77 0-25 10y 5/2 SILO NCM E5.78 0-25 10y 4/2 SILO NCM E5.79 0-39 10y 5/2 SILO NCM E5.80 0-35 10y 4/2 SILO NCM E5.80 0-30 10y 4/2 SILO NCM					
E666 0.28 10yr 4/2 SILO Water: NCM					
28.38			10yr 4/2		
E5.67	E5.66				· ·
			10yr 5/4		
E5.68	E5.67	0-31			
28-38		31-41	10yr 5/2	SiLo	NCM
E5.69	E5.68	0-28	10yr 4/2	SiLo	NCM
E5.69		28-38	10yr 5/2	SiLo	NCM
31-41 10yr 5/2 SiLo NCM	E5.69			SiLo	NCM
F5.70		31-41		SiLo	NCM
E5.71	E5.70	0-28			Water; NCM
SILO					NCM
E5.72	-				
E5.73 0.24 10yr 4/2 SiLo Water: NCM E5.74 0.24 10yr 4/2 SiLo NCM E5.75 0.25 10yr 5/2 SiLo NCM E5.76 0.28 10yr 5/2 SiLo NCM E5.76 0.28 10yr 4/2 SiLo NCM E5.77 0.28 10yr 4/2 SiLo NCM E5.77 0.25 10yr 4/2 SiLo NCM E5.78 0.28 10yr 5/2 SiLo NCM E5.78 0.28 10yr 5/2 SiLo NCM E5.79 0.29 10yr 5/2 SiLo NCM E5.79 0.29 10yr 5/2 SiLo NCM E5.80 0.35 10yr 4/2 SiLo NCM E5.81 0.37 10yr 4/2 SiLo NCM E5.80 0.35 10yr 4/2 SiLo NCM E5.81 0.37 10yr 4/2 SiLo NCM E5.82 <t< td=""><td>E5.72</td><td></td><td></td><td></td><td></td></t<>	E5.72				
E5.74					
E5.75					
E5.75					
E5.76	F5 75				
E5.76 0.28 10yr 4/2 SiLo NCM 28.38 10yr 5/2 SiLo NCM 25.35 10yr 4/2 SiLo NCM 25.35 10yr 5/2 SiLo NCM 25.78 0.28 10yr 4/2 SiLo NCM E5.78 0.28 10yr 4/2 SiLo NCM 28.38 10yr 5/2 SiLo NCM 28.38 10yr 5/2 SiLo NCM 28.38 10yr 5/2 SiLo NCM 29.39 10yr 4/2 SiLo NCM E5.80 0.35 10yr 4/2 SiLo NCM E5.81 0.37 10yr 4/2 SiLo NCM E5.82 0.30 10yr 4/2 SiLo NCM E5.83 0.30 10yr 4/2 SiLo NCM E5.83 0.30 10yr 4/2 SiLo NCM E5.84 0.25 3/4 SiLo NCM E5.85 0.34 10yr 4/2 SiLo NCM E5.86 0.25 10yr 4/2 SiLo NCM E5.87 0.25 10yr 4/2 SiLo NCM E5.88 0.340 10yr 4/2 SiLo NCM E5.89 0.35 10yr 4/2 SiLO NCM E5.80 0.36 10yr 4/2 SiLO NCM E5.80 0.25 10yr 4/2 SiLO NCM E5.80 0.25 10yr 4/2 SiLO NCM E5.80 0.30 10yr 4/2 SiLO NCM E5.90 0.30 10yr 4/2 SiLO NCM E5.90 0.30 10yr 4/2 SiLO NCM	20.70				
28-38	F5 76				
E5.77	L0.70				
E5.78	F5 77				
E5.78 0-28 10yr 4/2 SiLo NCM 28-38 10yr 5/2 SiLo NCM 5.79 0-29 10yr 4/2 SiLo NCM 29-39 10yr 5/2 SiLo NCM E5.80 0-35 10yr 4/2 SiLo NCM E5.81 0-37 10yr 4/2 SiLo NCM E5.82 0-30 10yr 4/2 SiLo NCM E5.83 0-30 10yr 4/2 SiLo NCM E5.83 0-30 10yr 4/2 SiLo NCM E5.84 0-25 10yr 4/2 SiLo NCM E5.84 0-25 10yr 4/2 SiLo NCM E5.85 0-34 10yr 4/2 SiLo NCM E5.86 0-25 10yr 4/2 SiLo NCM E5.87 0-25 10yr 4/2 SiLo NCM E5.88 0-30 10yr 4/2 SiLo NCM E5.89 0-21 10yr 4/2 Si	L3.77			Silo	
28-38 10yr 5/2 SiLo NCM	F5 78			Silo	
E5.79 0-29 10yr 4/2 SiLo NCM E5.80 0-35 10yr 4/2 SiLo NCM E5.81 0-37 10yr 4/2 SiLo NCM B5.81 0-37 10yr 4/2 SiLo NCM B5.82 0-30 10yr 4/2 SiLo NCM B5.83 0-30 10yr 4/2 SiLo NCM B5.83 0-30 10yr 4/2 SiLo NCM B5.84 0-25 10yr 4/2 SiLo NCM B5.84 0-25 10yr 4/2 SiLo NCM B5.85 0-34 10yr 4/2 SiLo NCM B5.85 0-34 10yr 4/2 SiLo NCM B5.86 0-25 10yr 4/2 SiLo NCM B5.87 0-25 10yr 4/2 SiLo NCM B5.88 0-30 10yr 4/2 SiLo NCM B5.89 0-21 10yr 4/2 SiLo NCM B5.90 0-30<	L3.70				
E5.80	F5 70				
E5.80 0-35 10yr 4/2 SiLo Water: NCM E5.81 0-37 10yr 4/2 SiLo NCM 37-47 2.5y 3/4 SiLo NCM E5.82 0-30 10yr 4/2 SiLo NCM E5.83 0-30 10yr 4/2 SiLo NCM E5.83 0-30 10yr 4/2 SiLo NCM E5.84 0-25 10yr 4/2 SiLo NCM E5.85 0-34 10yr 4/2 SiLo NCM E5.85 0-34 10yr 4/2 SiLo NCM E5.86 0-25 10yr 4/2 SiLo NCM E5.87 0-25 10yr 4/2 SiLo NCM E5.88 0-30 10yr 4/2 SiLo NCM E5.89 0-21 10yr 4/2 SiLo NCM E5.90 0-30 10yr 4/2 SiLo NCM E5.91 0-21 10yr 4/2 SiLo NCM E5.91 0-21 <t< td=""><td>L3.77</td><td></td><td></td><td></td><td></td></t<>	L3.77				
E5.81 0-37 10 yr 4/2 yr 4/2 yr 5ilo NCM 87.47 2.5y 3/4 yr 5ilo NCM E5.82 0-30 10 yr 4/2 yr 5ilo NCM 85.83 0-30 10 yr 4/2 yr 5ilo NCM 85.83 0-30 10 yr 4/2 yr 5ilo NCM 85.84 0-25 yr 3/4 yr 5ilo NCM 85.85 0-34 yr 10 yr 4/2 yr 10 yr	E5 90				
Silo					
E5.82 0-30 10yr 4/2 SiLo NCM 80.40 2.5y 3/4 SiLo NCM E5.83 0-30 10yr 4/2 SiLo NCM E5.84 0-25 10yr 4/2 SiLo NCM E5.84 0-25 10yr 4/2 SiLo NCM E5.85 0.34 10yr 4/2 SiLo NCM E5.85 0.34 10yr 4/2 SiLo NCM E5.86 0.25 10yr 4/2 SiLo NCM E5.87 0.25 10yr 4/2 SiLo NCM E5.88 0.30 10yr 4/2 SiLo NCM E5.89 0.21 10yr 4/2 SiLo NCM E5.89 0.21 10yr 4/2 SiLo NCM E5.90 0.30 10yr 4/2 SiLo NCM E5.91 0.21 10yr 4/2 SiLo NCM E5.92 0.24 10yr 4/2 SiLo NCM E5.93 0.22 10yr	LJ.01				
Silo	EE 00				
E5.83 0-30 10yr 4/2 SiLo NCM 80.40 2.5y 3/4 SiLo NCM E5.84 0-25 10yr 4/2 SiLo NCM E5.85 0-34 10yr 4/2 SiLo NCM E5.86 0-25 10yr 4/2 SiLo NCM E5.87 0-25 10yr 4/2 SiLo NCM E5.88 0-30 10yr 4/2 SiLo NCM E5.89 0-21 10yr 4/2 SiLo NCM E5.90 0-30 10yr 4/2 SiLo NCM E5.91 0-21 10yr 4/2 SiLo NCM E5.92 0-24 10yr 4/2 SiLo NCM E5.93 0-22 10yr 4/2 SiLo NCM	L3.02				
30-40 2.5y 3/4 SiLo NCM	LE 03				
E5.84 0-25 10yr 4/2 SiLo NCM 25-35 2.5y 3/4 SiLo NCM E5.85 0-34 10yr 4/2 SiLo NCM 84-44 2.5y 3/4 SiLo NCM E5.86 0-25 10yr 4/2 SiLo NCM E5.87 0-25 10yr 4/2 SiLo NCM E5.88 0-30 10yr 4/2 SiLo NCM E5.89 0-30 10yr 4/2 SiLo NCM E5.89 0-21 10yr 4/2 SiLo NCM E5.90 0-30 10yr 4/2 SiLo NCM E5.91 0-21 10yr 4/2 SiLo NCM E5.92 0-24 10yr 4/2 SiLo NCM E5.93 0-22 10yr 4/2 S	L3.03				
25-35 2.5y 3/4 SiLo NCM E5.85 0-34 10yr 4/2 SiLo NCM 34-44 2.5y 3/4 SiLo NCM E5.86 0-25 10yr 4/2 SiLo Water; NCM E5.87 0-25 10yr 4/2 SiLo NCM 25-35 2.5y 3/4 SiLo NCM E5.88 0-30 10yr 4/2 SiLo NCM E5.89 0-21 10yr 4/2 SiLo NCM E5.90 0-30 10yr 4/2 SiLo NCM E5.91 0-21 10yr 4/2 SiLo NCM E5.92 0-24 10yr 4/2 SiLo NCM E5.93 0-22 10yr 4/2 SiLo NCM	LE 04				
E5.85 0-34 10yr 4/2 SiLo NCM E5.86 0-25 10yr 4/2 SiLo Water; NCM E5.87 0-25 10yr 4/2 SiLo NCM E5.88 0-30 10yr 4/2 SiLo NCM E5.89 0-30 10yr 4/2 SiLo NCM E5.89 0-21 10yr 4/2 SiLo NCM E5.90 0-30 10yr 4/2 SiLo NCM E5.91 0-21 10yr 4/2 SiLo NCM E5.91 0-21 10yr 4/2 SiLo NCM E5.92 0-24 10yr 4/2 SiLo NCM E5.93 0-22 10yr 4/2 SiLo NCM	E3.84				
34-44 2.5y 3/4 SiLo NCM	LE OE				
E5.86 0-25 10yr 4/2 SiLo Water; NCM E5.87 0-25 10yr 4/2 SiLo NCM 25-35 2.5y 3/4 SiLo NCM E5.88 0-30 10yr 4/2 SiLo NCM E5.89 0-21 10yr 4/2 SiLo NCM E5.90 0-30 10yr 4/2 SiLo NCM E5.91 0-21 10yr 4/2 SiLo NCM E5.91 0-21 10yr 4/2 SiLo NCM E5.92 0-24 10yr 4/2 SiLo NCM E5.92 0-24 10yr 4/2 SiLo NCM E5.93 0-22 10yr 4/2 SiLo NCM E5.93 0-22 10yr 4/2 SiLo NCM E5.93 0-22 10yr 4/2 SiLo NCM	ĽU.0U				
E5.87 0-25 10yr 4/2 SiLo NCM E5.88 0-30 10yr 4/2 SiLo NCM E5.88 0-30 10yr 4/2 SiLo NCM E5.89 0-21 10yr 4/2 SiLo NCM E5.90 0-30 10yr 4/2 SiLo NCM E5.91 0-21 10yr 4/2 SiLo NCM E5.92 0-24 10yr 4/2 SiLo NCM E5.92 0-24 10yr 4/2 SiLo NCM E5.93 0-22 10yr 4/2 SiLo NCM E5.93 0-22 10yr 4/2 SiLo NCM NCM NCM NCM NCM	EE 04				
25-35					
E5.88 0-30 10yr 4/2 SiLo NCM 30-40 2.5y 3/4 SiLo NCM E5.89 0-21 10yr 4/2 SiLo NCM E5.90 0-30 10yr 4/2 SiLo Water; NCM E5.91 0-21 10yr 4/2 SiLo NCM E5.92 0-24 10yr 4/2 SiLo NCM E5.92 0-24 10yr 4/2 SiLo NCM E5.93 0-22 10yr 4/2 SiLo NCM E5.93 0-22 10yr 4/2 SiLo NCM E5.93 0-22 10yr 4/2 SiLo NCM NCM NCM NCM NCM	Ľ0.8/				
30-40 2.5y 3/4 SiLo NCM	FF 00				
E5.89 0-21 10yr 4/2 SiLo NCM E5.90 0-30 10yr 4/2 SiLo Water; NCM E5.91 0-21 10yr 4/2 SiLo NCM E5.92 0-24 10yr 4/2 SiLo NCM E5.92 0-24 10yr 4/2 SiLo NCM E5.93 0-22 10yr 4/2 SiLo NCM E5.93 0-22 10yr 4/2 SiLo NCM E5.93 0-22 10yr 4/2 SiLo NCM NCM NCM NCM NCM	£5.88				
21-31 2.5y 3/4 SiLo NCM E5.90 0-30 10yr 4/2 SiLo Water; NCM E5.91 0-21 10yr 4/2 SiLo NCM 21-31 2.5y 3/4 SiLo NCM E5.92 0-24 10yr 4/2 SiLo NCM E5.93 0-22 10yr 4/2 SiLo NCM E5.93 0-22 10yr 4/2 SiLo NCM E5.93 0-22 10yr 4/2 SiLo NCM NCM NCM NCM NCM	EE 00				
E5.90 0-30 10yr 4/2 SiLo Water; NCM E5.91 0-21 10yr 4/2 SiLo NCM 21-31 2.5y 3/4 SiLo NCM E5.92 0-24 10yr 4/2 SiLo NCM 24-34 2.5y 3/4 SiLo NCM E5.93 0-22 10yr 4/2 SiLo NCM E5.93 22-32 2.5y 3/4 SiLo NCM	E5.89				
E5.91 0-21 10yr 4/2 SiLo NCM 21-31 2.5y 3/4 SiLo NCM E5.92 0-24 10yr 4/2 SiLo NCM 24-34 2.5y 3/4 SiLo NCM E5.93 0-22 10yr 4/2 SiLo NCM 22-32 2.5y 3/4 SiLo NCM	EE 00				
21-31 2.5y 3/4 SiLo NCM E5.92 0-24 10yr 4/2 SiLo NCM 24-34 2.5y 3/4 SiLo NCM E5.93 0-22 10yr 4/2 SiLo NCM 22-32 2.5y 3/4 SiLo NCM 22-32 2.5y 3/4 SiLo NCM Comparison of the product					
E5.92 0-24 10yr 4/2 SiLo NCM 24-34 2.5y 3/4 SiLo NCM E5.93 0-22 10yr 4/2 SiLo NCM 22-32 2.5y 3/4 SiLo NCM	E5.91				
24-34 2.5y 3/4 SiLo NCM E5.93 0-22 10yr 4/2 SiLo NCM 22-32 2.5y 3/4 SiLo NCM	FF.00				
E5.93 0-22 10yr 4/2 SiLo NCM 22-32 2.5y 3/4 SiLo NCM	E5.92				
22-32 2.5y 3/4 SiLo NCM	EE 02				
	E5.93				
E5.94 0-31 10yr 4/2 SiLo NCM	EE 0 :				
	E5.94	0-31	10yr 4/2	SiLo	NCM

	31-41	2 Ev 2/4	SiLo	NCM
E5.95	0-20	2.5y 3/4 10yr 4/2	SiL0 SiL0	NCM
E0.90	20-30	2.5y 3/4	SiLo	NCM
TE 04	0-27		SiL0 SiL0	Water; NCM
E5.96 E5.97	0-27	10yr 4/2	SiL0	NCM
E3.97		10yr 4/2	SiLo	NCM
TE 00	34-44	2.5y 3/4	SiLo	NCM
E5.98	0-25	10yr 4/2	SiLo	NCM
E5.99	25-35 0-27	2.5y 3/4	SiLo	NCM
E3.99	27-37	10yr 4/2 2.5y 3/4	SiL0 SiL0	NCM
E5.100	0-34	10yr 4/2	SiLo	NCM
E3.100	34-44	2.5y 3/4	SiLo	NCM
F1.01	0-18	10yr 4/3	SiLo	NCM
1 1.01	18-32	10yr 4/3	SiLo	NCM
F1.02	0-28	10yr 5/4	SalO	Rocks; NCM
F1.02	0-20	10yr 3/4 10yr 4/3	SiLo	NCM
F 1.03	30-40	10yr 4/3	SiCILo	NCM
F1.04	0-26	10yr 3/6 10yr 4/3	SaCILo	NCM
F 1.U4		10yr 4/3	SaCILo	NCM
Γ1 ΛΕ	26-36			
F1.05	0-22 22-32	10yr 4/3	SaCILo SaCILo	NCM NCM
Γ1 04		10yr 5/6	Salo	Rocks; NCM
F1.06 F1.07	0-27 0-21	10yr 5/3	SiLo	'
F1.U7	21-34	10yr 4/4 10yr 4/2	SiLo	NCM NCM
Γ1.00			SiL0 SiL0	NCM
F1.08	0-29 29-39	10yr 4/3	SiL0 SiL0	NCM
F1.09	29-39 0-16	10yr 6/3	SiL0 SiL0	NCM
F1.09	16-30	10yr 4/3 10yr 5/6	SiL0	NCM
F1.10	0-23	10yr 3/6	SiLo	Rocks; NCM
F1.10	0-23	10yr 4/4 10yr 4/3	SaCILo	NCM
F 1.11	27-37	10yr 4/3	SaCILo	NCM
F1.12	0-31	10yr 4/3	SiLo	Water; NCM
F1.13	0-31	10yr 4/3	SiLo	Rocks; NCM
F1.14	0-31	10yr 4/3	SaCILo	NCM
1 1.14	31-41	10yr 5/4	SaCILo	NCM
F1.15	0-32	10yr 4/4	SiLo	NCM
1 1.15	32-42	10yr 5/4	SiCILo	NCM
F1.16	0-35	10yr 4/3	SiLo	NCM
1 1.10	35-45	10yr 4/3	SiLo	NCM
F1.17	0-22	10yr 4/3	SiLo	NCM
1 1.17	22-42	10yr 5/6	SiLo	NCM
F1.18	0-19	10yr 4/4	SiLo	NCM
1.10	19-29	10yr 5/6	SiLo	NCM
F1.19	0-24	10yr 4/3	SiLo	NCM
1 1.17	24-34	10yr 5/6	SiCILo	NCM
F1.20	0-24	10yr 4/3	SaCILo	NCM
1 1.4U	24-34	10yr 4/3	SaCILo	NCM
F1.21	0-26	10yr 5/3	Salo	NCM
1 1.41	26-36	10yr 5/4	SiLo	NCM
F1.22	0-22	10yr 4/3	SaCILo	NCM
1 1.44	22-32	10yr 5/4	SaCILo	NCM
F1.23	0-24	10yr 4/3	SiLo	NCM
1 1.4J	24-36	10yr 5/6	SiLo	NCM
F1.24	0-22	10yr 4/4	SiLo	NCM
1 1.47	22-32	10yr 5/6	SiLo	NCM
F1.25	0-30	10yr 4/3	SiLo	NCM
1 1.4J	30-40	10yr 5/6	SiCILo	NCM
F1.26	0-27	10yr 4/3	SiLo	NCM
1 1.20	U-Z1	1091 4/3	JILU	INOINI

	27-37	10yr 6/4	SiLo	NCM
F1.27	0-32	10yr 4/4	SiLo	NCM
Γ1.21	32-42	10yr 4/4	SiCILo	NCM
F1.28	0-33	10yr 4/3	SaCILo	NCM
F1.20				NCM
Γ1 20	33-43	10yr 5/6	SaCILo	
F1.29	0-20	10yr 4/4	SiLo	NCM
Γ1 20	20-30	10yr 5/6	SiLo SiLo	NCM NCM
F1.30	0-40	10yr 4/3		NCM NCM
F1.31	40-50 0-20	10yr 5/6	SiCILo	NCM NCM
F1.31		10yr 5/3	SaLo SiLo	NCM NCM
F1 22	20-31 0-17	10yr 5/2		NCM NCM
F1.32		10yr 4/3	SaCILo	NCM NCM
	17-34	10yr 5/4	SaCILo	NCM
F1 22	34-44	10yr 5/6	SaCILo	NCM NCM
F1.33	0-25	10yr 4/3	SiLo	NCM NCM
T1 04	25-35	10yr 6/3	SiLo	NCM
F1.34	0-26	10yr 4/4	SiLo	NCM NCM
F1 0F	26-36	10yr 5/6	SiLo	NCM NOM
F1.35	0-35	10yr 4/4	SiLo	NCM
E1 0/	35-45	10yr 5/4	SiCILo	NCM
F1.36	0-18	10yr 4/3	SiLo	NCM
E4.07	18-30	10yr 5/6	SiLo	NCM
F1.37	0-26	10yr 4/3	SiLo	NCM
= 1 0 0	26-36	10yr 6/3	SiLo	NCM
F1.38	0-27	10yr 4/6	SiLo	NCM
	27-37	10yr 5/6	SiLo	NCM
F1.39	0-35	10yr 4/3	SiLo	NCM
	35-45	10yr 5/6	SICLLo	NCM
F1.40	0-19	10yr 4/3	SaCILo	NCM
	19-29	10yr 5/6	SaCILo	NCM
F1.41	0-36	10yr 5/3	SiLo	1 pc transferprint; stopped by rocks
F1.42	0-19	10yr 4/4	SiLo	NCM
	19-29	10yr 5/6	SiLo	NCM
F1.43	0-33	10yr 4/4	SiLo	1 pc whiteware, 1 pc earthenware, 1 pc redware
	33-43	10yr 5/4	SiCILo	NCM
F1.44	0-22	10yr 4/3	SILo	1 pc whiteware
	22-40	10yr 5/6	SiLo	NCM
F1.45	0-33	10yr 4/3	SiLo	1 pc whiteware
	33-43	10yr 5/6	SiLo	NCM
F1.46	0-30	10yr 4/3	SiLo	NCM
	30-40	10yr 5/6	SiCllo	NCM
F1.47	0-28	10yr 4/4	SILO	NCM
	28-38	10yr 5/6	SiLo	NCM
F1.48	0-28	10yr 4/3	SaCILo	NCM
	28-38	10yr 5/6	SaCILo	NCM
F1.49	0-40	10yr 4/3	SiLo	NCM
	40-50	10yr 6/8	SiLo	NCM
F1.50	0-25	10yr 4/6	SILo	1 pc glazed redware
	25-35	10yr 5/6	SiLo	NCM
F1.51	0-30	10ýr 4/3	SiLo	NCM
	30-40	10ýr 6/3	SiLo	NCM
F1.52	0-29	10ýr 4/4	SaCILo	NCM
	29-39	10yr 5/6	SaCILo	NCM
F1.53	0-18	10yr 4/3	SiLo	1 pc glazed redware
	18-39	10yr 5/6	SiLo	NCM
F1.54	0-38	10yr 4/4	SiLo	1 pc whiteware
	38-48	10yr 5/4	SiCILo	NCM
F1.55	0-36	10yr 5/3	SiLo	NCM
		- /: -/0		

	36-48	10yr 5/4	SiLo	1 pc blue whiteware, 1 pc whiteware body
		<u> </u>		3 pc brick, 1 pc glazed redware, 1 pc clear bottle glass, 1 pc
F1.56	0-31	10yr 4/4	SiLo	green bottle glass, 3 pc whiteware
	31-41	10yr 5/6	SiLo	NCM
F1.57	0-29	10yr 4/3	SiLo	3 pc whiteware
	29-39	10yr 6/3	SiLo	NCM
F1.58	0-27	10yr 4/4	SaCILo	2 pc whiteware
	27-37	10yr 5/6	SaCILo	NCM
F1.59	0-34	10ýr 4/3	SiLo	NCM
	34-44	10yr 5/6	SiLo	NCM
F1.60	0-18	10yr 4/3	SiLo	1 pc wire nail, 1 pc flat glass
	18-40	10yr 5/6	SiLo	NCM
F1.61	0-36	10ýr 4/4	SiLo	NCM
	36-48	10yr 5/6	SiCILo	NCM
F1.62	0-36	10ýr 4/4	SiLo	1 pc pearlware
	36-46	10yr 5/6	SiLo	NCM
F1.63	0-32	10yr 4/3	SiLo	NCM
	32-42	10yr 6/3	SiLo	NCM
F1.64	0-35	10yr 4/3	SiLo	NCM
	35-45	10yr 6/8	SiLo	NCM
F1.65	0-30	10yr 4/4	SaCILo	NCM
	30-40	10yr 5/6	SaCILo	NCM
F1.66	0-20	10yr 4/4	SiLo	NCM
	20-34	10yr 5/6	SiLo	NCM
F1.67	0-24	10yr 5/3	SiLo	NCM
	24-37	10yr 5/6	SiLo	NCM
F1.68	0-34	10yr 4/4	SiLo	NCM
	34-44	10yr 5/4	SiCILo	NCM
F1.69	0-18	10yr 4/4	SaCILo	NCM
	18-28	10yr 5/6	SaCILo	NCM
F1.70	0-25	10yr 4/3	SiLo	NCM
	25-35	10yr 6/8	SiLo	NCM
F1.71	0-16	10yr 6/5	SiLo	NCM
	16-28	10yr 6/6	SiLo	NCM
F1.72	0-34	10yr 4/3	SiLo	NCM
	34-44	10yr 6/3	SiLo	NCM
F1.73	0-36	10yr 5/3	SiLo	Rocks; NCM
F1.74	0-25	10yr 4/4	SiLo	NCM
	25-35	10yr 5/6	SiLo	NCM
F1.75	0-36	10yr 4/4	SiLo	NCM
	36-46	10yr 5/4	SiCllo	NCM
F1.76	0-30	10yr 4/3	SiLo	NCM
-	30-40	10yr 6/8	SiLo	NCM
F1.77	0-18	10yr 4/3	SiLo	NCM
	18-32	10yr 5/6	SiLo	NCM
F1.78	0-26	10yr 4/4	SaCILo	NCM
	26-36	10yr 5/6	SaCILo	NCM
F1.79	0-34	10yr 5/3	SiLo	Rocks; NCM
F1.80	0-34	10yr 4/3	SiLo	NCM
	34-44	10yr 6/3	SiLo	NCM
F1.81	0-38	10yr 4/6	SiLo	NCM
	38-48	10yr 5/6	SiLo	NCM
F1.82	0-36	10yr 4/4	SiLo	NCM
	36-46	10yr 5/6	SiLo	NCM
F1.83	0-36	10yr 4/3	SiLo	NCM
	36-46	10yr 6/8	SiLo	NCM
F1.84	0-30	10yr 5/3	SiLo	Rocks; NCM
F1.85	0-16	10yr 4/3	SiLo	NCM
. 1.00	0 10	10 110	0,20	p. 1000

	1/ 22	10 51/	CII -	NIONA
E4.07	16-32	10yr 5/6	SiLo	NCM
F1.86	0-22	10yr 4/4	SaCILo	NCM
	2-32	10yr 5/6	SaCILo	NCM
F1.87	0-27	10yr 4/3	SiLo	NCM
	27-37	10yr 6/3	SiLo	NCM
F1.88	0-35	10yr 4/4	SiLo	NCM
	35-45	10yr 5/4	SiCllo	NCM
F1.89	0-24	10yr 4/6	SiLo	NCM
	24-34	10yr 5/6	SiLo	NCM
F1.90	0-27	10yr 4/3	SiLo	NCM
	27-37	10yr 6/8	SiLo	NCM
F1.91	0-26	10yr 4/4	SaCILo	NCM
	26-36	10yr 5/6	SaCILo	NCM
F1.92	0-34	10yr 4/4	SiLo	NCM
	34-44	10yr 5/4	SiCILo	NCM
F1.93	0-32	10yr 4/3	SiLo	NCM
	32-42	10yr 6/3	SiLo	NCM
F1.94	0-24	10yr 5/3	SiLo	NCM
	24-36	10yr 5/4	SaLo	NCM
F1.95	0-29	10yr 4/3	SiLo	NCM
	29-39	10ýr 6/8	SiLo	NCM
F1.96	0-29	10ýr 4/6	SiLo	NCM
	29-39	10ýr 5/6	SiLo	NCM
F1.97	0-27	10ýr 4/4	SaCILo	NCM
	27-37	10yr 5/6	SaCILo	NCM
F1.98	0-34	10ýr 4/4	SiLo	NCM
	34-44	10ýr 5/4	SiCILo	NCM
F1.99	0-34	10yr 4/3	SiLo	NCM
	34-44	10ýr 6/3	SiLo	NCM
F1.100	0-25	10yr 4/3	SiLo	NCM
	25-35	10ýr 6/8	SiLo	NCM
F2.01	0-33	10yr 4/4	SiLo	NCM
	33-43	10yr 5/4	SiCILo	NCM
F2.02	0-38	10yr 4/4	SiLo	NCM
	38-48	10yr 5/4	SiCILo	NCM
F2.03	0-40	10yr 4/4	SiLo	1 pc whiteware, 1 pc nail
	40-50	10yr 5/8	SiCILo	NCM
F2.04	0-38	10yr 4/4	SiLo	NCM
	38-48	10yr 5/8	SiCILo	NCM
F2.05	0-36	10yr 4/4	SiLo	NCM
F2.06	0-31	10yr 4/4	SiCILo	NCM
	31-41	10yr 6/4	SiCILo	NCM
F2.07	0-33	10yr 4/4	SiCILo	NCM
	33-43	10yr 6/4	SiCILo	NCM
F2.08	0-24	10yr 4/4	SiCILo	NCM
	24-34	10yr 6/4	SiCILo	NCM
F2.09	0-29	10yr 4/4	SiCILo	NCM
	29-39	10yr 6/4	SiCILo	NCM
F2.10	0-27	10yr 4/3	SiCILo	NCM
	27-37	10yr 6/4	SiCILo	NCM
F2.11	0-16	10yr 4/4	SaCILo	NCM
	16-26	7.5yr 5/4	SaCILo	NCM
F2.12	0-19	10yr 4/3	SaCILo	NCM
	19-29	10ýr 5/4	SaCILo	NCM
F2.13	0-22	10ýr 4/3	SaCILo	NCM
	22-32	10yr 5/4	SaCILo	NCM
F2.14	0-34	10yr 4/3	SaCILo	NCM
	34-44	10yr 6/4	SaCILo	NCM
	-			

Factor State Copyright State Copyright State Copyright Copyrig	F2.15	0-35	10yr 4/3	SaCILo	NCM
F.16	FZ.10				
F2.17	F2 16				
28-38					
F218	FZ.17				
F219	F2 10				
33.443					
F220	F2.19				
33 48 10yr 544 SLCL	F2 20				
F2.21	F 2.20				
18-28 10yr 5/6 SIL	F0 01				
F2 22	F Z. Z I				
23-33	F2 22				
F2.23	F Z.ZZ				
20-32	F0.00				
F2 24	F 2.23				
26-36 10yr 6/6 SaCILO NCM	F0.04				
F2.25	F 2.24				
F2.26	F0.0F				
F2.26	F 2.25				
Page	F2 24				
F2.27 0-28 10yr 4/3 SiLo NCM 28-38 10yr 5/4 SiCollo NCM F2.28 0-36 10yr 4/4 SiLo NCM 36-46 10yr 5/8 SiCillo NCM F2.29 0-30 10yr 4/4 SiLo NCM F2.29 10yr 5/4 SiCillo NCM F2.30 0-22 10yr 4/3 SiLo NCM F2.31 0-50 10yr 4/4 SiLo NCM F2.33 0-50 10yr 4/4 SiLo NCM F2.33 0-50 10yr 4/4 SiLo NCM F2.33 0-50 10yr 4/4 SiLo NCM F2.34 0-25 10yr 4/4 SiLo NCM F2.35 0-20 10yr 4/4 SiLo NCM F3.30 0-25 10yr 4/4 SiLo NCM F3.01 0-25 10yr 4/4 SiLo NCM F3.02 0-27 10yr 4/4 SiLo	F2.26				
28-38 10yr 5/4 SiLo NCM	E0.07				
Page 1	F2.27				
F2.28					
Sich	F0.00				
F2.29 0-30 10yr 4/4 SiLo NCM 30-40 10yr 5/4 SiCILo NCM F2.30 0-22 10yr 4/3 SiLo NCM 22-32 10yr 5/3 SiLo NCM F2.31 0-50 10yr 4/4 SiLo NCM F2.32 0-50 10yr 4/4 SiLo NCM F2.33 0-50 10yr 4/4 SiLo NCM F2.34 0-25 10yr 4/4 SiLo NCM F2.35 0-20 10yr 4/4 SiLo NCM F3.01 0-25 10yr 4/4 SiLo NCM F3.01 0-25 10yr 4/4 SiLo NCM F3.02 0-27 10yr 4/4 SiLo NCM F3.03 0-27 10yr 4/4 SiLo NCM F3.04 0-22 10yr 4/4 SiLo NCM F3.05 0-27 10yr 4/4 SiLo NCM F3.06 0-37 10yr 5/6 SiLo NCM F3.07 0-29 10yr 4/4 SiLo NCM F3.08 0-30 10yr 5/6 SiLo NCM F3.09 0-27 10yr 4/4 SiLO NCM F3.00 0-29 10yr 4/4 SiLO NCM F3.00 0-29 10yr 4/4 SiLO NCM F3.00 0-29 10yr 4/4 SiLO NCM F3.00 0-37 10yr 5/6 SiLO NCM F3.00 0-39 10yr 5/6 SiLO NCM F3.00 0-29 10yr 4/4 SiLO NCM	F2.28				
F2.30	F0.00				
F2.30	F2.29				
Page 1	E0.00				
F2.31 0-50 10yr 4/4 SiLo NCM F2.32 0-50 10yr 4/4 SiLo NCM F2.33 0-50 10yr 4/4 SiLo NCM F2.34 0-25 10yr 4/4 SiLo NCM F2.35 0-20 10yr 4/4 SiLo NCM F2.36 0-20 10yr 4/4 SiLo NCM F3.01 0-25 10yr 4/4 SiLo NCM F3.01 0-25 10yr 4/4 SiLo NCM F3.02 0-27 10yr 4/4 SiLo NCM F3.02 0-27 10yr 4/4 SiLo NCM F3.03 0-27 10yr 4/4 SiLo NCM F3.04 0-22 10yr 4/4 SiLo NCM F3.05 0-22 10yr 4/4 SiLo NCM F3.06 0-23 10yr 5/6 SiLo NCM F3.07 0-29 10yr 4/4 SiLo NCM F3.08 0-30<	F2.30				
F2.32	E0.04				
F2.33				SILO	
F2.34 0-25 10yr 4/4 SiLo Rocks; NCM F2.35 0-20 10yr 4/4 SiLo NCM F3.01 0-25 10yr 4/4 SiLo NCM F3.02 0-27 10yr 5/6 SiLo NCM F3.02 0-27 10yr 5/6 SiLo NCM F3.03 0-27 10yr 4/4 SiLo NCM F3.04 0-27 10yr 4/4 SiLo NCM F3.05 0-22 10yr 4/4 SiLo NCM F3.05 0-22 10yr 5/6 SiLo NCM F3.06 0-37 10yr 5/6 SiLo NCM F3.06 0-37 10yr 4/4 SiLo NCM F3.07 0-29 10yr 4/4 SiLo NCM F3.08 0-30 10yr 5/6 SiLo NCM F3.09 0-25 10yr 4/4 SiLo NCM F3.09 0-25 10yr 4/4 SiLo NCM F3.10 <t< th=""><td></td><td></td><td></td><td>SIL0</td><td></td></t<>				SIL0	
F2.35 0-20 10yr 4/4 SiLo NCM F3.01 0-25 10yr 4/4 SiLo NCM F3.01 0-25 10yr 4/4 SiLo NCM F3.02 0-27 10yr 5/6 SiLo NCM F3.02 0-27 10yr 4/4 SiLo NCM F3.03 0-27 10yr 4/4 SiLo NCM F3.03 0-27 10yr 5/6 SiLo NCM F3.04 0-22 10yr 4/4 SiLo NCM F3.04 0-22 10yr 5/6 SiLo NCM F3.05 0-22 10yr 4/4 SiLo NCM F3.06 0-37 10yr 4/4 SiLo NCM F3.06 0-37 10yr 4/4 SiLo NCM F3.07 0-29 10yr 4/4 SiLo NCM F3.08 0-30 10yr 4/4 SiLo NCM F3.09 0-25 10yr 4/4 SiLo NCM F3.10 0-29<				SIL0	
20-30					
F3.01 0-25 10yr 4/4 SiLo NCM 73.02 0-27 10yr 4/4 SiLo 1 pc whiteware 27-37 10yr 5/6 SiLo NCM F3.03 0-27 10yr 4/4 SiLo NCM F3.04 0-22 10yr 4/4 SiLo NCM F3.05 6-22 10yr 4/4 SiLo NCM F3.06 7-37 10yr 5/6 SiLo NCM 12-32 10yr 5/6 SiLo NCM F3.05 0-22 10yr 4/4 SiLo NCM F3.06 0-37 10yr 5/6 SiLo NCM F3.06 0-37 10yr 4/4 SiLo NCM F3.07 0-29 10yr 4/4 SiLo NCM	F2.35				
25-39	E0.04				
F3.02 0-27 10yr 4/4 SiLo NCM F3.03 0-27 10yr 4/4 SiLo NCM 27-37 10yr 5/6 SiLo NCM 27-37 10yr 5/6 SiLo NCM F3.04 0-22 10yr 4/4 SiLo NCM F3.05 0-22 10yr 4/4 SiLo NCM F3.06 73.06 73.07 10yr 5/6 SiLo NCM F3.06 10yr 5/6 SiLo NCM F3.07 0-29 10yr 4/4 SiLo NCM SiLo NCM F3.08 0-30 10yr 4/4 SiLo NCM SiLo NCM F3.09 0-25 10yr 5/6 SiLo NCM	F3.01				
27-37 10yr 5/6 SiLo NCM F3.03 0-27 10yr 4/4 SiLo NCM 27-37 10yr 5/6 SiLo NCM F3.04 0-22 10yr 4/4 SiLo NCM 22-32 10yr 5/6 SiLo NCM F3.05 0-22 10yr 4/4 SiLo NCM F3.06 0-37 10yr 5/6 SiLo NCM F3.07 0-29 10yr 4/4 SiLo NCM F3.07 0-29 10yr 4/4 SiLo NCM F3.08 0-30 10yr 5/6 SiLo NCM F3.09 0-25 10yr 4/4 SiLo NCM F3.10 0-29 10yr 4/4 SiLo NCM F3.10 0-29 10yr 5/6 SiLo NCM F3.10 0-29 10yr 5/6 SiLo NCM F3.10 0-29 10yr 5/6 SiLo NCM	E				
F3.03 0-27 10yr 4/4 SiLo NCM 27-37 10yr 5/6 SiLo NCM F3.04 0-22 10yr 4/4 SiLo NCM 22-32 10yr 5/6 SiLo NCM F3.05 0-22 10yr 4/4 SiLo NCM F3.06 0-37 10yr 4/4 SiLo NCM F3.07 0-29 10yr 4/4 SiLo NCM F3.08 0-30 10yr 4/4 SiLo NCM F3.08 0-30 10yr 4/4 SiLo NCM F3.09 0-25 10yr 4/4 SiLo NCM SiLo NCM NCM F3.10 NCM SiLo NCM NCM NCM NCM NCM NCM NCM NC	F3.02				
27-37	F0.00				
F3.04 0-22 10yr 4/4 SiLo NCM 22-32 10yr 5/6 SiLo NCM F3.05 0-22 10yr 4/4 SiLo NCM 22-32 10yr 5/6 SiLo NCM F3.06 0-37 10yr 4/4 SiLo NCM F3.07 0-29 10yr 4/4 SiLO NCM F3.08 0-30 10yr 4/4 SiLO NCM F3.08 0-20 10yr 5/6 SiLO NCM F3.09 0-25 10yr 4/4 SiLO NCM F3.10 0-29 10yr 4/4 SiLO NCM F3.10 0-29 10yr 5/6 SiLO NCM F3.10 0-29 10yr 4/4 SiLO NCM F3.10 NCM	F3.U3				
22-32	F2.04				
F3.05 0-22 10yr 4/4 SiLo NCM F3.06 0-37 10yr 4/4 SiLo NCM F3.07 10yr 5/6 SiLo NCM F3.07 0-29 10yr 4/4 SiLo NCM F3.08 0-30 10yr 4/4 SiLo NCM F3.08 0-30 10yr 4/4 SiLo NCM F3.09 0-25 10yr 4/4 SiLo NCM F3.09 0-25 10yr 4/4 SiLo NCM F3.10 0-29 10yr 5/6 SiLo NCM NCM NCM F3.08 NCM F3.09 0-25 10yr 4/4 SiLo NCM NCM F3.09 10yr 5/6 SiLo NCM NCM F3.09 10yr 5/6 SiLo NCM NCM NCM F3.09 10yr 5/6 SiLo NCM NCM F3.09 10yr 5/6 SiLo NCM NCM F3.10 10yr 5/6 SiLo NCM	F3.U4				
22-32 10yr 5/6 SiLo NCM F3.06 0-37 10yr 4/4 SiLo NCM 37-47 10yr 5/6 SiLo NCM F3.07 0-29 10yr 4/4 SiLo NCM F3.08 0-30 10yr 4/4 SiLo NCM F3.09 0-25 10yr 5/6 SiLo NCM F3.10 0-29 10yr 4/4 SiLo NCM F3.10 0-29 10yr 5/6 SiLo NCM NCM NCM NCM NCM	E2.0F				
F3.06 0-37 10yr 4/4 SiLo NCM F3.07 0-29 10yr 4/4 SiLo NCM F3.08 0-30 10yr 4/4 SiLo NCM F3.08 0-30 10yr 4/4 SiLo NCM F3.09 0-25 10yr 5/6 SiLo NCM NCM F3.09 10yr 5/6 SiLo NCM NCM NCM F3.09 10yr 5/6 SiLo NCM NCM NCM F3.09 10yr 5/6 SiLo NCM NCM F3.09 10yr 5/6 SiLo NCM NCM F3.09 10yr 5/6 SiLo NCM NCM P3.09 10yr 5/6 SiLo NCM NCM SiLo NCM NCM F3.10 10yr 5/6 SiLo NCM	F3.05				
37-47 10yr 5/6 SiLo NCM F3.07 0-29 10yr 4/4 SiLo NCM 29-39 10yr 5/6 SiLo NCM F3.08 0-30 10yr 4/4 SiLo NCM 30-40 10yr 5/6 SiLo NCM F3.09 0-25 10yr 4/4 SiLo NCM 25-35 10yr 5/6 SiLo NCM F3.10 0-29 10yr 4/4 SiLo NCM 29-39 10yr 5/6 SiLo NCM Calcalled All Silo NCM	F0.0/				
F3.07 0-29 10yr 4/4 SiLo NCM 29-39 10yr 5/6 SiLo NCM F3.08 0-30 10yr 4/4 SiLo NCM 30-40 10yr 5/6 SiLo NCM F3.09 0-25 10yr 4/4 SiLo NCM F3.09 25-35 10yr 5/6 SiLo NCM F3.10 0-29 10yr 4/4 SiLo NCM NCM NCM P3.10 NCM SiLo NCM NCM NCM NCM NCM NCM NCM NC	F3.06				
29-39 10yr 5/6 SiLo NCM F3.08 0-30 10yr 4/4 SiLo NCM 30-40 10yr 5/6 SiLo NCM F3.09 0-25 10yr 4/4 SiLo NCM 25-35 10yr 5/6 SiLo NCM F3.10 0-29 10yr 4/4 SiLo NCM 29-39 10yr 5/6 SiLo NCM	E0.07				
F3.08 0-30 10yr 4/4 SiLo NCM 30-40 10yr 5/6 SiLo NCM F3.09 0-25 10yr 4/4 SiLo NCM 25-35 10yr 5/6 SiLo NCM F3.10 0-29 10yr 4/4 SiLo NCM 29-39 10yr 5/6 SiLo NCM	F3.U/				
30-40 10yr 5/6 SiLo NCM F3.09 0-25 10yr 4/4 SiLo NCM 25-35 10yr 5/6 SiLo NCM F3.10 0-29 10yr 4/4 SiLo NCM 29-39 10yr 5/6 SiLo NCM	F0.00				
F3.09 0-25 10yr 4/4 SiLo NCM 25-35 10yr 5/6 SiLo NCM F3.10 0-29 10yr 4/4 SiLo NCM 29-39 10yr 5/6 SiLo NCM	F3.08				
25-35 10yr 5/6 SiLo NCM F3.10 0-29 10yr 4/4 SiLo NCM 29-39 10yr 5/6 SiLo NCM	50.00				
F3.10 0-29 10yr 4/4 SiLo NCM 29-39 10yr 5/6 SiLo NCM	F3.09				
29-39 10yr 5/6 SiLo NCM					
	F3.10				
F4.01 10-30 10yr 4/3 SiLo NCM					
	F4.01	0-30	10yr 4/3	SiLo	NCM

F4 (0.2 0.31 1.091 3.10 1.091 1.09		30-40	10yr 5/4	SiLo	NCM
10	E4.02				
F-8.03	F4.UZ				
35-45	Γ4 Ω2				
F4.04	F4.U3				
30.40	Γ4.04				
FA.05	F 4.U4				
	T A OE				
F406	F4.U5				
36-46 10y-5/4 SILO NCM	Γ4.0/				
G1.01	F4.00			SILU Sil o	
G1.02	C1 01			SIL0	
G102	G1.01				
32-42 10yr 5/8 SILOCI NCM	C1 00				
G1.03	G1.U2				
22-32 10yt 5/8 SiloCi NCM	C1 02				
G1.04	G1.U3	0-22			
G1.05	C1.04				
G1.05	G1.U4				
28-38 10yr 5/8 SiLoC NCM	C1 0F				
G1.06 G1.07 G1.07 G1.07 G1.07 G1.07 G1.08 G1.09 G1.08 G1.09 G1.00 G1	G1.05				
G1.07	C1 0/				
G1.07	G1.06				
	C1 07				
G1.08	G1.07				
27-37 10yr 5/8 SiLoCI NCM	01.00				
G1.09	G1.08				
25-35	01.00				
G1.10 0-29 10yr 4/4 SiLoCI NCM 29-39 10yr 5/8 SiLoCI NCM G1.11 0-29 10yr 4/2 SiLo NCM G1.12 0-31 10yr 4/2 SiLo NCM G1.13 0-32 10yr 4/2 SiLo NCM G1.14 0-29 10yr 4/2 SiLo NCM G1.15 0-31 10yr 4/2 SiLo NCM G1.16 0-29 10yr 4/2 SiLo NCM G1.17 0-29 10yr 4/2 SiLo NCM G1.18 0-32 10yr 4/2 SiLo NCM G1.19 0-28 10yr 4/2 SiLo NCM G1.10 0-28 10yr 4/2 SiLo NCM G1.11 0-29 10yr 4/2 SiLO NCM G1.12 0-31 10yr 4/2 SiLO NCM G1.13 0-32 10yr 4/2 SiLO NCM G1.14 0-29 10yr 4/2 SiLO NCM G1.15 0-28 10yr 4/2 SiLO NCM G1.16 0-28 10yr 4/2 SiLO NCM G1.17 0-29 10yr 4/2 SiLO NCM G1.18 0-32 10yr 4/2 SiLO NCM G1.19 0-28 10yr 4/2 SiLO NCM G1.19 0-28 10yr 4/2 SiLO NCM G1.19 0-28 10yr 4/2 SiLO NCM G1.20 0-30 10yr 4/2 SiLO NCM G1.21 0-32 10yr 4/2 SiLO NCM G1.22 0-36 10yr 4/2 SiLO NCM G1.23 0-30 10yr 4/2 SiLO NCM G1.24 0-24 10yr 6/8 SiCILO NCM G1.25 NCM G1.27 NCM G1.28 NCM G1.29 NCM G1.20 0-30 10yr 4/2 SILO NCM G1.21 0-32 10yr 4/2 SILO NCM G1.22 0-36 10yr 4/2 SILO NCM G1.23 0-30 10yr 4/2 SILO NCM G1.24 0-24 10yr 6/8 SICILO NCM G1.25 NCM G1.26 NCM G1.27 NCM G1.28 NCM G1.29 NCM G1.20 NCM G1.21 NCM G1.22 0-36 10yr 4/2 SILO NCM G1.23 0-30 10yr 4/2 SILO NCM G1.24 0-24 10yr 6/8 SICILO NCM	G1.09				
Color Colo	01.10				
G1.11 0-29 10yr 4/2 SiLo NCM G1.12 0-31 10yr 4/2 SiLo NCM G1.13 1-31 10yr 4/2 SiLo NCM G1.14 10yr 6/2 SiLo NCM G1.15 0-32 10yr 4/2 SiLo NCM G1.16 0-32 10yr 4/2 SiLo NCM G1.17 0-29 10yr 4/2 SiLo NCM G1.18 0-32 10yr 4/2 SiLo NCM G1.19 0-28 10yr 4/2 SiLo NCM G1.16 0-28 10yr 4/2 SiLo NCM G1.17 0-29 10yr 4/2 SiLo NCM G1.18 0-32 10yr 6/2 SiLo NCM G1.19 0-28 10yr 4/2 SiLo NCM G1.20 0-30 10yr 4/2 SiLo NCM G1.21 0-32 10yr 6/2 SiLo NCM G1.22 0-36 10yr 4/2 SiLo NCM G1.23 10yr 6/2 SiLo NCM G1.21 0-32 10yr 4/2 SiLo NCM G1.22 0-36 10yr 4/2 SiLo NCM G1.23 0-30 10yr 4/2 SiLo NCM G1.24 0-24 10yr 6/8 SiClo NCM G1.24 0-24 10yr 6/8 SiClo NCM G1.25 SILO NCM G1.27 NCM G1.28 NCM G1.29 NCM G1.29 NCM G1.20 NCM G1.21 NCM G1.21 NCM G1.22 0-36 10yr 4/2 SILO NCM G1.23 0-30 10yr 4/2 SILO NCM G1.24 0-24 10yr 6/8 SICILO NCM G1.25 NCM G1.26 NCM G1.27 NCM G1.28 NCM G1.29 NCM G1.29 NCM G1.20 NCM G1.21 NCM G1.22 0-36 10yr 4/2 SILO NCM G1.23 NCM G1.24 0-24 10yr 6/8 SICILO NCM G1.24 NCM	G1.10				
Color	04.44				
G1.12	G1.11				
31-41 10yr 6/2 SiLo NCM	04.40				
G1.13	G1.12				
32-42 10yr 6/2 SiLo NCM	04.40				
G1.14	G1.13				
29-39	01.11				
G1.15	G1.14				
28-38	01.15				
G1.16 0-28 10yr 4/2 SiLo NCM 28-38 10yr 6/2 SiLo NCM G1.17 0-29 10yr 4/2 SiLo NCM 29-39 10yr 6/2 SiLo NCM G1.18 0-32 10yr 4/2 SiLo NCM G1.19 0-28 10yr 4/2 SiLo NCM G1.19 0-28 10yr 4/2 SiLo NCM G1.20 0-30 10yr 4/2 SiLo NCM G1.21 0-32 10yr 4/2 SiLo NCM G1.21 0-32 10yr 4/2 SiLo NCM G1.22 0-36 10yr 4/2 SiLo NCM G1.23 0-30 10yr 4/2 SiLo NCM G1.24 0-24 10yr 4/2 SiLo NCM	G1.15				
28-38 10yr 6/2 SiLo NCM	01.17				
G1.17 0-29 10yr 4/2 SiLo NCM 29-39 10yr 6/2 SiLo NCM G1.18 0-32 10yr 4/2 SiLo NCM G1.19 0-28 10yr 6/2 SiLo NCM G1.19 0-28 10yr 4/2 SiLo NCM G1.20 0-30 10yr 4/2 SiLo NCM G1.20 0-30 10yr 4/2 SiLo NCM G1.21 0-32 10yr 4/2 SiLo NCM G1.21 0-32 10yr 4/2 SiLo NCM G1.22 0-36 10yr 4/2 SiLo NCM G1.23 0-30 10yr 4/2 SiLo Water; NCM G1.24 0-24 10yr 4/2 SiLo NCM	G1.16				
29-39 10yr 6/2 SiLo NCM	C1 17				
G1.18	UI.I/				
32-42 10yr 6/2 SiLo NCM	01.10				
G1.19	G1.18				
28-38 10yr 6/2 SiLo NCM	04.40				
G1.20	G1.19				
30-40 10yr 6/2 SiLo NCM	04.00				
G1.21 0-32 10yr 4/2 SiLo NCM 32-42 10yr 6/8 SiCILo NCM G1.22 0-36 10yr 4/2 SiLo NCM G1.23 0-30 10yr 4/2 SiLo Water; NCM 30-40 10yr 6/8 SiCILo NCM G1.24 0-24 10yr 4/2 SiLo NCM	G1.20				
32-42 10yr 6/8 SiCILO NCM	01.01				
G1.22	G1.21				
G1.23	01.00				
30-40 10yr 6/8 SiCILo NCM G1.24 0-24 10yr 4/2 SiLo NCM					
G1.24 0-24 10yr 4/2 SiLo NCM	G1.23				
				SiCILo	
24-34 10yr 6/8 SiCILo NCM	G1.24				
		24-34	10yr 6/8	SiCILo	NCM

G1.25	0-26	10yr 4/2	SiLo	NCM
01.23	26-36	10yr 4/2	SiCILo	NCM
G1.26	0-27	10yr 4/2	SiLo	NCM
01.20	27-37	10yr 6/8	SiCILo	NCM
G1.27	0-26	10yr 4/2	SiLo	NCM
01127	26-36	10yr 6/8	SiCILo	NCM
G1.28	0-25	10yr 4/2	SiLo	NCM
01120	25-35	10yr 6/8	SiCILo	NCM
G1.29	0-26	10yr 4/2	SiLo	NCM
	26-36	10yr 6/8	SiCILo	NCM
G1.30	0-24	10yr 4/2	SiLo	NCM
	24-34	10yr 6/8	SiCILo	NCM
G1.31	0-28	10yr 4/3	SiLo	NCM
	28-38	10yr 8/1	SiCILo	NCM
G1.32	0-30	10yr 4/3	SiLo	NCM
	30-40	10ýr 8/1	SiCILo	NCM
G1.33	0-30	10ýr 4/3	SiLo	NCM
	30-40	10ýr 8/1	SiCILo	NCM
G1.34	0-26	10yr 4/3	SiLo	NCM
	26-36	10yr 8/1	SiCILo	NCM
G1.35	0-31	10yr 4/3	SiLo	NCM
	31-41	10yr 8/1	SiCILo	NCM
G1.36	0-33	10yr 4/3	SiLo	NCM
	33-43	10yr 8/1	SiCILo	NCM
G1.37	0-32	10yr 4/3	SiLo	NCM
	32-42	10yr 8/1	SiCILo	NCM
G1.38	0-30	10yr 4/3	SiLo	NCM
	30-40	10yr 8/1	SiCILo	NCM
G1.39	0-31	10yr 4/3	SiLo	NCM
	31-41	10yr 8/1	SiCILo	NCM
G1.40	0-36	10yr 4/3	SiLo	NCM
	36-46	10yr 8/1	SiCILo	NCM
G1.41	0-31	10yr 4/3	SiLo	NCM
	31-41	10yr 8/1	SiCILo	NCM
G1.42	0-30	10yr 4/3	SiLo	NCM
	30-40	10yr 8/1	SiCILo	NCM
G1.43	0-26	10yr 4/3	SiLo	NCM
	26-36	10yr 8/1	SiCILo	NCM
G1.44	0-30	10yr 4/3	SiLo	NCM
01.45	30-40	10yr 8/1	SiCILo	NCM
G1.45	0-32	10yr 4/3	SiLo	NCM
01.47	32-42	10yr 8/1	SiCILo	NCM
G1.46	0-31	10yr 4/3	SiLo	NCM NCM
C1 47	31-41	10yr 8/1	SiCILo	NCM NCM
G1.47	0-32	10yr 4/3	SiLo	NCM
C1 40	32-42	10yr 8/1	SiCILo	NCM NCM
G1.48	0-26	10yr 4/3	SiLo	NCM NCM
C1 40	26-36	10yr 8/1	SiCILo	NCM NCM
G1.49	0-28	10yr 4/3	SiLo	NCM NCM
C1 50	28-38	10yr 8/1	SiCIL0	
G1.50	0-25	10yr 4/3	SiLo SiCILo	NCM NCM
C2 01	25-35	10yr 8/1		
G2.01	0-21 21-31	10yr 4/4	SaCILo SaCILo	NCM NCM
G2.02		10yr 5/3		NCM
UZ.UZ	0-26	10yr 4/3	SaCILo	NCM
G2.03	26-36 0-31	10yr 6/4 10yr 4/2	SaCILo SaCILo	NCM
UZ.U3	31-41	10yr 4/2 10yr 5/4	Sacilo	NCM
	31-41	TUYI 5/4	Sacilo	INCIVI

G2.04	0-28	10yr 4/2	SaCILo	NCM
G2.U4	28-38	10yr 4/2 10yr 5/4	SaCILo	NCM
G2.05	0-23	10yr 4/2	SaCILo	NCM
G2.00	32-33	10yr 4/2 10yr 5/4	SaCILo	NCM
G2.06	0-25	10yr 3/4 10yr 4/2	SaCILo	NCM
G2.00	25-35		SaCILo	NCM
C2 07		10yr 5/4		
G2.07	0-22 22-32	10yr 4/3	SaCILo	NCM
C2.00	0-19	10yr 5/4	SaCILo	NCM NCM
G2.08	19-19	10yr 4/4	SaCILo SaCILo	NCM NCM
G2.09		10yr 5/6		
G2.09	0-18	10yr 4/4	SaCILo	NCM NCM
C2 10	18-28	10yr 5/6	SaCILo	
G2.10	0-21	10yr 4/2	SaCILo	NCM NCM
CO 11	21-31	10yr 5/4	SaCILo	NCM NCM
G2.11	0-31	10yr 4/4	SiLo	NCM NCM
C2 12	31-41	10yr 8/1	SiCILo	NCM Western NCM
G2.12	0-28	10yr 4/4	SILo	Water; NCM
G2.13	0-30	10yr 4/4	SiLo	NCM NCM
CO 14	30-40	10yr 8/1	SiCILo	NCM
G2.14	0-32	10yr 4/4	SiLo	NCM NCM
C0.1F	32-42	10yr 6/4	SiCILo	NCM NCM
G2.15	0-30	10yr 4/4	SiLo	NCM
00.17	30-40	10yr 6/4	SiCILo	NCM
G2.16	0-28	10yr 4/4	SiLo	NCM
00.17	28-38	10yr 6/4	SiCILo	NCM
G2.17	0-28	10yr 4/4	SiLo	NCM
	28-38	10yr 6/4	SiCILo	NCM
G2.18	0-30	10yr 4/4	SiLo	NCM
	30-40	10yr 6/4	SiCILo	NCM
G2.19	0-33	10yr 4/4	SiLo	NCM
	33-43	10yr 6/4	SiCILo	NCM
G2.20	0-32	10yr 4/4	SiLo	NCM
	32-42	10yr 6/4	SiCILo	NCM
G2.21	0-31	10yr 4/3	SiLo	NCM
	31-41	10yr 6/2	SiLo	NCM
G2.22	0-24	10yr 4/3	SiLo	NCM
	24-34	10yr 5/4	SiLo	NCM
G2.23	0-24	10yr 4/3	SiLo	NCM
	24-34	10yr 6/2	SiLo	NCM
G2.24	0-29	10yr 4/3	SiLo	NCM
	29-39	10yr 6/2	SiLo	NCM
G2.25	0-28	10yr 4/3	SiLo	NCM
	28-38	10yr 6/2	SiLo	NCM
G2.26	0-24	10yr 4/3	SiLo	NCM
	24-34	10yr 6/2	SiLo	NCM
G2.27	0-28	10yr 4/3	SiLo	NCM
	28-38	10yr 6/2	SiLo	NCM
G2.28	0-27	10yr 4/3	SiLo	NCM
	27-37	10yr 5/4	SiLo	NCM
G2.29	0-26	10ýr 4/3	SiLo	NCM
	26-36	10ýr 5/4	SiLo	NCM
G2.30	0-28	10ýr 4/3	SiLo	NCM
	28-38	10yr 5/4	SiLo	NCM
G2.31	0-36	10yr 4/3	SiLo	NCM
	36-46	10yr 8/1	SiCILo	NCM
G2.32	0-35	10yr 4/4	SiLoCl	NCM
G2.33	0-38	10yr 4/4	SiLoCl	NCM
G2.34	0-35	10yr 4/4	SiLoCl	NCM
<u> </u>	1	- /: ., .	1	· ·

-			•	<u> </u>
	35-45	10yr 5/6	SiLoCl	NCM
G2.35	0-25	10yr 4/4	SiLoCl	NCM
	25-35	10yr 5/6	SiLoCl	NCM
G2.36	0-29	10yr 4/4	SiLoCl	NCM
	29-39	10yr 5/6	SiLoCl	NCM
G2.37	0-30	10yr 4/4	SiLoCl	NCM
	30-40	10yr 5/6	SiLoCl	NCM
G2.38	0-26	10yr 4/4	SiLoCl	NCM
	26-39	10yr 5/6	SiLoCl	NCM
G2.39	0-24	10yr 4/4	SiLoCl	NCM
	24-35	10ýr 5/6	SiLoCl	NCM
G2.40	0-26	10yr 4/4	SiLoCl	NCM
	26-36	10yr 5/6	SiLoCl	NCM
G2.41	0-27	10yr 4/4	SiLoCl	NCM
	27-37	10yr 5/6	SiLoCl	NCM
G2.42	0-25	10yr 4/2	SiLo	NCM
	25-35	10yr 6/8	SiCILo	NCM
G2.43	0-27	10yr 4/2	SiLo	NCM
02.10	27-37	10yr 6/8	SiCILo	NCM
G2.44	0-29	10yr 4/2	SiLo	NCM
GZ.11	29-39	10yr 6/8	SiCILo	NCM
G2.45	0-21	10yr 4/2	SiLo	NCM
GZ. 10	21-31	10yr 6/8	SiCILo	NCM
G2.46	0-25	10yr 4/2	SiLo	NCM
02.40	25-35	10yr 6/8	SiCILo	NCM
G2.47	0-26	10yr 4/2	SiLo	NCM
GZ.47	26-36	10yr 4/2	SiCILo	NCM
G2.48	0-30	10yr 4/2	SiLo	NCM
GZ.40	30-40	10yr 4/2 10yr 6/8	SiCILo	NCM
G2.49	0-24	10yr 4/2	SiLo	NCM
G2.49	24-34		SiCILo	NCM
G2.50		10yr 6/8	SiLo	NCM
G2.50	0-26	10yr 4/2		
C2.01	26-36	10yr 6/8	SiCILo	NCM Water; NCM
G3.01	0-40	10yr 4/2	SiLo	
G3.02	0-27	10yr 4/2	SiLo	NCM
C2.02	27-37	10yr 6/8	SiCILo	NCM
G3.03	0-28	10yr 4/2	SiLo	NCM
00.04	28-38	10yr 6/8	SiCILo	NCM
G3.04	0-26	10yr 4/2	SiLo	NCM
00.05	26-36	10yr 6/8	SiCILo	NCM
G3.05	0-21	10yr 4/2	SiLo	NCM
	21-31	10yr 6/8	SiCILo	NCM
G3.06	0-25	10yr 4/2	SiLo	Water; NCM
G3.07	0-21	10yr 4/2	SiLo	NCM
G3.08	0-22	10yr 4/2	SiLo	NCM
	22-32	10yr 6/8	SiCILo	NCM
G3.09	0-24	10yr 4/2	SiLo	NCM
	24-34	10yr 6/8	SiCILo	NCM
G3.10	0-25	10yr 4/2	SiLo	NCM
	25-35	10yr 6/8	SiCILo	NCM
G3.11	0-32	10ýr 4/4	SiLo	NCM
	32-42	10yr 6/4	SiCILo	NCM
G3.12	0-29	10yr 4/4	SiLo	NCM
	29-39	10yr 6/4	SiCILo	NCM
G3.13	0-29	10yr 4/4	SiLo	NCM
	29-39	10yr 6/4	SiCILo	NCM
G3.14	0-27	10yr 4/4	Sllo	Water; NCM
G3.15	0-30	10yr 4/4	SiLo	NCM
00.10	0 00	101111	0120	

	30-40	10yr 6/4	SiCILo	NCM
G3.16	0-30	10yr 4/4	SiLo	NCM
03.10	30-40	10yr 4/4	SiCILo	NCM
G3.17	0-29	10yr 4/4	SiLo	NCM
U3.17	29-39	10yr 4/4	SiCILo	NCM
G3.18	0-25	10yr 4/4	SiLo	Water; NCM
G3.19	0-26	10yr 4/4	SILo	Water; NCM
G3.19	0-30	10yr 4/4	SiLo	NCM
U3.20	30-40	10yr 4/4	SiCILo	NCM
G3.21	0-27	10yr 4/4	SiLoCl	NCM
U3.21	27-37	10yr 5/6	SiLoCI	NCM
G3.22	0-25	10yr 4/4	SiLoCI	NCM
G3.22	25-35	10yr 5/6	SiLoCI	NCM
G3.23	0-24	10yr 4/4	SiLoCI	NCM
G3.23	24-34	10yr 4/4 10yr 5/6	SiLoCI	NCM
G3.24	0-22	10yr 4/4	SiLoCI	NCM
G3.24	22-32	10yr 4/4 10yr 5/6	SiLoCI	NCM
G3.25		10yr 3/6	SiLoCI	NCM
G3.23	0-23		SiLoCl	NCM
C2 24	23-34	10yr 5/6		
G3.26	0-25 25-35	10yr 4/4	SiLoCl SiLoCl	NCM NCM
C2 27		10yr 5/6		
G3.27	0-24	10yr 4/4	SiLoCI	NCM NCM
C2 20	24-34	10yr 5/6	SiLoCI	NCM NCM
G3.28	0-27	10yr 4/4	SiLoCI	NCM Material NCM
00.00	27-30	10yr 6/8	SiLoCl	Water; NCM
G3.29	0-28	10yr 4/4	SiLoCl	NCM
00.00	28-38	10yr 6/8	SiLoCl	NCM
G3.30	0-25	10yr 4/4	SiLoCl	NCM
	25-30	10yr 6/8	SiLoCl	Water; NCM
G3.31	0-26	10yr 4/3	SiLo	NCM
	26-36	10yr 6/6	SiLo	NCM
G3.32	0-25	10yr 4/3	SiLo	NCM
	25-35	10yr 6/6	SiLo	NCM
G3.33	0-25	10yr 6/6	SiLo	NCM
	0-28	10yr 4/3	SiLo	NCM
G3.34	0-28	10yr 6/6	SiLo	NCM
	28-38	10yr 4/3	SiLo	NCM
G3.35	0-30	10yr 6/6	SiLo	NCM
	30-40	10yr 4/3	SiLo	NCM
G3.36	0-27	10yr 6/6	SiLo	NCM
	27-37	10yr 4/3	SiLo	NCM
G3.37	0-29	10yr 4/3	SiLo	NCM
	29-39	10yr 6/6	SiLo	NCM
G3.38	0-25	10yr 4/3	SiLo	NCM
	25-35	10yr 6/2	SiLo	NCM
G3.39	0-20	10yr 4/3	SiLo	NCM
	20-30	10yr 6/2	SiLo	NCM
G3.40	0-19	10yr 4/3	SiLo	NCM
	19-29	10yr 6/6	SiLo	NCM
G3.41	0-27	10yr 4/3	SaCILo	NCM
	27-37	10yr 6/4	SaCILo	NCM
G3.42	0-28	10yr 4/3	SaCILo	NCM
	28-38	10yr 5/2	CILo	NCM
G3.43	0-29	10yr 4/3	SaCILo	NCM
	29-39	10yr 5/2	CILo	NCM
G3.44	0-22	10yr 4/2	SaCILo	NCM
	22-32	10yr 5/3	SaCILo	NCM
G3.45	0-16	10ýr 4/4	SaCILo	NCM
	•			

	16-26	10yr 5/3	SaCILo	NCM
G3.46	0-21	10yr 3/3 10yr 4/4	SaCILO	NCM
G3.40	21-31	10yr 4/4 10yr 5/3	SaCILO	NCM
G3.47				NCM
G3.47	0-16	10yr 4/4	SaCILo SaCILo	NCM
C2 40	16-26	10yr 5/3		NCM
G3.48	0-27 27-37	10yr 4/2	SaCILo	
C2.40		10yr 5/3	SaCILo	NCM
G3.49	0-25 25-35	10yr 4/2 10yr 5/3	SaCILo SaCILo	NCM NCM
G3.50	0-29	10yr 3/3 10yr 4/2	SaCILO	NCM
G3.30	29-39	10yr 4/2 10yr 5/3	SaCILo	NCM
G3.51	0-23	10yr 3/3 10yr 4/2	SaCILO	NCM
G3.31	23-33	10yr 4/2 10yr 5/4	SaCILo	NCM
G3.52		10yr 3/4 10yr 4/4	SaCILo	NCM
G3.52	0-26 26-36	10yr 4/4 10yr 6/4	SaCILO	NCM
G3.53	0-24		SiLo	NCM
G3.53		10yr 4/4	SiCILO	
G3.54	24-34	10yr 6/4 10yr 4/4	SaCILo	NCM NCM
G3.34	0-23			NCM
COFF	23-33	10yr 5/3	SaCILo	
G3.55	0-27 27-37	10yr 4/4	SiLo SiCILo	NCM NCM
C2 E4	0-18	10yr 6/4	SaCILo	NCM
G3.56	18-28	10yr 4/2		NCM
G3.57	0-29	10yr 5/3	SaCILo SiLo	Water; NCM
G3.58		10yr 4/4	SaCLLo	·
G3.38	0-18	10yr 4/2		NCM NCM
C2 F0	18-28	10yr 5/3	SaCLLo	
G3.59	0-30	10yr 4/4	SiLo	Water; NCM
G3.60	0-26	10yr 4/2	SaCILo SaCILo	NCM NCM
G3.61	26-36	10yr 5/3	SiL0	NCM
G3.01	0-26 26-36	10yr 4/3 10yr 5/6	SiL0	NCM
G3.62	0-27	10yr 3/6	SiLoCl	NCM
G3.02	27-37	10yr 4/4 10yr 6/8	SiLoCI	NCM
G3.63	0-25	10yr 6/6	SiLo	NCM
G3.03	25-35	10yr 4/3	SiLo	NCM
G3.64	0-29	10yr 3/6	SiLoCl	NCM
G3.04	29-39	10yr 4/4 10yr 6/8	SiLoCI	NCM
G3.65	0-27	10yr 6/8	SiLo	NCM
G3.03	27-37	10yr 4/3	SiLo	NCM
G3.66	0-30	10yr 3/6	SiLoCl	NCM
G3.00	30-40	10yr 4/4 10yr 6/8	SiLoCI	NCM
G3.67	0-22	10yr 6/8	SiLo	NCM
JJ.U/	22-32	10yr 4/3	SiLo	NCM
G3.68	0-30	10yr 3/6	SiLoCl	NCM
33.00	30-40	10yr 4/4 10yr 6/8	SiLoCI	NCM
G3.69	0-26	10yr 6/8	SiLo	NCM
UJ.U7	26-36	10yr 4/3	SiLo	NCM
G3.70	0-32	10yr 3/0	SiLoCl	NCM
03.70	32-43	10yr 4/4 10yr 6/8	SiLoCI	NCM
G3.71	0-27	10yr 6/6	SiLo	NCM
33.71	27-37	10yr 4/2	SiCILo	NCM
G3.72	0-21	10yr 6/6	SiLo	NCM
UU.12	21-31	10yr 4/2 10yr 6/8	SiCILo	NCM
G3.73	0-26	10yr 6/6	SiLo	NCM
33.73	26-38	10yr 4/2	SiCILo	NCM
G3.74	0-28	10yr 6/6	SiLo	NCM
JJ. / T	28-38	10yr 4/2 10yr 6/8	SiCILo	NCM
G3.75	0-26	10yr 6/6	SiLo	NCM
UJ.1J	0-20	10 yr 412	JILU	IVOIVI

26.38		Ta can	- I.a	To com	lugu
26-37		26-38	10yr 6/8	SiCILo	NCM
Gardinary Gard	G3.76				
26-37					
1977 1977 1977 1978	G3.77				
27-37					
G3.79	G3.78				
21.35			10yr 6/8		
G380	G3.79	0-21	10yr 4/2	SiLo	NCM
21-31 10yr 6/8 SIGLD NCM		21-35	10yr 6/8	SiCILo	NCM
G4 01	G3.80	0-21	10yr 4/2	SiLo	NCM
21 32		21-31	10yr 6/8	SiCILo	NCM
G4.02	G4.01	0-21	10ýr 4/4	SiLoCl	NCM
G4.02		21-32	10yr 6/8	SiLoCl	NCM
23-30	G4.02				
G4.03					Water: NCM
26.36 10 yr 6/8 SiloCl NCM	G4.03				
G4.04					
30.33 10y 6/8 SiLoCl Water NCM	G4.04				
G4.05					
G4.06	G4.05				
G4.06 Q2.7 10yr 4/4 Sil.oCl NCM Q3.37 G4.07 Q2.6 Q4.08 Q2.6 Q4.08 Q2.5 Q4.08 Q2.5 Q4.08 Q2.5 Q4.08 Q3.08 Q4.08 Q4.08 Q4.08 Q4.09 Q2.8 Q4.10 Q2.9 Q4.44 Q4.10 Q2.9 Q2.9 Q4.44 Q4.10 Q2.9 Q4.44 Q4.10 Q2.9 Q4.44 Q4.10 Q2.9 Q4.44 Q4.10 Q4.11 Q4.11 Q4.11 Q4.11 Q4.12 Q4.12 Q4.12 Q4.12 Q4.13 Q4.14 Q4.13 Q4.14 Q4.14 Q4.15 Q4.15 Q4.16 Q4.16 Q4.16 Q4.16 Q4.16 Q4.17 Q4.17 Q4.17 Q4.17 Q4.17 Q4.18 Q4.18 Q4.19 Q4.10 Q4.19 Q4.10	3 1.00				
27-37 10yr 6/8 SILOCI NCM	G4 06				
G4.07	3 1.00				
26-36 10yr 6/8 SiLoCI Water: NCM	G4 07				
G4.08	G4.07				
G4.09	G4 08				
G4.10 O-29 10yr 4/4 SILOCI NCM 29-39 10yr 6/8 SILOCI NCM 30-40 10yr 5/3 SaCILO NCM 30-40 10yr 5/3 SaCILO NCM 31-41 10yr 5/3 SaCILO NCM NCM 33-43 10yr 5/3 SaCILO NCM SACILO					
29-39 10yr 6/8 SiLoCI NCM					
G4.11 0-30 10yr 4/4 SaCILO NCM 30-40 10yr 5/3 SaCILO NCM G4.12 0-31 10yr 4/4 SaCILO NCM G4.13 10-28 10yr 4/4 SaCILO NCM G4.13 0-28 10yr 4/4 SaCILO NCM G4.14 0-33 10yr 4/4 SaCILO NCM G4.15 0-16 10yr 4/4 SaCILO NCM G4.16 0-16 10yr 4/4 SaCILO NCM G4.17 0-12 10yr 4/4 SaCILO NCM G4.18 0-24 10yr 5/3 SaCILO NCM G4.19 0-11 10yr 4/4 SaCILO NCM G4.19 0-12 10yr 4/4 SaCILO NCM G4.19 0-11 10yr 4/4 SaCILO NCM G4.19 0-11 10yr 4/4 SaCILO NCM G4.19 0-11 10yr 5/3 SaCILO NCM G4.19 0-11 10yr 4/4 SaCILO NCM G4.19 0-11 10yr 4/4 SaCILO NCM G4.20 0-12 10yr 4/4 SaCILO NCM G4.21 0-29 10yr 4/4 SaCILO NCM G4.22 0-29 10yr 4/3 SILO NCM G4.23 0-28 10yr 6/2 SILO NCM G4.24 0-31 10yr 4/3 SILO NCM G4.25 NCM G4.27 NCM G4.28 10yr 6/2 SILO NCM G4.29 0-31 10yr 4/3 SILO NCM G4.20 0-31 10yr 4/3 SILO NCM G4.20 0-31 10yr 4/3 SILO NCM G4.21 0-32 10yr 4/3 SILO NCM G4.22 0-29 10yr 4/3 SILO NCM G4.23 0-28 10yr 6/2 SILO NCM G4.24 0-31 10yr 4/3 SILO NCM G4.24 0-31 10yr 4/3 SILO NCM G6.25 SILO NCM G6.26 0-31 10yr 4/3 SILO NCM G6.27 NCM G6.28 NCM G6.29 SILO NCM G6.20 NCM G6.20 0-31 10yr 4/3 SILO NCM G6.20 0-31 10yr 4/3 SILO NCM	04.10				
30-40 10yr 5/3 SaCILO NCM	C/ 11				
G4.12 0-31 10yr 4/4 SaCILO NCM 31.41 10yr 5/3 SaCILO NCM G4.13 0-28 10yr 4/4 SaCILO NCM G4.14 0-38 10yr 5/3 SaCILO NCM G4.14 0-33 10yr 4/4 SaCILO NCM G4.15 0-16 10yr 4/4 SaCILO NCM G4.16 16-26 10yr 5/3 SaCILO NCM G4.16 0-14 10yr 4/4 SaCILO NCM G4.17 0-12 10yr 4/4 SaCILO NCM G4.18 0-24 10yr 5/3 SaCILO NCM G4.18 0-24 10yr 4/4 SaCILO NCM G4.19 0-11 10yr 4/4 SaCILO NCM G4.20 0-12 10yr 4/4 SaCILO NCM G4.21 0-32 10yr 4/4 SaCILO NCM G4.21 0-32 10yr 4/4 SaCILO NCM G4.22	G4.11				
31-41 10yr 5/3 SaCILO NCM	C4 12				
G4.13 0-28 10yr 4/4 SaCILo NCM G4.14 0-33 10yr 4/4 SaCILo NCM G4.14 0-33 10yr 5/3 SaCILo NCM G4.15 0-16 10yr 4/4 SaCILo NCM G4.15 16-26 10yr 5/3 SaCILo NCM G4.16 0-14 10yr 4/4 SaCILo NCM G4.17 0-12 10yr 5/3 SaCILo NCM G4.17 0-12 10yr 4/4 SaCILo NCM G4.18 0-24 10yr 4/4 SaCILo NCM G4.18 0-24 10yr 4/4 SaCILo NCM G4.19 0-11 10yr 4/4 SaCILo NCM G4.20 0-12 10yr 4/4 SaCILo NCM G4.21 0-32 10yr 4/4 SaCILo NCM G4.21 0-32 10yr 4/3 SiLo NCM G4.22 0-29 10yr 4/3 SiLo NCM G	G4.1Z				
28-38 10yr 5/3 SaCILO NCM	C / 12				
G4.14 0-33 10yr 4/4 SaCILO NCM 33-43 10yr 5/3 SaCILO NCM G4.15 0-16 10yr 4/4 SaCILO NCM G4.16 0-14 10yr 4/4 SaCILO NCM G4.16 0-14 10yr 4/4 SaCILO NCM G4.17 0-12 10yr 4/4 SaCILO NCM G4.18 0-24 10yr 5/3 SaCILO NCM G4.19 0-11 10yr 4/4 SaCILO NCM G4.19 0-11 10yr 4/4 SaCILO NCM G4.20 0-12 10yr 4/4 SaCILO NCM G4.21 0-32 10yr 5/3 SaCILO NCM G4.21 0-32 10yr 6/2 SiLO NCM G4.22 0-29 10yr 4/3 SiLO NCM G4.23 0-28 10yr 4/3 SiLO NCM G4.24 0-31 10yr 4/3 SiLO NCM G4.24 0-31 10yr 4/3 SiLO NCM G4.25 NCM G6.26 0-28 10yr 4/3 SiLO NCM G6.27 NCM G6.28 10yr 6/2 SiLO NCM G6.29 0-28 10yr 4/3 SILO NCM G6.20 0-31 10yr 4/3 SILO NCM	G4.13				
33-43 10yr 5/3 SaCILO NCM	C 1 1 1				
G4.15	G4.14				
16-26	C 1 1 F				
G4.16 0-14 10yr 4/4 SaCILo NCM 14-24 10yr 5/3 SaCILo NCM G4.17 0-12 10yr 4/4 SaCILo NCM 12-22 10yr 5/3 SaCILo NCM G4.18 0-24 10yr 4/4 SaCILo NCM G4.19 0-11 10yr 4/4 SaCILo NCM G4.20 0-12 10yr 4/4 SaCILo NCM G4.20 0-12 10yr 4/4 SaCILo NCM G4.21 0-32 10yr 5/3 SaCILo NCM G4.21 0-32 10yr 4/3 SiLo NCM G4.21 0-32 10yr 4/3 SiLo NCM G4.22 0-29 10yr 4/3 SiLo NCM G4.23 0-28 10yr 6/2 SiLo NCM G4.24 0-31 10yr 4/3 SiLo NCM G4.24 0-31 10yr 6/2 SiLo NCM	G4.13				
14-24	C 1 1 /				
G4.17 0-12 10yr 4/4 SaCILO NCM G4.18 0-24 10yr 4/4 SaCILO NCM G4.18 0-24 10yr 4/4 SaCILO NCM G4.19 0-11 10yr 4/4 SaCILO NCM G4.19 11-21 10yr 5/3 SaCILO NCM G4.20 0-12 10yr 4/4 SaCILO NCM G4.20 0-12 10yr 4/4 SaCILO NCM G4.21 0-32 10yr 5/3 SaCILO NCM G4.21 0-32 10yr 4/3 SiLO NCM G4.22 0-29 10yr 4/3 SiLO NCM G4.23 0-28 10yr 4/3 SiLO NCM G4.23 0-28 10yr 4/3 SiLO NCM G4.24 0-31 10yr 4/3 SiLO NCM G4.24 0-31 10yr 6/2 SiLO NCM	G4.10				
12-22	C 1 17				
G4.18 0-24 10yr 4/4 SaCILo NCM 64.19 0-11 10yr 4/4 SaCILo NCM G4.19 11-21 10yr 4/4 SaCILo NCM G4.20 0-12 10yr 5/3 SaCILo NCM G4.20 12-23 10yr 4/4 SaCILo NCM G4.21 0-32 10yr 4/3 SiLo NCM G4.21 0-32 10yr 4/3 SiLo NCM G4.22 0-29 10yr 4/3 SiLo NCM G4.23 0-28 10yr 4/3 SiLo NCM G4.23 0-28 10yr 6/2 SiLo NCM G4.24 0-31 10yr 4/3 SiLo NCM G4.24 0-31 10yr 6/2 SiLo NCM	G4.17				
24-34 10yr 5/3 SaCILo NCM G4.19 0-11 10yr 4/4 SaCILo NCM 11-21 10yr 5/3 SaCILo NCM G4.20 0-12 10yr 4/4 SaCILo NCM G4.21 12-23 10yr 5/3 SaCILo NCM G4.21 0-32 10yr 4/3 SiLo NCM G4.22 0-29 10yr 6/2 SiLo NCM G4.23 0-29 10yr 6/2 SiLo NCM G4.23 0-28 10yr 4/3 SiLo NCM G4.24 0-31 10yr 4/3 SiLo NCM G4.24 0-31 10yr 6/2 SiLo NCM	C4.10				
G4.19 0-11 10yr 4/4 SaCILo NCM G4.20 0-12 10yr 4/4 SaCILo NCM G4.20 0-12 10yr 4/4 SaCILo NCM G4.21 0-32 10yr 4/3 SiLo NCM G4.21 0-32 10yr 4/3 SiLo NCM G4.22 0-29 10yr 4/3 SiLo NCM G4.23 0-28 10yr 6/2 SiLo NCM G4.23 0-28 10yr 6/2 SiLo NCM G4.24 0-31 10yr 4/3 SiLo NCM G4.24 0-31 10yr 6/2 SiLo NCM MCM NCM NCM NCM	U4.18				
11-21 10yr 5/3 SaClLo NCM	04.10				
G4.20 0-12 10yr 4/4 SaCILo NCM 12-23 10yr 5/3 SaCILo NCM G4.21 0-32 10yr 4/3 SiLo NCM G4.22 10yr 6/2 SiLo NCM G4.22 0-29 10yr 4/3 SiLo NCM G4.23 0-28 10yr 4/3 SiLo NCM G4.23 0-28 10yr 4/3 SiLo NCM G4.24 0-31 10yr 4/3 SiLo NCM G4.24 0-31 10yr 6/2 SiLo NCM MCM 31-41 10yr 6/2 SiLo NCM	G4.19				
12-23 10yr 5/3 SaCILo NCM G4.21 0-32 10yr 4/3 SiLo NCM 32-42 10yr 6/2 SiLo NCM G4.22 0-29 10yr 4/3 SiLo NCM 29-39 10yr 6/2 SiLo NCM G4.23 0-28 10yr 4/3 SiLo NCM G4.24 0-31 10yr 4/3 SiLo NCM G4.24 0-31 10yr 6/2 SiLo NCM 31-41 10yr 6/2 SiLo NCM	04.00				
G4.21 0-32 10yr 4/3 SiLo NCM 32-42 10yr 6/2 SiLo NCM G4.22 0-29 10yr 4/3 SiLo NCM 29-39 10yr 6/2 SiLo NCM G4.23 0-28 10yr 4/3 SiLo NCM G4.24 0-31 10yr 4/3 SiLo NCM G4.24 0-31 10yr 6/2 SiLo NCM 31-41 10yr 6/2 SiLo NCM	G4.20				
32-42 10yr 6/2 SiLo NCM G4.22 0-29 10yr 4/3 SiLo NCM 29-39 10yr 6/2 SiLo NCM G4.23 0-28 10yr 4/3 SiLo NCM 28-38 10yr 6/2 SiLo NCM G4.24 0-31 10yr 4/3 SiLo NCM 31-41 10yr 6/2 SiLo NCM	0.4.04				
G4.22 0-29 10yr 4/3 SiLo NCM 29-39 10yr 6/2 SiLo NCM G4.23 0-28 10yr 4/3 SiLo NCM 28-38 10yr 6/2 SiLo NCM G4.24 0-31 10yr 4/3 SiLo NCM 31-41 10yr 6/2 SiLo NCM	G4.21				
29-39 10yr 6/2 SiLo NCM G4.23 0-28 10yr 4/3 SiLo NCM 28-38 10yr 6/2 SiLo NCM G4.24 0-31 10yr 4/3 SiLo NCM 31-41 10yr 6/2 SiLo NCM	0.4.00				
G4.23 0-28 10yr 4/3 SiLo NCM 28-38 10yr 6/2 SiLo NCM G4.24 0-31 10yr 4/3 SiLo NCM 31-41 10yr 6/2 SiLo NCM	G4.22				
28-38 10yr 6/2 SiLo NCM G4.24 0-31 10yr 4/3 SiLo NCM 31-41 10yr 6/2 SiLo NCM					
G4.24 0-31 10yr 4/3 SiLo NCM 31-41 10yr 6/2 SiLo NCM	G4.23				
31-41 10yr 6/2 SiLo NCM					
	G4.24				
G4.25 0-27 10yr 4/3 SiLo NCM					
	G4.25	0-27	10yr 4/3	SiLo	NCM

G4.26	
26-36	
G4.27 0-26 10yr 4/3 SiLo NCM 26-28 10yr 6/2 SiLo Water: NCM G4.28 0-24 10yr 4/3 SiLo NCM G4.29 0-19 10yr 4/3 SiLo NCM G4.30 0-24 10yr 4/3 SiLo NCM G4.30 0-24 10yr 4/2 SiLo NCM G4.31 0-30 10yr 6/2 SiLo NCM G4.31 0-30 10yr 4/2 SiLo NCM G4.32 0-23 10yr 4/2 SiLo NCM G4.33 0-20 10yr 4/2 SiLo Water: NCM G4.34 0-27 10yr 4/2 SiLo NCM G4.35 0-25 10yr 4/2 SiLo NCM G4.35 0-25 10yr 4/2 SiLo NCM G4.36 0-24 10yr 4/2 SiLo NCM G4.37 0-27 10yr 4/2 SiLo NCM G4.39 0-25	
Carrell	
G4.28 0-24 10yr 4/3 SiLo NCM G4.29 0-19 10yr 4/3 SiLo NCM G4.30 0-24 10yr 4/3 SiLo NCM G4.30 0-24 10yr 4/3 SiLo NCM G4.31 0-30 10yr 4/2 SiLo NCM G4.31 0-30 10yr 4/2 SiLo NCM G4.32 0-23 10yr 4/2 SiLo NCM G4.33 0-20 10yr 4/2 SiLo Water; NCM G4.34 0-27 10yr 4/2 SiLo NCM G4.34 0-27 10yr 4/2 SiLo NCM G4.35 0-25 10yr 4/2 SiLo Water; NCM G4.36 0-24 10yr 4/2 SiLo NCM G4.37 0-27 10yr 4/2 SiLo NCM G4.38 0-26 10yr 4/2 SiLo Water; NCM G4.39 0-25 10yr 4/2 SiLo NCM G4.40 </td <td></td>	
24-34	
G4.29 0-19 10yr 4/3 SiLo Water; NCM G4.30 0-24 10yr 4/3 SiLo NCM G4.31 0-30 10yr 4/2 SiLo NCM G4.31 0-30 10yr 4/2 SiLo NCM G4.32 0-23 10yr 4/2 Water: NCM G4.33 0-20 10yr 4/2 SiLo Water; NCM G4.34 0-27 10yr 4/2 SiLo NCM G4.34 0-27 10yr 4/2 SiLo NCM G4.35 0-25 10yr 4/2 SiLo NCM G4.36 0-24 10yr 4/2 SiLo NCM G4.37 0-27 10yr 4/2 SiLo NCM G4.38 0-26 10yr 4/2 SiLo Water; NCM G4.39 0-25 10yr 4/2 SiLo Water; NCM G4.40 0-31 10yr 4/2 SiLo NCM G4.41 0-28 10yr 4/2 SiLo NCM G4.42	
G4.30 0-24 10yr 4/3 SiLo NCM G4.31 0-30 10yr 4/2 SiLo NCM G4.31 0-30 10yr 4/2 SiLo NCM G4.32 0-23 10yr 4/2 Water; NCM G4.33 0-20 10yr 4/2 SiLo Water; NCM G4.34 0-27 10yr 4/2 SiLo NCM G4.34 0-27 10yr 4/2 SiLo NCM G4.35 0-25 10yr 4/2 SiLo Water; NCM G4.36 0-24 10yr 4/2 SiLo NCM G4.36 0-24 10yr 4/2 SiLo NCM G4.37 0-27 10yr 4/2 SiLo Water; NCM G4.38 0-26 10yr 4/2 SiLo Water; NCM G4.39 0-25 10yr 4/2 SiLo NCM G5-35 2.5y 5/4 SiCILo NCM G4.40 0-31 10yr 4/2 SiLo NCM G4.41 0-28	
Canal	
G4.31 0-30 10yr 4/2 SiLo NCM 30-40 2.5y 5/4 SiCILo NCM G4.32 0-23 10yr 4/2 Water; NCM G4.33 0-20 10yr 4/2 SiLo Water; NCM G4.34 0-27 10yr 4/2 SiLo NCM G4.35 0-25 10yr 4/2 SiLo Water; NCM G4.36 0-24 10yr 4/2 SiLo NCM G4.37 0-27 10yr 4/2 SiLo NCM G4.38 0-26 10yr 4/2 SiLo Water; NCM G4.39 0-25 10yr 4/2 SiLo NCM G4.40 0-31 10yr 4/2 SiLo NCM G4.41 0-28 10yr 4/4 SiLo NCM G4.42 0-28 10yr 4/4 SiLo NCM G4.43 0-28 10yr 4/4 SiLo Water; NCM G4.44 0-24 10yr 4/4 SiLo Water; NCM G4.45 0-25<	
G4.32	
G4.32 0-23 10yr 4/2 Water; NCM G4.33 0-20 10yr 4/2 SiLo Water; NCM G4.34 0-27 10yr 4/2 SiLo NCM 27-37 2.5y 5/4 SiCILo NCM G4.35 0-25 10yr 4/2 SiLo Water; NCM G4.36 0-24 10yr 4/2 SiLo NCM G4.37 0-27 10yr 4/2 SiLo Water; NCM G4.38 0-26 10yr 4/2 SiLo Water; NCM G4.39 0-25 10yr 4/2 SiLo NCM G4.40 0-31 10yr 4/2 SiLo NCM G4.41 0-28 10yr 4/4 SiLo NCM G4.42 0-28 10yr 4/4 SiLo NCM G4.43 0-28 10yr 4/4 SiLo Water; NCM G4.44 0-24 10yr 4/4 SiLo Water; NCM G4.45 0-25 10yr 4/4 SiLo Water; NCM G4.46	
G4.33 0-20 10yr 4/2 SiLo Water; NCM G4.34 0-27 10yr 4/2 SiLo NCM 27-37 2.5y 5/4 SiCILo NCM G4.35 0-25 10yr 4/2 SiLo Water; NCM G4.36 0-24 10yr 4/2 SiLo NCM G4.37 0-27 10yr 4/2 SiLo Water; NCM G4.38 0-26 10yr 4/2 SiLo Water; NCM G4.39 0-25 10yr 4/2 SiLo NCM G4.40 0-31 10yr 4/2 SiLo Water; NCM G4.41 0-28 10yr 4/4 SiLo NCM G4.42 0-28 10yr 4/4 SiLo NCM G4.43 0-28 10yr 4/4 SiLo Water; NCM G4.44 0-24 10yr 4/4 SiLo Water; NCM G4.45 0-25 10yr 4/4 SiLo Water; NCM G4.46 0-24 10yr 4/4 SiLo Water; NCM <t< td=""><td></td></t<>	
G4.34 0-27 10yr 4/2 SiLo NCM 27-37 2.5y 5/4 SiCILO NCM G4.35 0-25 10yr 4/2 SiLo Water; NCM G4.36 0-24 10yr 4/2 SiLo NCM G4.37 0-27 10yr 4/2 SiLo Water; NCM G4.38 0-26 10yr 4/2 SiLo Water; NCM G4.39 0-25 10yr 4/2 SiLo NCM G4.40 0-31 10yr 4/2 SiLo NCM G4.41 0-28 10yr 4/4 SiLo NCM G4.42 0-28 10yr 4/4 SiLo NCM G4.43 0-28 10yr 4/4 SiLo Water; NCM G4.44 0-24 10yr 4/4 SiLo Water; NCM G4.45 0-25 10yr 4/4 SiLo Water; NCM G4.46 0-24 10yr 4/4 SiLo Water; NCM G4.47 0-20 10yr 4/4 SiLo Water; NCM	
27-37 2.5y 5/4 SiCILO NCM	
G4.35 0-25 10yr 4/2 SiLo Water; NCM G4.36 0-24 10yr 4/2 SiLo NCM 24-34 2.5y 5/4 SiCILo NCM G4.37 0-27 10yr 4/2 SiLo Water; NCM G4.38 0-26 10yr 4/2 SiLo Water; NCM G4.39 0-25 10yr 4/2 SiLo NCM G4.39 0-25 10yr 4/2 SiLo NCM G4.40 0-31 10yr 4/2 SiLo Water; NCM G4.41 0-28 10yr 4/4 SiLo NCM G4.42 0-28 10yr 4/4 SiLo NCM G4.43 0-28 10yr 4/4 SiLo Water; NCM G4.44 0-24 10yr 4/4 SiLo Water; NCM G4.45 0-25 10yr 4/4 SiLo Water; NCM G4.46 0-24 10yr 4/4 SiLo Water; NCM G4.48 0-30 10yr 4/4 SiLo NCM	
G4.36 0-24 10yr 4/2 SiLo NCM G4.37 0-27 10yr 4/2 SiLo Water; NCM G4.38 0-26 10yr 4/2 SiLo Water; NCM G4.39 0-25 10yr 4/2 SiLo NCM G4.40 0-31 10yr 4/2 SiLo Water; NCM G4.41 0-28 10yr 4/4 SiLo NCM G4.42 0-28 10yr 4/4 SiLo Water; NCM G4.43 0-28 10yr 4/4 SiLo Water; NCM G4.44 0-24 10yr 4/4 SiLo Water; NCM G4.45 0-25 10yr 4/4 SiLo Water; NCM G4.46 0-24 10yr 4/4 SiLo Water; NCM G4.48 0-30 10yr 4/4 SiLo NCM	
G4.37 0-27 10yr 4/2 SiLo Water; NCM G4.38 0-26 10yr 4/2 SiLo Water; NCM G4.39 0-25 10yr 4/2 SiLo NCM 25-35 2.5y 5/4 SiCILo NCM G4.40 0-31 10yr 4/2 SiLo Water; NCM G4.41 0-28 10yr 4/4 SiLo NCM G4.42 0-28 10yr 4/4 SiLo Water; NCM G4.43 0-28 10yr 4/4 SiLo Water; NCM G4.44 0-24 10yr 4/4 SiLo Water; NCM G4.45 0-25 10yr 4/4 SiLo Water; NCM G4.46 0-24 10yr 4/4 SiLo Water; NCM G4.47 0-20 10yr 4/4 SiLo Water; NCM G4.48 0-30 10yr 4/4 SiLo NCM	
G4.37 0-27 10yr 4/2 SiLo Water; NCM G4.38 0-26 10yr 4/2 SiLo Water; NCM G4.39 0-25 10yr 4/2 SiLo NCM 25-35 2.5y 5/4 SiCILo NCM G4.40 0-31 10yr 4/2 SiLo Water; NCM G4.41 0-28 10yr 4/4 SiLo NCM G4.42 0-28 10yr 4/4 SiLo Water; NCM G4.43 0-28 10yr 4/4 SiLo Water; NCM G4.44 0-24 10yr 4/4 SiLo Water; NCM G4.45 0-25 10yr 4/4 SiLo Water; NCM G4.46 0-24 10yr 4/4 SiLo Water; NCM G4.47 0-20 10yr 4/4 SiLo Water; NCM G4.48 0-30 10yr 4/4 SiLo NCM	
G4.39 0-25 10yr 4/2 SiLo NCM G4.40 0-31 10yr 4/2 SiLo Water; NCM G4.41 0-28 10yr 4/4 SiLo NCM G4.42 0-28 10yr 5/3 SiCILo NCM G4.42 0-28 10yr 4/4 SiLo Water; NCM G4.43 0-28 10yr 4/4 SiLo Water; NCM G4.44 0-24 10yr 4/4 SiLo Water; NCM G4.45 0-25 10yr 4/4 SiLo Water; NCM G4.46 0-24 10yr 4/4 SiLo Water; NCM G4.47 0-20 10yr 4/4 SiLo Water; NCM G4.48 0-30 10yr 4/4 SiLo NCM	
25-35 2.5y 5/4 SiCILO NCM	
G4.40 0-31 10yr 4/2 SiLo Water; NCM G4.41 0-28 10yr 4/4 SiLo NCM 28-38 10yr 5/3 SiCILo NCM G4.42 0-28 10yr 4/4 SiLo Water; NCM G4.43 0-28 10yr 4/4 SiLo Water; NCM G4.44 0-24 10yr 4/4 SiLo Water; NCM G4.45 0-25 10yr 4/4 SiLo Water; NCM G4.46 0-24 10yr 4/4 SiLo Water; NCM G4.47 0-20 10yr 4/4 SiLo Water; NCM G4.48 0-30 10yr 4/4 SiLo NCM	
G4.41 0-28 10yr 4/4 SiLo NCM G4.42 0-28 10yr 4/4 SiLo Water; NCM G4.43 0-28 10yr 4/4 SiLo Water; NCM G4.44 0-24 10yr 4/4 SiLo Water; NCM G4.45 0-25 10yr 4/4 SiLo Water; NCM G4.46 0-24 10yr 4/4 SiLo Water; NCM G4.47 0-20 10yr 4/4 SiLo Water; NCM G4.48 0-30 10yr 4/4 SiLo NCM	
28-38 10yr 5/3 SiCILo NCM G4.42 0-28 10yr 4/4 SiLo Water; NCM G4.43 0-28 10yr 4/4 SiLo Water; NCM G4.44 0-24 10yr 4/4 SiLo Water; NCM G4.45 0-25 10yr 4/4 SiLo Water; NCM G4.46 0-24 10yr 4/4 SiLo Water; NCM G4.47 0-20 10yr 4/4 SiLo Water; NCM G4.48 0-30 10yr 4/4 SiLo NCM	
G4.42 0-28 10yr 4/4 SiLo Water; NCM G4.43 0-28 10yr 4/4 SiLo Water; NCM G4.44 0-24 10yr 4/4 SiLo Water; NCM G4.45 0-25 10yr 4/4 SiLo Water; NCM G4.46 0-24 10yr 4/4 SiLo Water; NCM G4.47 0-20 10yr 4/4 SiLo Water; NCM G4.48 0-30 10yr 4/4 SiLo NCM	
G4.43 0-28 10yr 4/4 SiLo Water; NCM G4.44 0-24 10yr 4/4 SiLo Water; NCM G4.45 0-25 10yr 4/4 SiLo Water; NCM G4.46 0-24 10yr 4/4 SiLo Water; NCM G4.47 0-20 10yr 4/4 SiLo Water; NCM G4.48 0-30 10yr 4/4 SiLo NCM	
G4.44 0-24 10yr 4/4 SiLo Water; NCM G4.45 0-25 10yr 4/4 SiLo Water; NCM G4.46 0-24 10yr 4/4 SiLo Water; NCM G4.47 0-20 10yr 4/4 SiLo Water; NCM G4.48 0-30 10yr 4/4 SiLo NCM	
G4.45 0-25 10yr 4/4 SiLo Water; NCM G4.46 0-24 10yr 4/4 SiLo Water; NCM G4.47 0-20 10yr 4/4 SiLo Water; NCM G4.48 0-30 10yr 4/4 SiLo NCM	
G4.46 0-24 10yr 4/4 SiLo Water; NCM G4.47 0-20 10yr 4/4 SiLo Water; NCM G4.48 0-30 10yr 4/4 SiLo NCM	
G4.47 0-20 10yr 4/4 SiLo Water; NCM G4.48 0-30 10yr 4/4 SiLo NCM	
G4.48 0-30 10yr 4/4 SiLo NCM	
30-40 10yr 8/1 SiCILo NCM	
G4.49 0-30 10yr 4/4 SiLo NCM	
30-40 10yr 8/1 SiCILo NCM	
G4.50 0-26 10yr 4/4 SiLo Water; NCM	
G4.51 0-31 10yr 4/4 SaCILo NCM	
31-41 10yr 5/3 SaCILo NCM	
G4.52 0-27 10yr 4/2 SiLo NCM	
27-37 2.5y 5/4 SiCILo NCM	
G4.53 0-24 10yr 4/4 SiLo Water; NCM	
G4.54 0-26 10yr 4/3 SiLo NCM	
26-36 10yr 6/2 SiLo NCM	
G4.55 0-16 10yr 4/2 SaCILo NCM	
16-26 10yr 5/3 SaCILo NCM	
G4.56 0-28 10yr 4/2 SiLo NCM	
28-38 2.5y 5/4 SiCILo NCM	
G4.57 0-23 10yr 4/4 SiLo Water; NCM	
G4.58 0-22 10yr 4/4 SiLoCl NCM	
22-32 10yr 6/8 SiLoCl NCM	
G4.59 0-26 10yr 4/4 SiLo NCM	
26-36 10yr 8/1 SiCILo NCM	
G4.60 0-25 10yr 4/3 SiLo NCM	
25-35 10yr 6/2 SiLo NCM	
G5.01 0-24 10yr 4/4 SiLo NCM	
24-34 10yr 5/3 SiCILo NCM	
G5.02 0-20 10yr 4/4 SiLo Water; NCM	

G5.03	0-26	10yr 4/4	SiLo	NCM
33.03	26-36	10yr 5/3	SiCLIo	NCM
G5.04	0-30	10yr 4/4	SiLo	NCM
30.01	30-40	10yr 6/4	SiCLIo	NCM
G5.05	0-20	10yr 4/4	SiLo	Water; NCM
G5.06	0-30	10yr 4/4	SiLo	NCM
	30-40	10yr 8/1	SiCILo	NCM
G5.07	0-26	10yr 4/4	SiLo	Water; NCM
G5.08	0-34	10yr 4/4	SiLo	NCM
	34-44	10ýr 8/1	SiCLLo	NCM
G5.09	0-30	10yr 4/4	SiLo	NCM
	30-40	10yr 8/1	SiCLLo	NCM
G5.10	0-20	10yr 4/4	SiLo	Water; NCM
G5.11	0-33	10yr 4/2	SiLo	NCM
	33-43	2.5y 5/4	SiCILo	NCM
G5.12	0-24	10yr 4/2	SiLo	NCM
	24-34	2.5y 5/4	SiCILo	NCM
G5.13	0-27	10yr 4/2	SiLo	NCM
	27-37	2.5y 5/4	SiCILo	NCM
G5.14	0-30	10yr 4/2	SiLo	Water; NCM
G5.15	0-32	10yr 4/2	SiLo	Water; NCM
G5.16	0-28	10yr 4/2	SiLo	Water; NCM
G5.17	0-30	10yr 4/2	SiLo	NCM
	30-32	2.5y 5/4	SiCILo	Water; NCM
G5.18	0-35	10yr 4/2	SiLo	Water; NCM
G5.19	0-28	10yr 4/2	SiLo	NCM
05.00	28-38	2.5y 5/4	SiCILo	NCM
G5.20	0-27	10yr 4/2	SiLo	NCM
OF 21	27-37	2.5y 5/4	SiCILo	NCM NCM
G5.21	0-27	10yr 4/4	SiLoCl	NCM NCM
CE 22	27-37	10yr 6/8	SiLoCl	NCM NCM
G5.22	0-23 23-33	10yr 4/4	SiLoCl SiLoCl	NCM NCM
G5.23		10yr 6/8	SiloCl	Water; NCM
G5.24	0-30 0-28	10yr 4/4 10yr 4/4	SiLoCI	NCM
G0.24	28-38	10yr 4/4 10yr 6/8	SiLoCI	NCM
G5.25	0-25	10yr 4/4	SiLoCI	NCM
03.23	25-35	10yr 4/4	SiLoCl	NCM
G5.26	0-27	10yr 4/4	SiLoCl	NCM
03.20	27-37	10yr 6/8	SiLoCl	NCM
G5.27	0-27	10yr 4/4	SiLoCl	NCM
50.21	27-37	10yr 6/8	SiLoCl	NCM
G5.28	0-25	10yr 4/4	SiLoCl	NCM
350	25-35	10yr 6/8	SiLoCl	NCM
G5.29	0-24	10yr 4/4	SiLoCl	NCM
	24-34	10yr 6/8	SiLoCl	NCM
G5.30	0-22	10yr 4/4	SiLoCl	NCM
	22-32	10yr 6/8	SiLoCl	NCM
G5.31	0-27	10yr 4/3	SiLo	NCM
	27-37	10yr 6/2	SiLo	NCM
G5.32	0-28	10yr 4/3	SiLo	NCM
	28-38	10yr 6/2	SiLo	NCM
G5.33	0-26	10yr 4/3	SiLo	NCM
	26-36	10yr 6/2	SiLo	NCM
G5.34	0-26	10yr 4/3	SiLo	NCM
			SiLo	NCM

G5.35	0-28	10yr 4/3	SiLo	NCM
20.00	28-38	10yr 6/2	SiLo	NCM
G5.36	0-32	10yr 4/3	SiLo	NCM
00.00	32-42	10yr 6/2	SiLo	NCM
G5.37	0-30	10yr 4/3	SiLo	NCM
	30-40	10yr 6/2	SiLo	NCM
G5.38	0-25	10yr 4/3	SiLo	NCM
00.00	25-35	10yr 6/2	SiLo	NCM
G5.39	0-28	10yr 4/3	SiLo	NCM
	28-38	10yr 6/2	SiLo	NCM
G5.40	0-28	10yr 4/3	SiLo	NCM
	28-38	10yr 6/2	SiLo	NCM
G5.41	0-28	10yr 4/3	SaCILo	NCM
	28-38	10yr 5/3	SaCILo	NCM
G5.42	0-23	10yr 4/2	SaCILo	NCM
	23-33	10yr 5/3	SaCILo	NCM
G5.43	0-22	10yr 4/2	SaCILo	NCM
	22-32	10yr 5/3	SaCILo	NCM
G5.44	0-11	10yr 4/2	SaCILo	NCM
	11-21	10yr 5/3	SaCILo	NCM
G5.45	0-30	10yr 4/2	SaCILo	NCM
00110	30-40	10yr 5/3	SaCILo	NCM
G5.46	0-18	10yr 4/2	SaCILo	NCM
00110	18-28	10yr 5/3	SaCILo	NCM
G5.47	0-16	10yr 4/2	SaCILo	NCM
20.17	16-26	10yr 5/3	SaCILo	NCM
G5.48	0-19	10yr 4/2	SaCILo	NCM
30.10	19-29	10yr 5/3	SaCILo	NCM
G5.49	0-24	10yr 4/2	SaCILo	NCM
30.17	24-34	10yr 5/3	SaCILo	NCM
G5.50	0-29	10yr 4/2	SaCILo	NCM
30.00	29-39	10yr 5/3	SaCILo	NCM
G5.51	0-30	10yr 4/4	SiLoCl	NCM
00.01	30-40	10yr 6/8	SiLoCl	NCM
G5.52	0-29	10yr 4/3	SiLo	NCM
	29-39	10yr 6/2	SiLo	NCM
G5.53	0-30	10yr 4/4	SiLo	NCM
	30-40	10yr 8/1	SiCILo	NCM
G5.54	0-23	10ýr 4/2	SiLo	NCM
	23-33	2.5y 5/4	SiCILo	NCM
G5.55	0-28	10yr 4/4	SiLoCl	NCM
	28-38	10yr 6/8	SiLoCl	NCM
G5.56	0-26	10yr 4/3	SaCILo	NCM
	26-36	10yr 5/3	SaCILo	NCM
G5.57	0-30	10yr 4/3	SiLo	NCM
	30-40	10yr 6/2	SiLo	NCM
G5.58	0-29	10yr 4/4	SiLo	NCM
05.50	29-39	10yr 8/1	SiCILo	NCM
G5.59	0-26	10yr 4/2	SiLo	NCM
OF (0	26-36	2.5y 5/4	SiCILo	NCM NCM
G5.60	0-23	10yr 4/2	SaCILo	NCM
C/ 01	23-33	10yr 5/3	SaCILo	NCM
G6.01	0-32	10yr 4/4	SiLo	NCM NCM
C 6 0 2	32-42	10yr 6/4	SiCILo	NCM NCM
G6.02	0-26	10yr 4/3	SiLo	NCM NCM
C 6 0 2	26-36	10yr 6/2	SiLo	NCM NCM
G6.03	0-21	10yr 4/4	SiLoCl	NCM

	To a co	Tana dan	Tou or	Tuest
	21-31	10yr 6/8	SiLoCl	NCM
G6.04	0-21	10yr 4/4	SiLoCl	NCM
	21-31	10yr 6/8	SiLoCl	NCM
G6.05	0-26	10yr 4/3	SiLo	NCM
	26-36	10yr 6/2	SiLo	NCM
G6.06	0-30	10yr 4/4	SiLo	NCM
	30-40	10yr 6/4	SiCILo	NCM
G6.07	0-20	10yr 4/4	SiLoCl	NCM
	20-30	10yr 6/8	SiLoCl	NCM
G6.08	0-27	10yr 4/3	SiLo	NCM
	27-37	10yr 6/2	SiLo	NCM
G6.09	0-30	10ýr 4/4	SiLo	NCM
	30-40	10yr 8/1	SiCILo	NCM
G6.10	0-27	10yr 4/4	SiLoCl	NCM
	27-37	10yr 6/8	SiLoCl	NCM
G6.11	0-30	10yr 4/4	SiLo	NCM
	30-40	10yr 6/4	SiCILo	NCM
G6.12	0-28	10yr 4/3	SiLo	NCM
JJZ	28-38	10yr 6/2	SiLo	NCM
G6.13	0-20	10yr 6/2	SiLoCl	NCM
00.13	20-30	10yr 4/4 10yr 6/8	SiLoCl	NCM
G6.14	0-28	10yr 4/4	SiLo	NCM
00.14	28-38	10yr 4/4	SiCILo	NCM
G6.15	0-26	10yr 4/3	SiLo	NCM
G0.15	26-36	10yr 4/3	SiLo	NCM
G6.16	0-28	10yr 6/2 10yr 4/4	SiLo	NCM
G0.10	28-38	10yr 4/4 10yr 6/4	SiCILo	NCM
G6.17	0-20	10yr 6/4 10yr 4/4	SiLoCl	NCM
G0.17	20-30		SiLoCI	NCM
C/ 10		10yr 6/8		
G6.18	0-27	10yr 4/3	SiLo SiLo	NCM NCM
C/ 10	27-37	10yr 6/2		NCM NCM
G6.19	0-29	10yr 4/4	SiLo	NCM NOM
C/ 20	29-39	10yr 6/4	SiCILo	NCM Wester NCM
G6.20	0-20	10yr 4/4	SiLoCl	Water; NCM
G6.21	0-26	10yr 4/3	SiLo	NCM No.
0/.00	26-36	10yr 6/2	SiLo	NCM
G6.22	0-28	10yr 4/4	SiLo	NCM
04.00	28-38	10yr 6/4	SiCILo	NCM
G6.23	0-34	10yr 4/4	SiLoCl	NCM
	34-36	10yr 6/8	SiLoCl	Water; NCM
G6.24	0-32	10yr 4/3	SiLo	NCM
0.4.0-	32-42	10yr 6/2	SiLo	NCM
G6.25	0-31	10yr 4/4	SiLo	NCM
	31-41	10yr 6/4	SiCILo	NCM
G6.26	0-29	10yr 4/4	SiLo	NCM
	29-39	10yr 6/4	SiCILo	NCM
G6.27	0-29	10yr 4/4	SiLoCl	NCM
	29-39	10yr 6/8	SiLoCL	NCM
G6.28	0-28	10yr 4/3	SiLo	NCM
	28-38	10yr 6/2	SiLo	NCM
G6.29	0-28	10yr 4/4	SiLo	NCM
	28-38	10yr 6/4	SiCILo	NCM
G6.30	0-27	10ýr 4/3	SiLo	NCM
	27-37	10yr 6/2	SiLo	NCM
G6.31	0-25	10yr 4/2	SiLo	NCM
	25-35	10yr 6/8	SiCILo	NCM
G6.32	0-25	10yr 4/4	SaCILo	NCM
	25-35	10yr 5/3	SaCILo	NCM
		,		•

G6.33	0-24	10yr 4/2	SiLo	NCM
00.55	24-34	10yr 4/2	SiCILo	NCM
G6.34	0-19	10yr 4/3	SaCILo	NCM
00.01	19-29	10yr 5/2	SaCILo	NCM
G6.35	0-25	10yr 4/2	SiLo	NCM
30.00	25-35	10yr 6/8	SiCILo	NCM
G6.36	0-16	10yr 4/3	SaCILo	NCM
20.00	16-26	10yr 5/2	SaCILo	NCM
G6.37	0-26	10yr 4/2	SiLo	NCM
	26-36	10yr 6/8	SiCILo	NCM
G6.38	0-19	10yr 4/3	SaCILo	NCM
	19-29	10yr 5/2	SaCILo	NCM
G6.39	0-21	10yr 4/2	SiLo	NCM
	21-31	10ýr 6/8	SiCILo	NCM
G6.40	0-23	10ýr 4/2	SaCILo	NCM
	23-33	10yr 5/3	SaCILo	NCM
G6.41	0-22	10yr 4/2	SiLo	NCM
	22-32	10yr 6/8	SiCILo	NCM
G6.42	0-28	10yr 4/2	SaCILo	NCM
	28-38	10yr 5/3	SaCILo	NCM
G6.43	0-25	10yr 4/2	SiLo	NCM
	25-35	10yr 6/8	SiCILo	NCM
G6.44	0-22	10yr 4/2	SaCILo	NCM
	22-32	10yr 5/3	SaCILo	NCM
G6.45	0-24	10yr 4/2	SiLo	NCM
	24-34	10yr 6/8	SiCILo	NCM
G6.46	0-21	10yr 4/2	SaCILo	NCM
	21-31	10yr 5/3	SaCILo	NCM
G6.47	0-24	10yr 4/2	SiLo	NCM
0.4.10	24-34	10yr 6/8	SiCILo	NCM
G6.48	0-26	10yr 4/2	SaCILo	NCM
0/.40	26-36	10yr 5/3	SaCILo	NCM
G6.49	0-17	10yr 4/2	SaCILo	NCM
0/ 50	17-27	10yr 5/3	SaCILo	NCM NOM
G6.50	0-20	10yr 4/2	SaCILo	NCM NOM
C/ F1	20-30	10yr 5/3	SaCILo	NCM NCM
G6.51	0-25 25-35	10yr 4/2	SiLo	NCM NCM
G6.52	0-23	10yr 6/8 10yr 4/2	SiCILo SaCILo	NCM
G0.32	23-33	10yr 4/2	SaCILo	NCM
G6.53	0-26	10yr 3/3	SiLo	NCM
UU.JJ	26-36	10yr 4/2 10yr 6/8	SiCILo	NCM
G6.54	0-18	10yr 4/2	SaCILo	NCM
00.34	18-28	10yr 5/3	SaCILo	NCM
G6.55	0-20	10yr 4/2	SiLo	NCM
30.00	20-30	10yr 4/2	SiCILo	NCM
G6.56	0-23	10yr 4/3	SaCILo	NCM
33.33	23-33	10yr 5/4	CILo	NCM
G6.57	0-21	10yr 4/2	SiLo	NCM
23.37	21-31	10yr 6/8	SiCILo	NCM
G6.58	0-19	10yr 4/2	SaCILo	NCM
	19-29	10yr 5/3	SaCILo	NCM
G6.59	0-24	10yr 4/2	SiLo	NCM
	24-30	10yr 2/2	SiCllo	NCM
	30-37	10yr 6/8	SiCllo	NCM
G6.60	0-24	10yr 4/2	SaCILo	NCM
	24-34	10yr 5/3	SaCILo	NCM
G7.01	0-31	10yr 4/3	SiLo	NCM
	-			

	31-41	10 m 4/2	Cil o	INIONA
G7.02	0-29	10yr 6/2	SiLo SiLo	NCM NCM
G7.UZ		10yr 4/3		
07.00	29-39	10yr 6/2	SiLo	NCM NCM
G7.03	0-32	10yr 4/3	SiLo	NCM NCM
07.04	32-42	10yr 6/2	SiLo	NCM NCM
G7.04	0-31	10yr 4/3	SiLo	NCM NCM
07.05	31-41	10yr 6/2	SiLo	NCM
G7.05	0-32	10yr 4/3	SiLo	NCM
07.04	32-42	10yr 6/2	SiLo	NCM
G7.06	0-30	10yr 4/3	SiLo	NCM
	30-40	10yr 6/2	SiLo	NCM
G7.07	0-32	10yr 4/3	SiLo	NCM
	32-42	10yr 6/2	SiLo	NCM
G7.08	0-31	10yr 4/3	SiLo	NCM
	31-41	10yr 6/2	SiLo	NCM
G7.09	0-31	10yr 4/3	SiLo	NCM
	31-41	10yr 6/2	SiLo	NCM
G7.10	0-30	10yr 4/3	SiLo	NCM
	30-40	10yr 6/2	SiLo	NCM
G7.11	0-27	10yr 4/2	SiLo	NCM
	27-37	10ýr 6/8	SiCILo	NCM
G7.12	0-29	10yr 4/2	SiLo	NCM
	29-39	10ýr 6/8	SiCILo	NCM
G7.13	0-25	10ýr 4/2	SiLo	NCM
	25-35	10yr 6/8	SiCILo	NCM
G7.14	0-28	10yr 4/2	SiLo	NCM
	28-38	10yr 6/8	SiCILo	NCM
G7.15	0-35	10yr 4/2	SiLo	Water; NCM
G7.16	0-30	10yr 4/2	SiLo	Water; NCM
G7.17	0-30	10yr 4/2	SiLo	NCM
	30-40	10yr 6/8	SiCILo	NCM
G7.18	0-29	10yr 4/2	SiLo	NCM
	29-39	10yr 6/8	SiCILo	NCM
G7.19	0-26	10yr 4/2	SiLo	NCM
	26-36	10yr 6/8	SiCILo	NCM
G7.20	0-25	10yr 4/2	SiLo	NCM
07120	25-35	10yr 6/8	SiCILo	NCM
G7.21	0-32	10yr 4/3	SiLoCl	NCM
07121	32-42	10yr 6/6	SiLoCl	NCM
G7.22	0-30	10yr 4/3	SiLoCl	NCM
07.22	30-40	10yr 6/6	SiLoCl	NCM
G7.23	0-26	10yr 4/3	SiLoCI	NCM
07.20	26-36	10yr 6/6	SiLoCl	NCM
G7.24	0-29	10yr 4/3	SiLoCI	NCM
U1.27	29-39	10yr 6/6	SiLoCI	NCM
G7.25	0-30	10yr 4/3	SiLoCI	NCM
U1.ZU	30-40	10yr 4/3	SiLoCI	NCM
G7.26	0-28	10yr 4/3	SiLoCI	NCM
07.20	28-38	10yr 4/3	SiLoCI	NCM
G7.27	0-27	10yr 6/6	SiLoCl	NCM
01.21	27-37	10yr 4/3	SiLoCl	NCM
C7 20				NCM
G7.28	0-30	10yr 4/3	SiLoCI	
C7 20	30-32	10yr 6/6	SiLoCI	Water; NCM
G7.29	0-30	10yr 4/3	SiLoCI	NCM NCM
C7.20	30-40	10yr 6/6	SiLoCI	NCM NCM
G7.30	0-34	10yr 4/3	SiLoCl	NCM NCM
C7 21	34-44	10yr 6/6	SiLoCl	NCM Dealer NCM
G7.31	0-18	10yr 4/3	SaCILo	Rocks; NCM

G7.32	0-24	10yr 4/3	SaCILo	NCM
G7.32	24-34	10yr 4/3	SaCILo	NCM
G7.33	0-28	10yr 3/2 10yr 4/3	SaCILo	NCM
G1.33	28-38	10yr 4/3	SaCILo	NCM
G7.34	0-30		SaCILo	NCM
G7.34		10yr 4/3		NCM
G7.35	30-40	10yr 5/2	SaCILo SaCILo	NCM
G7.35	0-26	10yr 4/3	SaCILo	
G7.36	26-36 0-28	10yr 5/3 10yr 4/3	SaCILo	NCM NCM
G7.30	28-38	10yr 4/3	SaCILo	NCM
G7.37	0-25	10yr 3/2 10yr 4/3	SaCILo	NCM
G1.31	25-35	10yr 4/3	SaCILo	NCM
G7.38	0-27	10yr 3/2 10yr 4/3	SaCILo	NCM
G7.30	27-37	10yr 5/2	SaCILo	NCM
G7.39	0-10	10yr 3/2 10yr 4/3	SaCILo	Water; NCM
G7.40	0-10	10yr 4/3	SaCILo	NCM
G7.40	18-28	10yr 5/3	SaCILo	NCM
G7.41	0-32	10yr 3/3	SiLo	NCM
G7.41	32-42	10yr 4/4 10yr 5/3	SiCILo	NCM
G7.42	0-32		SiLo	NCM
G7.4Z	32-42	10yr 4/4 10yr 5/3	SiCILo	NCM
G7.43	0-28	10yr 4/4	SiLo	NCM
G7.43	28-38	10yr 5/3	SiCILo	NCM
G7.44	0-30	10yr 4/4	SiLo	NCM
G7.44	30-40	10yr 5/3	SiCILo	NCM
G7.45	0-30	10yr 4/4	SiLo	NCM
G7.43	30-40	10yr 5/3	SiCILo	NCM
G7.46	0-30	10yr 4/4	SiLo	NCM
07.40	30-40	10yr 5/3	SiCILo	NCM
G7.47	0-31	10yr 4/4	SiLo	NCM
07.47	31-41	10yr 6/4	SiCILo	NCM
G7.48	0-30	10yr 4/4	SiLo	NCM
07.40	30-40	10yr 6/4	SiCILo	NCM
G7.49	0-26	10yr 4/4	SiLo	NCM
07.47	26-36	10yr 6/4	SiCILo	NCM
G7.50	0-29	10yr 4/4	SiLo	NCM
07.50	29-39	10yr 6/4	SiCILo	NCM
G7.51	0-26	10yr 4/3	SiLo	NCM
07.01	26-36	10yr 6/2	SiLo	NCM
G7.52	0-10	10yr 4/3	SaCILo	NCM
07.02	10-20	10yr 5/2	SaCILo	NCM
G7.53	0-20	10yr 3/4	SiLo	NCM
37.00	20-30	10yr 7/3	SiCILo	NCM
G7.54	0-18	10yr 4/3	SiLoCl	NCM
3	18-28	10yr 6/6	SiLoCl	NCM
G7.55	0-19	10yr 4/2	SiLo	NCM
37.00	19-29	10yr 6/8	SiCILo	NCM
G7.56	0-22	10yr 4/3	SiLo	NCM
37.00	22-32	10yr 6/2	SiLo	NCM
G7.57	0-8	10yr 4/3	SaCILo	NCM
2	8-18	10yr 5/2	SaCILo	NCM
G7.58	0-20	10yr 3/4	SiLo	NCM
27.00	20-30	10yr 7/3	SiCILo	NCM
G7.59	0-11	10yr 4/3	SaCILo	NCM
27.07	11-21	10yr 5/2	SaCILo	NCM
G7.60	0-20	10yr 4/4	SiLo	NCM
37.00	20-30	10yr 7/3	SiCILo	NCM
G8.01	0-24	10yr 4/6	SiLo	NCM
00.01	0 2 1	1031 1/0	OILO	1140141

	0.4.0.4	10 5/0	lou	luou.
	24-34	10yr 5/8	SiLo	NCM
G8.02	0-31	10yr 4/3	SiLoCl	NCM
	31-41	10yr 6/8	SiLoCl	NCM
G8.03	0-27	10yr 4/3	SiLo	NCM
	27-37	10yr 6/2	SiLo	NCM
G8.04	0-27	10yr 4/3	SiLo	NCM
	27-37	10yr 6/2	SiLo	NCM
G8.05	0-22	10yr 4/3	SiLoCl	NCM
	22-32	10yr 6/8	SiLoCl	NCM
G8.06	0-27	10yr 4/3	SiLo	NCM
	27-37	10yr 6/2	SiLo	NCM
G8.07	0-26	10yr 4/3	SiLoCl	NCM
	26-36	10yr 6/8	SiLoCl	NCM
G8.08	0-28	10yr 4/3	SiLoCl	NCM
30.00	28-38	10yr 6/8	SiLoCl	NCM
G8.09	0-30	10yr 4/3	SiLo	NCM
30.07	30-40	10yr 6/2	SiLo	NCM
G8.10	0-30	10yr 4/3	SiLoCl	NCM
00.10	30-40	10yr 6/8	SiLoCl	NCM
G8.11	0-33	10yr 4/4	SiLo	NCM
G0.11	33-43	10yr 7/3	SiCILo	NCM
G8.12	0-19	10yr 4/4	SaCILo	NCM
G0.12		10yr 4/4 10yr 5/2		NCM
C0 12	19-29		SaCILo	NCM
G8.13	0-30	10yr 4/4	SiLo	
00.14	30-40	10yr 7/3	SiCILo	NCM NCM
G8.14	0-24	10yr 4/4	SaCILo	NCM
00.15	24-34	10yr 5/2	SaCILo	NCM
G8.15	0-21	10yr 4/2	SiLo	NCM
	21-31	10yr 6/8	SiCILo	NCM
G8.16	0-27	10yr 4/2	SiLo	NCM
	27-37	10yr 6/8	SiCILo	NCM
G8.17	0-25	10yr 4/4	SiLo	Water; NCM
G8.18	0-19	10yr 4/4	SaCILo	NCM
	19-29	10yr 5/2	SaCILo	NCM
G8.19	0-25	10yr 4/2	SiLo	NCM
	25-35	10yr 6/8	SiCILo	NCM
G8.20	0-29	10yr 4/4	SiLo	NCM
	29-39	10yr 7/3	SiCILo	NCM
G9.01	0-26	10yr 4/2	SiLo	NCM
	26-36	10yr 6/8	SiLo	NCM
G9.02	0-24	10yr 4/2	SiLo	NCM
	24-34	10yr 6/8	SiLo	NCM
G9.03	0-25	10yr 4/2	SiLo	NCM
	25-35	10ýr 6/8	SiLo	NCM
G9.04	0-26	10yr 4/2	SiLo	NCM
	26-36	10yr 6/8	SiLo	NCM
G9.05	0-21	10yr 4/2	SiLo	NCM
	21-31	10yr 6/8	SiLo	NCM
G9.06	0-26	10yr 4/2	SiLo	NCM
	26-36	10yr 6/8	SiLo	NCM
G9.07	0-25	10yr 4/2	SiLo	NCM
_ ,,,,,	25-35	10yr 6/8	SiLo	NCM
G9.08	0-26	10yr 4/2	SiLo	NCM
37.00	26-36	10yr 6/8	SiLo	NCM
G9.09	0-29	10yr 4/2	SiLo	NCM
07.07	29-39	10yr 4/2	SiLo	NCM
G9.10	0-23	10yr 6/6	SiLo	NCM
U 7. I U	23-33	10yr 4/2	SiLo	NCM
	۷۵-۵۵	10910/0	JILU	INCIVI

1974 1974 1974 1974 1976	00.11	In 05	140 440	Tour or	Ivor
G912	G9.11	0-25	10yr 4/3	SiLoCl	NCM
27.37 10yr 67 SIRCE NCM					
G913 G340 Dyr 4/3 SILOC NCM	G9.12				
39.44 10yr 67 SilbC NCM 10yr 67 Sil					
G914	G9.13				
Section Sect					
G915 O.29 10yr 4/3 SILOCI NCM	G9.14				
29.39 10yr 6/1 SLLOCI NCM		32-42	10yr 6/1	SiLoCl	NCM
G9 16	G9.15	0-29	10yr 4/3	SiLoCl	NCM
30.40 10yr 6/1 SILOCI NCM		29-39	10yr 6/1	SiLoCl	NCM
G9.17	G9.16	0-30	10yr 4/3	SiLoCl	NCM
G9.17		30-40	10ýr 6/1	SiLoCl	NCM
27-37	G9.17	0-27		SiLoCl	NCM
G918					
29-39	G9.18				
G9.19					
G9.20	G9 19				
G9.20	3,11,				
	G9 20				
G9.21	07.20				
Q9.22	G9 21				
G9.22 0-26 10yr 4/3 SiLo NCM 26-36 10yr 6/2 SiLo NCM G9.23 0-27 10yr 4/3 SiLo NCM G9.24 0-25 10yr 4/3 SiLo NCM G9.25 0-25 10yr 4/3 SiLo NCM G9.25 0-25 10yr 5/4 SiLo NCM G9.26 0-24 10yr 4/3 SiLo NCM G9.26 0-24 10yr 4/3 SiLo NCM G9.27 0-24 10yr 4/3 SiLo NCM G9.28 0-23 10yr 4/3 SiLo NCM G9.29 0-24 10yr 4/3 SiLo NCM G9.29 0-24 10yr 4/3 SiLo NCM G9.30 0-28 10yr 4/3 SiLo NCM G9.31 10yr 4/3 SiLo NCM G9.32 0-15 10yr 4/3 SiLo NCM G9.33 0-14 10yr 4/3 S	U /. L I				
Company	C0 22				
G9.23	07.22				
27-37	C0 23				
G9.24 0.25 10yr 5/4 SiLo NCM G9.25 0.25 10yr 4/3 SiLo NCM G9.26 0.24 10yr 4/3 SiLo NCM G9.26 0.24 10yr 4/3 SiLo NCM G9.27 0.25 10yr 4/3 SiLo NCM G9.27 0.25 10yr 4/3 SiLo NCM G9.28 0.23 10yr 4/3 SiLo NCM G9.28 0.23 10yr 4/3 SiLo NCM G9.29 0.24 10yr 4/3 SiLo NCM G9.29 0.24 10yr 4/3 SiLo NCM G9.30 0.28 10yr 5/4 SiLo NCM G9.31 10yr 5/4 SiLo NCM G9.31 0.15 10yr 4/3 SiLo NCM G9.31 0.15 10yr 4/3 SaClLo NCM G9.32 0.19 10yr 4/3 SaClLo NCM G9.33 0.14 1	G9.23				
25-35	C0 24			SILU CILo	
G9.25 0-25 10yr 5/4 SiLo NCM G9.26 0-24 10yr 4/3 SiLo NCM G9.27 0-24 10yr 5/4 SiLo NCM G9.27 0-25 10yr 4/3 SiLo NCM G9.28 0-23 10yr 5/4 SiLo NCM G9.28 0-23 10yr 4/3 SiLo NCM G9.29 0-24 10yr 4/3 SiLo NCM G9.30 0-28 10yr 5/4 SiLo NCM G9.30 0-28 10yr 4/3 SiLo NCM G9.31 0-15 10yr 5/4 SiLo NCM G9.31 0-15 10yr 4/3 SaCILo NCM G9.32 0-19 10yr 4/3 SaCILo NCM G9.32 0-19 10yr 4/3 SaCILo NCM G9.33 0-14 10yr 4/3 SaCILo NCM G9.33 0-14 10yr 4/3 SaCILo NCM G9.34	G9.24			SILU CILo	
25-35 10yr 5/4 SiLo NCM	CODE			SILU CILo	
G9.26 0-24 10yr 4/3 SiLo NCM 69.27 0-25 10yr 4/3 SiLo NCM 69.28 0-23 10yr 4/3 SiLo NCM 69.28 0-23 10yr 4/3 SiLo NCM 69.29 0-24 10yr 4/3 SiLo NCM 69.29 0-24 10yr 4/3 SiLo NCM 69.30 0-28 10yr 4/3 SiLo NCM 69.30 0-28 10yr 5/4 SiLo NCM 69.31 0-15 10yr 5/4 SiLo NCM 69.32 0-19 10yr 4/3 SaClLo NCM 69.32 0-19 10yr 5/4 SiLo NCM 69.33 0-14 10yr 4/3 SaClLo NCM 69.33 0-14 10yr 4/3 SaClLo NCM 69.34 0-17 10yr 4/3 SaClLo NCM 69.35 0-19 10yr 4/4 SaClLo NCM 69.36	G9.23				
24-34 10yr 5/4 SiLo NCM	C0.2/				
G9.27 0-25 10yr 4/3 SiLo NCM G9.28 0-23 10yr 4/3 SiLo NCM G9.29 0-24 10yr 4/3 SiLo NCM G9.29 0-24 10yr 4/3 SiLo NCM G9.30 0-28 10yr 4/3 SiLo NCM G9.31 0-15 10yr 4/3 SiLo NCM G9.31 0-15 10yr 4/3 SaCILo NCM G9.32 0-19 10yr 4/3 SaCILo NCM G9.33 0-14 10yr 4/3 SaCILo NCM G9.33 0-14 10yr 4/3 SaCILo NCM G9.34 0-17 10yr 4/3 SaCILo NCM G9.35 0-19 10yr 4/3 SaCILo NCM G9.36 0-18 10yr 4/4 SaCILo NCM G9.35 0-19 10yr 4/4 SaCILo NCM G9.36 0-18 10yr 4/4 SaCILo NCM G9.37	G9.20				
25-35	CO 07				
G9.28 0-23 10yr 4/3 SiLo NCM 23-33 10yr 5/4 SiLo NCM G9.29 0-24 10yr 4/3 SiLo NCM G9.30 0-28 10yr 5/4 SiLo NCM G9.31 0-15 10yr 4/3 SaClLo NCM G9.31 0-15 10yr 4/3 SaClLo NCM G9.32 0-19 10yr 4/3 SaClLo NCM G9.33 0-14 10yr 4/3 SaClLo NCM G9.34 0-17 10yr 4/3 SaClLo NCM G9.34 0-17 10yr 4/3 SaClLo NCM G9.35 0-19 10yr 4/3 SaClLo NCM G9.36 0-19 10yr 4/4 SaClLo NCM G9.37 0-18 10yr 4/4 SaClLo NCM G9.38 0-21 10yr 4/4 SaClLo NCM G9.39 0-26 10yr 4/4 SaClLo NCM G9.39 0-26<	G9.27				
23-33	C0 00				
G9.29 0-24 10yr 5/4 SiLo NCM 69.30 0-28 10yr 4/3 SiLo NCM 69.31 0-15 10yr 5/4 SiLo NCM 69.31 0-15 10yr 4/3 SaCILo NCM 69.32 0-19 10yr 4/3 SaCILo NCM 69.32 0-19 10yr 4/3 SaCILo NCM 69.33 0-14 10yr 4/3 SaCILo NCM 69.34 0-17 10yr 4/3 SaCILo NCM 69.35 0-19 10yr 4/4 SaCILo NCM 69.35 0-19 10yr 4/4 SaCILo NCM 69.36 0-18 10yr 6/4 SaCILo NCM 69.37 0-18 10yr 6/4 SaCILo NCM 69.38 0-21 10yr 4/4 SaCILo NCM 69.39 0-26 10yr 6/4 SaCILo NCM 69.39 0-26 10yr 6/4 SaCILo NCM	G9.28				
24-34	00.00				
G9.30 0-28 10yr 4/3 SiLo NCM 28-38 10yr 5/4 SiLo NCM G9.31 0-15 10yr 4/3 SaCILo NCM 15-25 10yr 5/2 SaCILo NCM G9.32 0-19 10yr 4/3 SaCILo NCM G9.33 0-14 10yr 4/3 SaCILo NCM G9.34 0-17 10yr 4/3 SaCILo NCM G9.35 0-19 10yr 4/4 SaCILo NCM G9.35 0-19 10yr 4/4 SaCILo NCM G9.36 0-18 10yr 4/4 SaCILo NCM G9.37 0-18 10yr 4/4 SaCILo NCM G9.38 0-21 10yr 6/4 SaCILo NCM G9.39 0-26 10yr 4/4 SaCILo NCM G9.39 0-26 10yr 6/4 SaCILo NCM	G9.29				
28-38	00.00				
G9.31 0-15 10yr 4/3 SaCILo NCM 15-25 10yr 5/2 SaCILo NCM 69.32 0-19 10yr 4/3 SaCILo NCM 19-29 10yr 6/4 CILo NCM 69.33 0-14 10yr 4/3 SaCILo Water; NCM 69.34 0-17 10yr 4/3 SaCILo NCM 17-27 2.5y 5/4 SaCILo NCM 69.35 0-19 10yr 4/4 SaCILo NCM 69.36 0-18 10yr 6/4 SaCILo NCM 69.37 0-18 10yr 6/4 SaCILo NCM 69.38 0-21 10yr 6/4 SaCILo NCM 69.39 0-26 10yr 4/4 SaCILo NCM 69.39 0-26 10yr 6/4 SaCILo NCM	G9.30				
15-25	00.01				
G9.32 0-19 10yr 4/3 SaCILO NCM 19-29 10yr 6/4 CILO NCM G9.33 0-14 10yr 4/3 SaCILO Water; NCM G9.34 0-17 10yr 4/3 SaCILO NCM 17-27 2.5y 5/4 SaCILO NCM G9.35 0-19 10yr 4/4 SaCILO NCM G9.36 19-29 10yr 6/4 SaCILO NCM G9.36 0-18 10yr 4/4 SaCILO NCM G9.37 0-18 10yr 6/4 SaCILO NCM G9.38 0-21 10yr 6/4 SaCILO NCM G9.38 0-21 10yr 6/4 SaCILO NCM G9.39 0-26 10yr 4/4 SaCILO NCM G9.39 0-26 10yr 6/4 SaCILO NCM	G9.31				
19-29 10yr 6/4 CILO NCM					
G9.33	G9.32				
G9.34 0-17 10yr 4/3 SaCILO NCM 17-27 2.5y 5/4 SaCILO NCM G9.35 0-19 10yr 4/4 SaCILO NCM 19-29 10yr 6/4 SaCILO NCM G9.36 0-18 10yr 4/4 SaCILO NCM 18-28 10yr 6/4 SaCILO NCM G9.37 0-18 10yr 4/4 SaCILO NCM G9.38 0-21 10yr 6/4 SaCILO NCM G9.38 0-21 10yr 4/4 SaCILO NCM G9.39 0-26 10yr 6/4 SaCILO NCM G9.39 0-26 10yr 6/4 SaCILO NCM G9.39 0-26 10yr 6/4 SaCILO NCM					
17-27 2.5y 5/4 SaCILo NCM					
G9.35 O-19 10yr 4/4 SaCILO NCM G9.36 O-18 10yr 4/4 SaCILO NCM 18-28 10yr 6/4 SaCILO NCM G9.37 O-18 10yr 4/4 SaCILO NCM G9.38 O-21 10yr 4/4 SaCILO NCM SaCILO NCM SaCILO NCM G9.38 O-21 10yr 4/4 SaCILO NCM SaCILO NCM G9.38 O-21 10yr 4/4 SaCILO NCM G9.39 O-26 10yr 4/4 SaCILO NCM SaCILO NCM NCM SaCILO NCM SaCILO NCM NCM SaCILO NCM G9.39 O-26 10yr 4/4 SaCILO NCM	G9.34				
19-29 10yr 6/4 SaCILo NCM G9.36 0-18 10yr 4/4 SaCILo NCM 18-28 10yr 6/4 SaCILo NCM G9.37 0-18 10yr 4/4 SaCILo NCM 18-28 10yr 6/4 SaCILo NCM G9.38 0-21 10yr 4/4 SaCILo NCM G9.39 0-26 10yr 4/4 SaCILo NCM G9.39 0-26 10yr 6/4 SaCILo NCM Company 6/4 SaCILo NCM					
G9.36	G9.35				
18-28 10yr 6/4 SaCILo NCM G9.37 0-18 10yr 4/4 SaCILo NCM 18-28 10yr 6/4 SaCILo NCM G9.38 0-21 10yr 4/4 SaCILo NCM 21-31 10yr 6/4 SaCILo NCM G9.39 0-26 10yr 4/4 SaCILo NCM 26-36 10yr 6/4 SaCILo NCM					
G9.37	G9.36				
18-28 10yr 6/4 SaCILo NCM G9.38 0-21 10yr 4/4 SaCILo NCM 21-31 10yr 6/4 SaCILo NCM G9.39 0-26 10yr 4/4 SaCILo NCM 26-36 10yr 6/4 SaCILo NCM					
G9.38 0-21 10yr 4/4 SaCILo NCM 21-31 10yr 6/4 SaCILo NCM G9.39 0-26 10yr 4/4 SaCILo NCM 26-36 10yr 6/4 SaCILo NCM	G9.37				
21-31 10yr 6/4 SaCILo NCM G9.39 0-26 10yr 4/4 SaCILo NCM 26-36 10yr 6/4 SaCILo NCM					
G9.39	G9.38		10yr 4/4		
26-36 10yr 6/4 SaCILo NCM			10yr 6/4		
26-36 10yr 6/4 SaCILo NCM	G9.39		10yr 4/4		
G9.40 0-27 10yr 4/4 SaCILo NCM			10yr 6/4	SaCILo	NCM
	G9.40	0-27	10yr 4/4	SaCILo	NCM

	07.07	140 ///	lo ou	luou
00.44	27-37	10yr 6/4	SaCILo	NCM
G9.41	0-30	10yr 4/4	SiLo	NCM
	30-40	10yr 7/3	SiCILo	NCM
G9.42	0-30	10yr 4/4	SiLo	NCM
00.40	30-40	10yr 7/3	SiCILo	NCM
G9.43	0-30	10yr 4/4	SiLo	NCM
00.44	30-40	10yr 7/3	SiCILo	NCM
G9.44	0-30	10yr 4/4	SiLo	NCM
	30-40	10yr 7/3	SiCILo	NCM
G9.45	0-22	10yr 4/4	SiLo	Water; NCM
G9.46	0-31	10yr 4/4	SiLo	1 pc whiteware
00.47	31-41	10yr 7/3	SiCILo	NCM
G9.47	0-30	10yr 4/4	SiLo	NCM
00.40	30-40	10yr 7/3	SiCILo	NCM
G9.48	0-32	10yr 4/4	SiLo	NCM
22.12	32-42	10yr 7/3	SiCILo	NCM
G9.49	0-31	10yr 4/4	SiLo	NCM
22.52	31-41	10yr 7/3	SiCILo	NCM
G9.50	0-30	10yr 4/4	SiLo	NCM
	30-40	10yr 7/3	SiCILo	NCM
G9.51	0-21	10yr 4/2	SiLo	NCM
	21-31	10yr 6/8	SiCILo	NCM
G9.52	0-30	10yr 4/4	SiLo	NCM
	30-40	10yr 7/3	SiCILo	NCM
G9.53	0-22	10yr 4/2	SiLo	NCM
	22-32	10yr 6/8	SiCILo	NCM
G9.54	0-30	10yr 4/4	SiLo	NCM
	30-40	10yr 7/3	SiCILo	NCM
G9.55	0-26	10yr 4/4	SiLo	NCM
	26-36	10yr 7/3	SiCILo	NCM
G9.56	0-21	10yr 4/2	SiLo	NCM
	21-31	10yr 6/8	SiLo	NCM
G9.57	0-27	10yr 4/4	SiLo	NCM
	27-37	10yr 7/3	SiCILo	NCM
G9.58	0-20	10yr 4/2	SiLo	NCM
	20-30	10yr 6/8	SiLo	NCM
G9.59	0-30	10yr 4/4	SiLo	NCM
	30-40	10yr 7/3	SiCILo	NCM
G9.60	0-25	10yr 4/2	SiLo	NCM
	25-35	10yr 6/8	SiLo	NCM
G9.61	0-35	10yr 4/4	SiLoCl	Rocks; NCM
G9.62	0-33	10yr 4/4	SiLoCl	NCM
	33-44	10yr 5/2	SiLoCl	NCM
G9.63	0-30	10yr 4/3	SiLoCl	NCM
	30-42	10yr 5/2	SiLoCl	NCM
G9.64	0-25	10yr 4/3	SiLoCl	NCM
	25-35	10yr 5/2	SiLoCl	NCM
G9.65	0-30	10yr 4/3	SiLoCl	NCM
	30-40	10yr 6/6	SiLoCl	NCM
G9.66	0-26	10yr 4/3	SiLoCl	NCM
	26-40	10yr 6/6	SiLoCl	NCM
G9.67	0-30	10yr 4/3	SiLoCl	Rocks; NCM
G9.68	0-26	10yr 4/3	SiLo	NCM
	26-36	10yr 6/2	SiLo	NCM
G9.69	0-28	10yr 4/3	SiLoCl	NCM
	28-38	10yr 6/1	SiLoCl	NCM
G9.70	0-24	10yr 4/3	SiLo	NCM
	24-34	10yr 5/4	SiLo	NCM
			0.20	Intern

G9.71	0-25	10yr 4/4	SaCILo	NCM
U 7. / I	25-35	10yr 4/4	SaCILo	NCM
G9.72	0-23	10yr 4/3	SiLo	NCM
G7.172	23-33	10yr 6/2	SiLo	NCM
G9.73	0-30	10yr 4/4	SaCILo	NCM
07170	30-40	10yr 6/4	SaCILo	NCM
G9.74	0-33	10yr 4/4	SaCILo	NCM
<i></i>	33-43	10yr 6/4	SaCILo	NCM
G9.75	0-28	10yr 4/3	SiLo	NCM
	28-38	10yr 6/2	SiLo	NCM
G9.76	0-28	10yr 4/4	SaCILo	NCM
	28-38	10yr 6/4	SaCILo	NCM
G9.77	0-25	10yr 4/3	SiLo	NCM
	25-35	10yr 6/2	SiLo	NCM
G9.78	0-24	10yr 4/4	SaCILo	NCM
	24-34	2.5y 5/4	SaCILo	NCM
G9.79	0-17	10yr 4/4	SaCILo	NCM
	17-27	10yr 5/6	SaCILo	NCM
G9.80	0-18	10ýr 4/4	SaCILo	NCM
	18-28	10yr 5/6	SaCILo	NCM
H1.01	0-22	10yr 4/3	SaCILo	NCM
	22-32	10yr 5/4	SaCILo	NCM
H1.02	0-18	10yr 4/3	SaCILo	NCM
	18-28	10yr 5/4	SaCILo	NCM
H1.03	0-12	10yr 4/3	SaCILo	Rocks; NCM
H1.04	0-16	10yr 4/3	sacllo	NCM
	16-26	10yr 5/4	sacllo	NCM
H1.05	0-23	10yr 4/3	sacllo	NCM
	23-33	10yr 5/4	sacllo	NCM
H1.06	0-21	10yr 4/3	sacllo	NCM
	21-31	10yr 5/4	sacllo	NCM
H1.07	0-8	10yr 4/3	sacllo	Rocks; NCM
H1.08	0-13	10yr 4/3	SaCILo	NCM
	13-23	10yr 6/3	SaCILo	NCM
H1.09	0-24	10yr 4/3	SaCILo	Rocks; NCM
H1.10	0-12	10yr 4/3	SaCILo	Rocks; NCM
H1.11	0-22	10yr 4/2	SiLo	NCM
	22-32	10yr 6/8	SiLo	NCM
H1.12	0-24	10yr 4/2	SiLo	NCM
114.40	24-34	10yr 6/8	SiLo	NCM
H1.13	0-22	10yr 4/2	SiLo	NCM
111 1 4	22-32	10yr 6/8	SiLo	NCM
H1.14	0-23	10yr 4/2	SiLo	NCM NCM
111 15	23-33	10yr 6/8	SiLo	NCM NCM
H1.15	0-20	10yr 4/2	SiLo	NCM NCM
111 17	20-30	10yr 6/8	SiLo	NCM NCM
H1.16	0-24	10yr 4/2	SiLo	NCM NCM
111 17	24-34	10yr 6/8	SiLo	NCM Pagira NCM
H1.17	0-24	10yr 4/2	SiLo SiLo	Rocks; NCM
H1.18	0-30	10yr 4/2		Rocks; NCM
H1.19	0-24	10yr 4/2	SiLo SiLo	NCM NCM
LI1 20	24-34	10yr 6/8		
H1.20	0-24 24-34	10yr 4/2	SiLo SiLo	NCM NCM
H1.21	0-7	10yr 6/8	SiLo	Rocks; NCM
H1.21 H1.22	0-7	10yr 4/3	SiLo	
111.22	30-40	10yr 4/3 10yr 5/4	SiCILo	NCM NCM
L1 22	0-28	10yr 5/4 10yr 4/3	SiLo	NCM
H1.23	U-28	TUYL 4/3	SILU	INCIVI

	20.20	10. m F/4	CICIL	NOM
111 04	28-38	10yr 5/4	SiCIL0	NCM
H1.24	0-28	10yr 4/3	SiLo	NCM NCM
LI1 OF	28-38	10yr 5/4	SiCILo	NCM NOM
H1.25	0-29	10yr 4/3	SiLo	NCM Nom
111.07	29-39	10yr 5/4	SiCILo	NCM
H1.26	0-29	10yr 4/3	SiLo	NCM NOM
114.07	29-39	10yr 5/4	SiCILo	NCM
H1.27	0-32	10yr 4/3	SiLo	NCM
114.00	32-42	10yr 5/4	SiCILo	NCM
H1.28	0-15	10yr 4/3	SiLo	Rocks; NCM
H1.29	0-30	10yr 4/3	SiLo	NCM
	30-40	10yr 5/4	SiCILo	NCM
H1.30	0-30	10yr 4/3	SiLo	NCM
	30-40	10yr 5/4	SiCILo	NCM
H1.31	0-11	10yr 4/3	SaCILo	NCM
	11-21	10yr 6/4	SaCILo	NCM
H1.32	0-14	10yr 4/3	SaCILo	NCM
	14-24	10yr 6/4	SaCILo	NCM
H1.33	0-19	10yr 4/3	SaCILo	NCM
	19-29	10yr 6/4	SaCILo	NCM
H1.34	0-22	10yr 4/3	SaCILo	NCM
	22-32	10yr 6/4	SaCILo	NCM
H1.35	0-17	10yr 4/3	SaCILo	NCM
	17-27	10yr 6/4	SaCILo	NCM
H1.36	0-21	10yr 4/3	SaCILo	NCM
	21-31	10yr 6/4	SaCILo	NCM
H1.37	0-18	10yr 4/3	SaCILo	NCM
	18-38	10yr 6/4	SaCILo	NCM
H1.38	0-21	10yr 4/3	SaCILo	NCM
	21-31	10yr 6/4	SaCILo	NCM
H1.39	0-24	10yr 4/3	SaCILo	NCM
	24-34	10yr 6/4	SaCILo	NCM
H1.40	0-9	10yr 4/3	SaCILo	NCM
	9-19	10yr 6/4	SaCILo	NCM
H1.41	0-21	10yr 4/2	SiLo	NCM
	21-31	10yr 6/8	SiLo	NCM
H1.42	0-25	10yr 4/2	SiLo	Rocks; NCM
H1.43	0-29	10yr 4/2	SiLo	Rocks; NCM
H1.44	0-20	10yr 4/2	SiLo	NCM
	20-30	10yr 6/8	SiLo	NCM
H1.45	0-21	10yr 4/2	SiLo	NCM
	21-31	10yr 6/8	SiLo	NCM
H1.46	0-30	10yr 4/2	SiLo	NCM
	30-40	10yr 6/8	SiLo	NCM
H1.47	0-24	10yr 4/2	SiLo	NCM
	24-34	10yr 6/8	SiLo	NCM
H1.48	0-20	10yr 4/2	SiLo	NCM
	20-30	10yr 6/8	SiLo	NCM
H1.49	0-21	10yr 4/2	SiLo	NCM
,	21-31	10yr 6/8	SiLo	NCM
H1.50	0-30	10yr 4/2	SiLo	Rocks; NCM
H1.51	0-31	10yr 4/3	SiLo	NCM
111.01	31-41	10yr 5/4	SiCILo	NCM
H1.52	0-25	10yr 4/3	SiLo	Rocks; NCM
H1.53	0-23	10yr 4/3	SiLo	NCM
111.00	30-40	10yr 5/4	SiCILo	NCM
H1.54	0-20	10yr 4/3	SiLo	Rocks; NCM
H1.55	0-20	10yr 4/3	SiLo	NCM
111.JJ	0-21	10 yr 4/3	JILU	INOINI

	31-41	10yr 5/4	SiCILo	NCM
H1.56	0-30	10yr 4/3	SiLo	NCM
111.50	30-40	10yr 5/4	SiCILo	NCM
H1.57	0-31	10yr 4/3	SiLo	NCM
111.57	31-41	10yr 5/4	SiCILo	NCM
H1.58	0-25	10yr 4/3	SiLo	Rocks; NCM
H1.59	0-28	10yr 4/3	SiLo	NCM
111.57	28-38	10yr 5/4	SiCILo	NCM
H1.60	0-30	10yr 4/3	SiLo	NCM
111.00	30-40	10yr 5/4	SiCILo	NCM
H1.61	0-17	10yr 4/3	SaCILo	NCM
111.01	17-27	10yr 6/4	SaCILo	NCM
H1.62	0-22	10yr 3/3	SaCILo	NCM
111.02	22-32	10yr 5/3	SaCILo	NCM
H1.63	0-23	10yr 3/3	SaCILo	NCM
111.05	23-33	10yr 5/3	SaCILo	NCM
H1.64	0-24	10yr 4/3	SaCILo	NCM
111.04	24-34	10yr 5/4	SaCILo	NCM
H1.65	0-28	10yr 4/3	SaCILo	NCM
111.05	28-38	10yr 5/4	SaCILo	NCM
H1.66	0-31	10yr 4/3	SaCILo	NCM
111.00	31-41	10yr 5/4	SaCILo	NCM
H1.67	0-26	10yr 4/3	SaCILo	NCM
111.07	26-36	10yr 5/4	SaCILo	NCM
H1.68	0-24	10yr 4/3	SaCILo	NCM
111.00	24-34	10yr 4/3	SaCILo	NCM
H1.69	0-22	10yr 4/3	SaCILo	NCM
П1.09	22-32	10yr 4/3	SaCILo	NCM
H1.70	0-23	10yr 4/3	SaCILo	NCM
111.70	23-33	10yr 4/3	SaCILo	NCM
H1.71	0-21	10yr 4/2	SiLo	NCM
111.71	21-31	10yr 4/2	SiLo	NCM
H1.72	0-25	10yr 4/2	SiLo	NCM
111.72	25-35	10yr 4/2	SiLo	NCM
H1.73	0-20	10yr 4/2	SiLo	NCM
111.73	20-30	10yr 4/2	SiLo	NCM
H1.74	0-26	10yr 4/2	SiLo	NCM
111.74	26-36	10yr 4/2	SiLo	NCM
H1.75	0-19	10yr 4/2	SiLo	NCM
111.75	19-29	10yr 4/2	SiLo	NCM
H1.76	0-18	10yr 4/2	SiLo	NCM
111.70	18-28	10yr 4/2 10yr 6/8	SiLo	NCM
H1.77	0-24	10yr 4/2	SiLo	NCM
111.//	24-34	10yr 4/2 10yr 6/8	SiLo	NCM
H1.78	0-25	10yr 4/2	SiLo	NCM
111.70	25-35	10yr 4/2 10yr 6/8	SiLo	NCM
H1.79	0-22	10yr 4/2	SiLo	NCM
111./7	22-32	10yr 4/2	SiLo	NCM
H1.80	0-25	10yr 6/8	SiLo	NCM
111.00	25-35	10yr 4/2 10yr 6/8	SiLo	NCM
H1.81	0-31	10yr 4/3	SiLo	NCM
111.01	31-41	10yr 4/3	SiCILo	NCM
L1 00	0-35			NCM
H1.82	35-45	10yr 4/3 10yr 5/4	SiLo SiCILo	NCM
L1 02	0-33			NCM
H1.83	33-43	10yr 4/3	SiLo	
LI1 0 <i>1</i>		10yr 5/4	SiCILo	NCM NCM
H1.84	0-35	10yr 4/3	SiLo	NCM NCM
	35-45	10yr 5/4	SiCILo	NCM

H1.85	0.24	10ur 1/2	Cilo	NCM
H1.85	0-34 34-44	10yr 4/3 10yr 5/4	SiLo SiCILo	NCM
111.07				
H1.86	0-20	10yr 4/3	SiLo	Rocks; NCM
H1.87	0-34	10yr 4/3	SiLo	NCM NCM
111.00	34-44	10yr 5/4	SiCIL0	NCM NCM
H1.88	0-36	10yr 4/3	SiLo	NCM NCM
111.00	36-46	10yr 5/4	SiCIL0	NCM NCM
H1.89	0-33 33-43	10yr 4/3 10yr 5/4	SiLo SiCILo	NCM NCM
H1.90	0-35	10yr 4/3	SiLo	NCM
П1.90	35-45	10yr 4/3	SiCILo	NCM
H1.91	0-30	10yr 3/4 10yr 4/2	SiLo	Rocks; NCM
H1.92	0-30	10yr 4/2	SiLo	Rocks; NCM
H1.93	0-30	10yr 4/3	SaCILo	NCM
П1.93	28-38	10yr 4/3	SaCILo	NCM
H1.94	0-27	10yr 4/2	SiLo	NCM
111.94	27-37	10yr 4/2	SiLo	NCM
H1.95	0-34	10yr 4/3	SiLo	NCM
111.70	34-44	10yr 5/4	SiCILo	NCM
H1.96	0-15	10yr 3/4 10yr 4/3	SaCILo	NCM
111.70	15-25	10yr 4/3	SaCILo	NCM
H1.97	0-21	10yr 4/2	SiLo	NCM
111.77	21-31	10yr 4/2	SiLo	NCM
H1.98	0-34	10yr 4/3	SiLo	NCM
111.70	34-44	10yr 5/4	SiCILo	NCM
H1.99	0-20	10yr 4/2	SiLo	NCM
111.77	20-30	10yr 4/2	SiLo	NCM
H1.100	0-22	10yr 4/3	SaCILo	NCM
111.100	22-32	10yr 5/4	SaCILo	NCM
H2.01	0-23	10yr 4/2	SiLo	NCM
112.01	23-34	10yr 6/8	SiCILo	NCM
H2.02	0-26	10yr 4/2	SiLo	NCM
112.02	26-36	10yr 6/8	SiCILo	NCM
H2.03	0-28	10yr 4/2	SiLo	NCM
	28-38	10yr 6/8	SiCILo	NCM
H2.04	0-26	10yr 4/2	SiLo	NCM
1.2.0	26-36	10yr 6/8	SiCILo	NCM
H2.05	0-20	10yr 4/2	SiLo	Rocks; NCM
H2.06	0-24	10yr 4/2	SiLo	Roots; NCM
H2.07	0-50	10yr 4/2	SiLo	NCM
H2.08	0-30	10yr 4/2	SiLo	NCM
	30-40	10yr 6/8	SiCILo	NCM
H2.09	0-40	10yr 4/2	SiLo	Roots; NCM
H2.10	0-26	10yr 4/3	SaCILo	NCM
	26-36	10yr 5/2	SaCILo	NCM
H2.11	0-27	10yr 4/3	SaCILo	NCM
	27-37	10yr 5/2	SaCILo	NCM
H2.12	0-22	10yr 4/3	SaCILo	NCM
	22-32	10yr 5/4	SaCILo	NCM
H2.13	0-19	10yr 4/3	SaCILo	NCM
	19-29	10yr 5/4	SaCILo	NCM
H2.14	0-18	10yr 4/3	SaCILo	NCM
	18-28	10yr 5/4	SaCILo	NCM
H2.15	0-17	10yr 4/3	SaCILo	NCM
	17-27	10yr 5/4	SaCILo	NCM
H2.16	0-18	10yr 4/3	SaCILo	NCM
	18-28	10yr 5/4	SaCILo	NCM
H2.17	0-33	10yr 4/4	SiLo	NCM

	100.10	1.0 = /0	laran	Tuo.
	33-43	10yr 5/2	SiCILo	NCM
H2.18	0-32	10yr 4/4	SiLo	NCM
	32-42	10yr 5/2	SiCILo	NCM
H2.19	0-32	10yr 4/4	SiLo	NCM
	32-42	10yr 5/2	SiCILo	NCM
H2.20	0-30	10yr 4/4	SiLo	NCM
	30-40	10yr 5/2	SiCILo	NCM
H2.21	0-35	10yr 4/4	SiLo	NCM
	35-45	10yr 5/2	SiCILo	NCM
H2.22	0-34	10yr 4/4	SiLo	NCM
	34-44	10yr 5/2	SiCILo	NCM
H2.23	0-34	10yr 4/4	SiLo	NCM
	34-44	10yr 5/2	SiCILo	NCM
H2.24	0-34	10yr 4/4	SiLo	NCM
	34-44	10yr 5/2	SiCILo	NCM
H2.25	0-15	10yr 4/4	SiLo	Rocks; NCM
H2.26	0-32	10yr 4/4	SiLo	NCM
-	32-42	10yr 5/2	SiCILo	NCM
H2.27	0-32	10yr 4/4	SiLo	NCM
	32-42	10yr 5/2	SiCILo	NCM
H2.28	0-32	10yr 4/4	SiLo	NCM
	32-42	10yr 5/2	SiCILo	NCM
H2.29	0-33	10yr 4/4	SiLo	NCM
112.27	33-43	10yr 5/2	SiCILo	NCM
H2.30	0-13	10yr 3/4	SiLo	Roots; NCM
H2.31	0-30	10yr 3/4	SiLo	NCM
112.01	30-40	10yr 5/3	SiCILo	NCM
H2.32	0-30	10yr 3/4	SiLo	NCM
112.02	30-40	10yr 5/3	SiLO	NCM
H2.33	0-15	10yr 3/4	SiLo	Roots; NCM
H2.34	0-19	10yr 4/2	SiLo	NCM
112.01	19-29	10yr 6/8	SiCILo	NCM
H2.35	0-22	10yr 4/2	SiLo	NCM
112.00	22-32	10yr 6/8	SiCILo	NCM
H2.36	0-20	10yr 4/2	SiLo	NCM
112.00	20-30	10yr 6/8	SiCILo	NCM
H2.37	0-25	10yr 4/2	SiLo	NCM
112.07	25-35	10yr 6/8	SiCILo	NCM
H2.38	0-34	10yr 4/2	SiLo	NCM
112.50	34-44	10yr 6/8	SiCILo	NCM
H2.39	0-30	10yr 4/2	SiLo	NCM
112.07	30-40	10yr 6/8	SiCILo	NCM
H2.40	0-25	10yr 4/2	SiLo	Roots; NCM
H2.41	0-30	10yr 4/2	SiLo	Roots; NCM
H2.42	0-30	10yr 4/2	SiLo	NCM
112.42	20-30	10yr 4/2	SiCILo	NCM
H2.43	0-15	10yr 4/2	SiLo	NCM
112.43	15-30	10yr 4/2	SiCILo	NCM
H2.44	0-19	10yr 4/3	SaCILo	NCM
112.44	19-29	10yr 5/4	SaCILo	NCM
H2.45	0-21	10yr 4/3	SaCILo	NCM
112.40	21-31	10yr 4/3	SaCILo	NCM
H2.46	0-26	10yr 3/4 10yr 4/3	SaCILo	NCM
112.40	26-36	10yr 4/3	SaCILo	NCM
H2.47	0-23		SaCILo	NCM
112.4/	23-33	10yr 4/3 10yr 5/4	SaCILo	NCM
L12 40				
H2.48	0-24	10yr 4/3	SaCILo	NCM NCM
<u></u>	24-34	10yr 5/4	SaCILo	NCM

H2.49	0-18	10yr 4/3	SaCILo	NCM
П2.49	18-28	10yr 5/4	SaCILO	NCM
H2.50	0-22	10yr 4/3	SaCILo	NCM
П2.30	22-32	10yr 5/4	SaCILO	NCM
H2.51	0-16		SaCILo	NCM
П2.31	16-26	10yr 4/3	SaCILO	NCM
110 50	0-18	10yr 5/4		
H2.52		10yr 4/3	SaCILo	NCM NCM
112.52	18-28	10yr 5/4	SaCILo	NCM NCM
H2.53	0-18	10yr 4/3	SaCILo	NCM NCM
110 54	18-28	10yr 5/4	SaCILo	NCM NCM
H2.54	0-30	10yr 4/4	SiLo	NCM
110 55	30-40	10yr 5/3	SiCILo	NCM
H2.55	0-30	10yr 4/4	SiLo	NCM
110.57	30-40	10yr 5/3	SiCILo	NCM
H2.56	0-30	10yr 4/4	SiLo	1 biface section
	30-40	10yr 5/3	SiCILo	NCM
H2.56+3S	0-33	10yr 4/4	SiLo	NCM
		TUYR 5/3		
		mottled		
	33-43	w/10YR 5/8	SiCILo	NCM
H2.56+1S	0-33	10Y 4/4	SiLo	NCM
		10YR 5/3		
		mottled		
	33-43	w/10YR 5/8	SiCILo	NCM
H2.56+3W	0-17	10yr 4/4	SiLo	NCM
		10ÝR 5/3		
		mottled		
	17-27	w/10YR 5/8	SiCILo	NCM
H2.56+1W	0-28	10yr 4/4	SiLo	NCM
		TUÝR 5/3		
		mottled		
	28-8	w/10YR 5/8	SiCILo	NCM
H2.56+3N	0-28	10YR 4/4	SiLo	
		TUYR 5/3		
		mottled		
	28-38	w/10YR 5/8	SiCILo	
H2.56+1N	0-38	10yr 4/4	SiLo	NCM
		TUÝR 5/3		
		mottled		
	38-48	w/10YR 5/8	SiCILo	NCM
H2.56+3E	0-35	10yr 4/4	SiLo	NCM
		TUYR 5/3		
		mottled		
	35-35	w/10YR 5/8	SiCILo	NCM
H2.56 +1E	0-30	10yr 4/4	SiLo	Roots; NCM
H2.57	0-10	10yr 4/4	SiLo	Roots; NCM
H2.58	0-32	10yr 4/4	SiLo	NCM
	32-42	10yr 5/3	SiCILo	NCM
H2.59	0-10	10yr 4/4	SiLo	Roots; NCM
H2.60	0-20	10yr 3/4	SiLo	Roots; NCM
H2.61	0-20	10yr 3/4	SiLo	NCM
112.01	20-30	10yr 6/4	SiCILo	NCM
H2.62	0-30	10yr 3/4	SiLo	NCM
114.04	30-40	10yr 6/4	SiCILO	NCM
H2.63	0-12	10yr 3/4	SiL0	NCM
114.03	12-22	10yr 5/4 10yr 6/4	SiCILO	NCM
H2.64	0-21	10yr 6/4 10yr 4/3	SaCILo	NCM
114.04	21-31	10yr 4/3	SaCILO	NCM
	Z 1-3 l	1091 3/4	Saullu	INOINI

H2.65	0-18	10yr 4/3	SaCILo	NCM
112.00	18-28	10yr 5/4	SaCILo	NCM
H2.66	0-15	10yr 4/3	SaCILo	NCM
1.2.00	15-25	10yr 5/4	SaCILo	NCM
H2.67	0-19	10yr 4/3	SaCILo	NCM
	19-29	10yr 5/4	SaCILo	NCM
H2.68	0-26	10yr 4/3	SaCILo	NCM
	26-36	10yr 5/4	SaCILo	NCM
H2.69	0-21	10yr 4/3	SaCILo	NCM
	21-31	10yr 5/4	SaCILo	NCM
H2.70	0-26	10yr 4/3	SaCILo	NCM
	26-36	10yr 5/4	SaCILo	NCM
H2.71	0-21	10yr 4/3	SaCILo	NCM
	21-31	10yr 5/4	SaCILo	NCM
H2.72	0-22	10yr 4/3	SaCILo	NCM
	22-32	10yr 5/4	SaCILo	NCM
H2.73	0-17	10yr 4/3	SaCILo	NCM
	17-27	10ýr 5/4	SaCILo	NCM
H2.74	0-25	10yr 4/2	SiLo	NCM
	25-35	10yr 6/8	SiCILo	NCM
H2.75	0-21	10yr 4/2	SiLo	Rocks; NCM
H2.76	0-20	10yr 4/2	SiLo	NCM
	20-30	10yr 6/8	SiCILo	NCM
H2.77	0-21	10yr 4/2	SiLo	NCM
	21-51	10yr 6/8	SiCILo	NCM
H2.78	0-20	10yr 4/2	SiLo	Roots; NCM
H2.79	0-25	10yr 4/2	SiLo	NCM
	25-35	10yr 6/8	SiCILo	NCM
H2.80	0-26	10yr 4/2	SiLo	NCM
	26-36	10yr 6/8	SiCILo	NCM
H2.81	0-20	10yr 4/2	SiLo	NCM
	20-30	10yr 6/8	SiCILo	NCM
H2.82	0-25	10yr 4/2	SiLo	NCM
	25-35	10yr 6/8	SiCILo	NCM
H2.83	0-20	10yr 4/2	SiLo	NCM
	20-30	10yr 6/8	SiCILo	NCM
H2.84	0-20	10yr 3/4	SiLo	NCM
	20-30	10yr 5/3	SiCILo	NCM
H2.85	0-10	10yr 3/4	SiLo	Roots; NCM
H2.86	0-25	10yr 3/4	SiLo	NCM
110.07	25-35	10yr 5/3	SiCILo	NCM
H2.87	0-27	10yr 3/4	SiLo	NCM
110.00	27-37	10yr 5/3	SiCILo	NCM
H2.88	0-19	10yr 4/2	SiLo	NCM
110.00	19-29	10yr 6/8	SiCILo	NCM
H2.89	0-19	10yr 4/3	SaCILo	NCM
110.00	19-29	10yr 5/4	SaCILo	NCM
H2.90	0-17	10yr 3/4	SiLo	NCM
112.01	17-27	10yr 5/2	SiCILo	NCM
H2.91	0-20	10yr 4/2	SiLo	NCM
112.02	20-30	10yr 6/8	SiCILo	NCM NCM
H2.92	0-20	10yr 4/2	SiLo	NCM NCM
ļ	20-30	10yr 6/8	SiCILo	NCM
1				Stopped by rock, yellow soil starting to appear at bottom 2 square
112.01	0.22	10\/D 2/2	Cillo	nails 1 modern nail, 6 brick, 3 glass, 1 coal, 1 plastic, 2 blue flow, 1
H3.01	0-32	10YR 3/3	SiLo	mortar, 1 teacup handle
H3.02	0-30	10YR 4/3	SiCl	Brick fragments (less than 5), glass fragment
	30-43	10YR 5/4	Clay	NCM

H3.03	0-22	10YR 4/3	SiCl	2 brick fragments, 1 window glass frag
	22-32	10YR 5/4	Clay	NCM
H3.04	0-30	10YR 4/3	SiCI	1 white earthenware, brick fragment, kaolin pipe stem
	30-41	10YR 5/4	Clay	NCM
H3.05	0-34	10YR 3/3	SiLo	2 microflakes and charcoal
		Mottled		
		orange/yellow		
	34-42	10YR 5/3	SiCI	NCM
H3.05R1	0-40	10YR 5/3	SiLo	3 microflakes
		10YR 5/3 Mott		
		w/ yellow and		
	40-47	orange	Clay	NCM
H3.05R2	0-18	10YR 4/3	SiCI	NCM
	18-32	10YR 5/4	Clay	NCM
H3.05R3	0-30	10YR 4/3	SiCI	NCM
	30-42	10YR 5/4	Clay	NCM
H3.05R4	0-28	10YR 4/3	SiCl	NCM
110.001(1	28-42	10YR 5/4	Clay	NCM
H3.05R5	0-16	10YR 4/3	SiCl	NCM
110.00110	16-37	10YR 5/4	SiCl	NCM
H3.05R6	0-23	10YR 4/3	SiCl	NCM
113.031(0	23-33	10YR 5/4	SiCl	NCM
H3.05R7	0-24	10YR 4/3	SiCl	NCM
113.031\7	24-36	10YR 5/4	SiCI	NCM
H3.05R8	0-20	10YR 3/3	SiLo	11 flakes, 4 debitage
H3.U3K0	0-20	10YR 5/3, Mott	SILU	11 llakes, 4 debitage
		w/ yellow and		
	20-34	orange	CILo	NCM
H3.05R9	0-30	10YR 3/3	SiLo	5 flakes, 1 debitage
113.00K9	0-30	10YR 5/3, Mott	SILU	5 llakes, i debitage
		w/ yellow and		
	30-38	orange	CILo	NCM
H3.05R10	0-23	10YR 3/3	SiLo	NCM
113.031(10	0-23	10YR 5/3, Mott	SILU	INCIVI
		w/ yellow and		
	23-34	orange	CILo	NCM
H3.05R11	0-15	10YR 4/3	SiCI	NCM
113.031(11	15-27	10YR 5/4	SiCl	NCM
H4.01	0-23	10yr 4/2	SiLo	NCM
114.01	23-33	10yr 6/8	SiLo	NCM
H4.02	0-22	10yr 4/2	SiLo	NCM
111.02	22-32	10yr 6/8	SiLo	NCM
H4.03	0-25	10yr 4/2	SiLo	NCM
111.00	25-35	10yr 6/8	SiLo	NCM
H4.04	0-24	10yr 4/2	SiLo	NCM
	24-34	10yr 6/8	SiLo	NCM
H4.05	0-29	10yr 4/2	SiLo	NCM
	29-39	10yr 6/8	SiLo	NCM
H4.06	0-25	10yr 4/2	SiLo	NCM
	25-35	10yr 6/8	SiLo	NCM
H4.07	0-20	10yr 4/2	SiLo	NCM
	20-30	10yr 6/8	SiLo	NCM
H4.08	0-24	10yr 4/2	SiLo	NCM
	24-34	10yr 6/8	SiLo	NCM
H4.09	0-20	10yr 4/2	SiLo	NCM
H4.09	0-20 20-30	10yr 4/2 10yr 6/8	SiLo SiLo SiLo	NCM NCM

	21 21	10vr 410	Cillo	NOM
11/11	21-31	10yr 6/8	SiLo	NCM NCM
H4.11	0-25	10yr 4/2	SiLo	
114.10	25-35	10yr 6/8	SiLo	NCM NCM
H4.12	0-25	10yr 4/2	SiLo	NCM NCM
114.10	25-36	10yr 6/8	SiLo	NCM NCM
H4.13	0-22	10yr 4/2	SiLo	NCM
114.4.4	22-32	10yr 6/8	SiLo	NCM
H4.14	0-21	10yr 4/2	SiLo	NCM
114.45	21-31	10yr 6/8	SiLo	NCM
H4.15	0-22	10yr 4/2	SiLo	NCM
	22-32	10yr 6/8	SiLo	NCM
H4.16	0-20	10yr 4/2	SiLo	NCM
	20-30	10yr 6/8	SiLo	NCM
H4.17	0-18	10yr 4/2	SiLo	NCM
	18-28	10yr 6/8	SiLo	NCM
H4.18	0-21	10yr 4/2	SiLo	NCM
	21-31	10yr 6/8	SiLo	NCM
H4.19	0-19	10yr 4/2	SiLo	NCM
	19-29	10yr 6/8	SiLo	NCM
H4.20	0-16	10yr 4/2	SiLo	NCM
	16-26	10yr 6/8	SiLo	NCM
H4.21	0-20	10ýr 4/2	SiLo	NCM
	20-30	10yr 6/8	SiLo	NCM
H4.22	0-17	10ýr 4/2	SiLo	NCM
	17-27	10ýr 6/8	SiLo	NCM
H4.23	0-12	10ýr 4/2	SiLo	NCM
	12-22	10ýr 6/8	SiLo	NCM
H4.24	0-22	10yr 4/2	SiLo	NCM
	22-32	10yr 6/8	SiLo	NCM
H4.25	0-22	10yr 4/2	SiLo	NCM
	22-32	10yr 6/8	SiLo	NCM
H4.26	0-26	10yr 4/2	SiLo	NCM
	26-36	10ýr 6/8	SiLo	NCM
H4.27	0-22	10ýr 4/2	SiLo	NCM
	22-32	10yr 6/8	SiLo	NCM
H4.28	0-20	10yr 4/2	SiLo	NCM
	20-30	10yr 6/8	SiLo	NCM
H4.29	0-23	10yr 4/2	SiLo	NCM
7	23-33	10yr 6/8	SiLo	NCM
H4.30	0-30	10yr 4/2	SiLo	NCM
111.00	30-40	10yr 6/8	SiLo	NCM
H4.31	0-28	10yr 4/4	SiLo	NCM
111.01	28-38	10yr 6/4	SiCILo	NCM
H4.32	0-30	10yr 4/4	SiLo	NCM
111.02	30-40	10yr 6/4	SiCILo	NCM
H4.33	0-26	10yr 4/4	SiLo	NCM
117.00	26-36	10yr 4/4	SiCILo	NCM
H4.34	0-28	10yr 4/4	SiLo	NCM
114.54	28-38	10yr 4/4	SiCILo	NCM
H4.35	0-25	10yr 4/4	SiL0	NCM
114.55	25-35	10yr 4/4 10yr 6/4	SiCILo	NCM
H4.36	0-28	10yr 6/4 10yr 4/4	SiL0	NCM
114.30				
LIA 27	28-38	10yr 6/4	SiCILO	NCM NCM
H4.37	0-30	10yr 4/4	SiLo	NCM
114.20	30-40	10yr 7/3	SiCILo	NCM NCM
H4.38	0-30	10yr 4/4	SiLo	NCM NCM
114.20	30-40	10yr 7/3	SiCILo	NCM NCM
H4.39	0-29	10yr 4/4	SiLo	NCM

	29-39	10yr 7/3	SiCILo	NCM
H4.40	0-30	10yr 4/4	SiLo	NCM
114.40	30-40	10yr 7/3	SiCILo	NCM
H4.41	0-27	10yr 7/3	SiLo	NCM
114.41	27-37	10yr 7/3	SiCILo	NCM
H4.42	0-29	10yr 4/4	SiLo	NCM
114.42	29-39	10yr 7/3	SiCILo	NCM
H4.43	0-29	10yr 4/4	SiLo	NCM
114.43	29-39	10yr 7/3	SiCILo	NCM
H4.44	0-32	10yr 4/4	SiLo	NCM
114.44	32-42	10yr 7/3	SiCILo	NCM
H4.45	0-30	10yr 7/3	SiLo	NCM
П4.43	30-40	10yr 7/3	SiCILo	NCM
H4.46	0-27	10yr 4/4	SiLo	NCM
П4.40	27-37	10yr 4/4 10yr 7/3	SiCILo	NCM
H4.47	0-27	10yr 7/3	SiLo	NCM
П4.47	27-37	10yr 7/3	SiCILo	NCM
H4.48	0-29	10yr 7/3	SiLo	NCM
114.40	29-39	10yr 4/4	SiCILo	NCM
H4.49			SiLo	Rocks; NCM
H4.50	0-20 0-27	10yr 4/4 10yr 4/4	SiLo	NCM
П4.30	27-37	10yr 4/4 10yr 6/4	SiCILo	NCM
IIA E 1	0-27	10yr 4/4	SiLo	NCM
H4.51	27-37	10yr 4/4 10yr 6/4	SiCILo	NCM
H4.52	0-29	10yr 4/4	SiLo	NCM
H4.5Z	29-39		SiCILo	NCM
114 52	0-27	10yr 6/4	SiLo	NCM
H4.53	27-37	10yr 4/4	SiCILo	NCM
		10yr 6/4	SiLo	NCM
H4.54	0-29 29-39	10yr 4/4	SiCILo	NCM
H4.55	0-30	10yr 6/4 10yr 4/4	SiLo	NCM
П4.00	30-40		SiCILo	NCM
H4.56	0-29	10yr 6/4 10yr 4/4	SiLo	NCM
H4.30	29-39	10yr 4/4 10yr 6/4	SiCILo	NCM
H4.57	0-27	10yr 4/4	SiLo	NCM
П4.37	27-37	10yr 4/4 10yr 6/4	SiCILo	NCM
H4.58	0-20	10yr 4/4	SiLo	Rocks; NCM
H4.59	0-20	10yr 4/4	SiLo	NCM
114.09	29-39	10yr 4/4 10yr 6/4	SiCILo	NCM
H4.60	0-29	10yr 4/4	SiLo	NCM
П4.00	29-39	10yr 4/4 10yr 6/4	SiCILo	NCM
H5.01	0-10	10yr 4/2	SiLo	Water; NCM
H5.02	0-10	10yr 4/2	SiLo	NCM
110.02	15-25	10yr 4/2 10yr 6/8	SiCILo	NCM
H5.03	0-23	10yr 6/6	SiLo	NCM
110.00	23-33	10yr 4/2 10yr 6/8	SiCILo	NCM
H5.04	0-21	10yr 6/8	SiLo	Water; NCM
H5.05	0-21	10yr 4/2	SiLo	NCM
110.00	16-26	10yr 4/2 10yr 6/8	SiCILo	NCM
H5.06	0-10	10yr 6/8	SiLo	Water; NCM
H5.07	0-10	10yr 4/2	SiLo	Water; NCM
H5.08	0-10	10yr 4/2	SiLo	Water, NCM
H5.08	0-10	10yr 4/2	SiLo	NCM
110.07	20-30	10yr 4/2 10yr 6/8	SiLo	NCM
H5.10	0-20		SiLo	Water; NCM
	0-20	10yr 4/2		
H5.11	0-5 0-7	10yr 5/3	SiLo	Water; NCM
H5.12		10yr 4/4	SiLo	NCM NCM
	7-17	10yr 5/3	SiCILo	NCM

H5.13	0-10	10yr 4/4	SiLo	NCM
110.10	10-20	10yr 5/3	SiCILo	NCM
H5.14	0-12	10yr 4/4	SiLo	NCM
110.11	12-22	10yr 5/3	SiCILo	NCM
H5.15	0-5	10yr 4/4	SiLo	Roots; NCM
H5.16	0-10	10yr 5/2	SiLo	Water; NCM
H5.17	0-10	10yr 4/4	SiLo	NCM
113.17	10-20	10yr 5/3	SiCILo	NCM
H5.18	0-10	10yr 4/4	SiLo	NCM
113.10	10-20	10yr 5/3	SiCILo	NCM
H5.19	0-27	10yr 5/3	SiLo	NCM
113.17	27-37	10yr 7/2	SiCILo	NCM
H5.20	0-10	10yr 7/2	SiLo	Water; NCM
H5.21	0-20	10yr 4/2	SiLo	NCM
113.21	20-25	10yr 7/2	SiCILo	Water; NCM
H5.22	0-21	10yr 7/2	SiLo	NCM
113.22	21-31	10yr 7/2	SiCILo	NCM
H5.23	0-20	10yr 7/2	SiLo	NCM
110.20	20-31	10yr 7/2	SiCILo	NCM
H5.24	0-20	10yr 4/2	SiLo	NCM
113.24	20-30	10yr 7/2	SiCILo	NCM
H5.25	0-10	10yr 7/2	SiLo	Water; NCM
H5.26	0-10	10yr 4/2	SiLo	NCM
113.20	27-37	10yr 4/2	SiCILo	NCM
H5.27	0-18	10yr 7/2	SiLo	NCM
ПЭ.27	18-28	10yr 4/2 10yr 7/2	SiCILo	NCM
H5.28	0-17	10yr 7/2 10yr 4/2	SiLo	NCM
ПЭ.20	17-27	10yr 4/2 10yr 7/2	SiCILo	NCM
H5.29	0-20	10yr 7/2 10yr 4/2	SiLo	NCM
ПЭ.29	20-30	10yr 4/2 10yr 7/2	SiCILo	NCM
LIE 20			SiLo	NCM
H5.30	0-21	10yr 4/2	SiCILo	NCM
LIE 21	21-32	10yr 7/2		
H5.31	0-28	10yr 5/3	SiLo SiCILo	NCM NCM
LIE 22	28-38	10yr 7/2		NCM Decta NCM
H5.32	0-6	10yr 4/4	SiLo	Roots; NCM
H5.33	0-20	10yr 4/4	SiLo	NCM
LIE 24	20-30	10yr 5/3	SiCILo	NCM
H5.34	0-25	10yr 5/3	SiLo	NCM
LIE OF	25-35	10yr 7/2	SiCILo	NCM
H5.35	0-25	10yr 5/3	SiLo	NCM
LIE O.	25-35	10yr 7/2	SiCILo	NCM
H5.36	0-27	10yr 5/3	SiLo	NCM
115.07	27-37	10yr 7/2	SiCILo	NCM
H5.37	0-27	10yr 5/3	SiLo	NCM
115.00	27-37	10yr 7/2	SiCILo	NCM
H5.38	0-26	10yr 5/3	SiLo	NCM
	26-36	10yr 7/2	SiCILo	NCM
H5.39	0-28	10yr 5/3	SiLo	NCM
	28-38	10yr 7/2	SiCILo	NCM
H5.40	0-27	10yr 5/3	SiLo	NCM
	27-37	10yr 7/2	SiCILo	NCM
H5.41	0-28	10yr 4/2	SiLo	NCM
	28-38	10yr 7/2	SiCILo	NCM
H5.42	0-24	10yr 4/2	SiLo	NCM
2	24-34	10yr 7/2	SiCILo	NCM
H5.43	0-28	10yr 4/2	SiLo	NCM
110.10	28-38	10yr 7/2	SiCILo	NCM
H5.44	0-22	10yr 7/2	SiLo	Roots; NCM
110.44	U-ZZ	1091 41Z	JILU	INDUIS, INDIVI

H5.45	0-20	10yr 4/2	SiLo	NCM
110.10	20-31	10yr 6/8	SiCILo	NCM
H5.46	0-20	10yr 4/2	SiLo	NCM
110.10	20-31	10yr 6/8	SiCILo	NCM
H5.47	0-15	10yr 4/2	SiLo	NCM
110.17	15-25	10yr 6/8	SiCILo	NCM
H5.48	0-22	10yr 4/2	SiLo	NCM
110.10	22-32	10yr 6/8	SiCILo	NCM
H5.49	0-20	10yr 4/2	SiLo	NCM
110.17	20-30	10yr 6/8	SiCILo	NCM
H5.50	0-22	10yr 4/2	SiLo	NCM
110.00	22-32	10yr 6/8	SiCILo	NCM
H5.51	0-26	10yr 5/3	SiLo	NCM
110.01	26-36	10yr 7/2	SiCILo	NCM
H5.52	0-5	10yr 5/3	SiLo	Roots; NCM
H5.53	0-26	10yr 5/3	SiLo	NCM
110.00	26-36	10yr 7/2	SiCILo	NCM
H5.54	0-24	10yr 5/3	SiLo	NCM
110.01	24-34	10yr 7/2	SiCILo	NCM
H5.55	0-27	10yr 5/3	SiLo	NCM
110.00	27-37	10yr 7/2	SiCILo	NCM
H5.56	0-25	10yr 5/3	SiLo	NCM
110.00	25-35	10yr 7/2	SiCILo	NCM
H5.57	0-27	10yr 5/3	SiLo	NCM
110.07	27-37	10yr 7/2	SiCILo	NCM
H5.58	0-27	10yr 5/3	SiLo	NCM
110.00	27-37	10yr 7/2	SiCILo	NCM
H5.59	0-30	10yr 5/3	SiLo	NCM
110.07	30-40	10yr 7/2	SiCILo	NCM
H5.60	0-28	10yr 5/3	SiLo	NCM
110.00	28-38	10yr 7/2	SiCILo	NCM
H6.01	0-18	10YR 2/1	SiLo	NCM (No Cultural Material)
	18-34	10YR 5/2	SiCl	NCM
H6.02	0-20	10YR 3/2	SiLo	NCM
	20-30	10YR 5/2	Clay	NCM, filled with water @ 30 cmbs
H6.03	0-25	10YR 3/2	SiLo	NCM, filled with water, stopped by rock
H7.01	0-15	10YR 3/2	SiLo	NCM
	15-23	10YR 5/2	SiLo	NCM, stopped by rock
11.01	0-15	10yr 4/2	SiLo	Rocks; NCM
11.02	0-20	10yr 4/2	SiLo	NCM
	20-30	2.5y 5/4	SiCILo	NCM
11.03	0-23	10yr 4/2	SiLo	Rocks; NCM
11.04	0-28	10yr 4/2	SiLo	NCM
	28-38	2.5y 5/4	SiCILo	NCM
11.05	0-23	10yr 4/2	SiLo	NCM
	23-33	2.5y 5/4	SiCILo	NCM
11.06	0-19	10yr 4/2	SiLo	NCM
	19-29	2.5y 5/4	SiCILo	NCM
11.07	0-20	10yr 4/2	SiLo	NCM
	20-31	2.5y 5/4	SiCILo	NCM
11.08	0-20	10yr 4/2	SiLo	NCM
	20-30	2.5y 5/4	SiCILo	NCM
11.09	0-18	10yr 4/2	SiLo	Rocks; NCM
I1.10	0-20	10yr 4/2	SiLo	NCM
	20-30	2.5y 5/4	SiCILo	NCM
11.11	0-27	10yr 4/4	SiLo	NCM
I		<i>J</i>		•

	27-37	10yr 6/4	SiCILo	NCM
l1.12	0-29	10yr 4/4	SiLo	NCM
11.12	29-39	10yr 4/4	SiCILo	NCM
I1.13	0-5	10yr 3/2	SiLo	Rocks; NCM
11.14	0-3		SiLo	Rocks; NCM
		10yr 4/4		
l1.15	0-27	10yr 4/4	SiLo	NCM NCM
11 17	27-37	10yr 5/2	SiCILo	NCM NOM
l1.16	0-28	10yr 4/4	SiLo	NCM NGM
11 17	28-38	10yr 5/2	SiCILo	NCM
11.17	0-27	10yr 4/4	SiLo	NCM
	27-37	10yr 5/2	SiCILo	NCM
11.18	0-15	10yr 4/4	SiLo	Rocks; NCM
11.19	0-28	10yr 4/4	SiLo	NCM
	28-38	10yr 5/2	SiCILo	NCM
11.20	0-28	10yr 4/4	SiLo	NCM
	28-38	10yr 5/2	SiCILo	NCM
11.21	0-20	10yr 4/3	SaCILo	NCM
	20-30	10yr 5/4	SaCILo	NCM
11.22	0-14	10yr 4/3	SaCILo	Rocks; NCM
11.23	0-16	10yr 4/3	SaCILo	NCM
	16-26	10yr 5/2	SaCILo	NCM
11.24	0-13	10yr 4/3	SaCILo	NCM
	13-23	10yr 5/2	SaCILo	NCM
l1.25	0-12	10yr 4/3	SaCILo	NCM
	12-22	10yr 5/2	SaCILo	NCM
l1.26	0-16	10yr 4/3	SaCILo	NCM
	16-26	10yr 5/2	SaCILo	NCM
11.27	0-22	10yr 4/3	SaCILo	NCM
	22-32	10yr 5/4	SaCILo	NCM
I1.28	0-21	10yr 4/3	SaCILo	NCM
	21-31	10yr 5/4	SaCILo	NCM
11.29	0-18	10yr 4/3	SaCILo	NCM
	18-28	10yr 5/4	SaCILo	NCM
11.30	0-16	10yr 4/3	SaCILo	NCM
	16-26	10yr 5/3	SaCILo	NCM
11.31	0-30	10yr 4/4	SiLo	NCM
11.01	30-40	10yr 6/4	SiCILo	NCM
11.32	0-29	10yr 4/4	SiLo	NCM
11.02	29-39	10yr 6/4	SiCILo	NCM
11.33	0-27	10yr 4/4	SiLo	NCM
11.55	27-37	10yr 6/4	SiCILo	NCM
11.34	0-25	10yr 4/4	SiLo	NCM
11.57	25-35	10yr 4/4	SiCILo	NCM
I1.35	0-27	10yr 4/4	SiLo	NCM
11.00	27-37	10yr 4/4	SiCILo	NCM
l1.36	0-28	10yr 4/4	SiLo	NCM
11.30	28-38		SiCILo	NCM
11.37		10yr 6/4	SiLo	NCM
11.37	0-28	10yr 4/4 10yr 5/2	SiCILo	NCM
11 20	28-38	,		
11.38	0-30	10yr 4/4	SiLo	NCM NCM
11 20	30-40	10yr 6/4	SiCILo	NCM NOM
11.39	0-29	10yr 4/4	SiLo	NCM
11.40	29-39	10yr 6/4	SiCILo	NCM
11.40	0-22	10yr 4/4	SiLo	Rocks; NCM
11.41	0-23	10yr 4/2	SiLo	NCM
	23-33	10yr 6/8	SiCILo	NCM

11.42	0-17	10yr 4/2	SiLo	NCM
	17-27	10ur 6/8	SiCILo	NCM
11.43	0-16	10yr 4/2	SiLo	NCM
	16-26	10yr 6/8	SiCILo	NCM
11.44	0-15	10yr 4/2	SiLo	NCM
	15-25	10yr 6/8	SiCILo	NCM
11.45	0-20	10yr 4/2	SiLo	NCM
	20-30	10yr 6/8	SiCILo	NCM
11.46	0-21	10yr 4/2	SiLo	NCM
	21-31	10yr 6/8	SiCILo	NCM
11.47	0-23	10yr 4/2	SiLo	NCM
	23-33	10yr 6/8	SiCILo	NCM
11.48	0-21	10yr 4/2	SiLo	NCM
	21-31	10yr 6/8	SiCILo	NCM
11.49	0-22	10yr 4/2	SiLo	NCM
,	22-32	10yr 6/8	SiCILo	NCM
11.50	0-20	10yr 4/2	SiLo	NCM
11.00	20-30	10yr 6/8	SiCILo	NCM
11.51	0-19	10yr 4/3	SaCILo	NCM
11.51	19-29	10yr 5/3	SaCILo	NCM
11.52	0-21	10yr 4/3	SaCILo	NCM
11.52	12-22	10yr 5/3	SaCILo	NCM
11.53	0-14	10yr 4/3	SaCILo	NCM
11.00	14-24	10yr 4/3	SaCILO	NCM
11 Г /				
11.54	0-18	10yr 4/3	SaCILo	NCM
11 ГГ	18-28	10yr 5/3	SaCILo	NCM
l1.55	0-21	10yr 4/3	SaCILo	NCM
14.57	21-31	10yr 5/3	SaCILo	NCM
11.56	0-22	10yr 4/3	SaCILo	NCM
	22-32	10yr 5/3	SaCILo	NCM
11.57	0-21	10yr 4/3	SaCILo	NCM
	21-31	10yr 5/3	SaCILo	NCM
11.58	0-23	10yr 4/3	SaCILo	NCM
	23-33	10yr 5/2	SaCILo	NCM
11.59	0-18	10yr 4/3	SaCILo	NCM
	18-28	10yr 5/4	SaCILo	NCM
11.60	0-22	10yr 4/3	SaCILo	NCM
	22-32	10yr 5/4	SaCILo	NCM
11.61	0-23	10yr 4/4	SiLo	NCM
	23-33	10yr 5/3	SiCILo	NCM
11.62	0-27	10yr 4/4	SiLo	NCM
	27-37	10yr 5/3	SiCILo	NCM
11.63	0-28	10yr 4/4	SiLo	NCM
	28-38	10yr 5/3	SiCILo	NCM
11.64	0-29	10yr 4/4	SiLo	NCM
	29-39	10yr 5/3	SiCILo	NCM
11.65	0-27	10yr 4/4	SiLo	NCM
	27-37	10yr 5/3	SiCILo	NCM
11.66	0-10	10yr 4/4	SiLo	Rocks; NCM
11.67	0-5	10yr 4/4	SiLo	Rocks; NCM
11.68	0-30	10yr 4/4	SiLo	NCM
11.00	30-40	10yr 5/2	SiCILo	NCM
11.69	0-29	10yr 4/4	SiLo	NCM
11.07	29-39	10yr 4/4	SiCIL0	NCM
11.70	0-30	10yr 4/4	SiLo	NCM
11.70	30-40	10yr 4/4	SiCIL0	NCM
	JU-4U	1091 31Z	SICILU	INOINI

l1.71	0-11	10yr 4/3	SaCILo	NCM
11./1	11-21	10yr 5/3	SaCILO	NCM
11.70				
11.72	0-19	10yr 4/3	SaCILo	NCM
14.70	19-29	10yr 5/4	SaCILo	NCM
11.73	0-18	10yr 4/3	SaCILo	NCM
	18-28	10yr 5/2	SaCILo	NCM
11.74	0-14	10yr 4/3	SaCILo	NCM
	14-24	10yr 5/2	SaCILo	NCM
11.75	0-16	10yr 4/3	SaCILo	NCM
	16-26	10yr 5/2	SaCILo	NCM
11.76	0-19	10yr 4/3	SaCILo	NCM
	19-29	10yr 5/2	SaCILo	NCM
11.77	0-17	10yr 4/3	SaCILo	NCM
	17-27	10yr 5/2	SaCILo	NCM
11.78	0-16	10yr 4/3	SaCILo	NCM
	16-26	10yr 5/4	SaCILo	NCM
11.79	0-17	10yr 4/3	SaCILo	NCM
11.00	17-27	10yr 5/6	SaCILo	NCM
11.80	0-19	10yr 4/3	SaCILo	NCM
14.04	19-29	10yr 5/4	SaCILo	NCM
l1.81	0-27	10yr 4/2	SiLo	NCM
	27-37	10yr 6/8	SiCILo	NCM
11.82	0-23	10yr 4/2	SiLo	NCM
	23-33	10yr 6/8	SiCILo	NCM
11.83	0-26	10yr 4/2	SiLo	NCM
	26-36	10yr 6/8	SiCILo	NCM
11.84	0-23	10yr 4/2	SiLo	NCM
	23-33	10yr 6/8	SiCILo	NCM
11.85	0-20	10yr 4/2	SiLo	NCM
	20-30	10yr 6/8	SiCILo	NCM
11.86	0-21	10yr 4/2	SiLo	NCM
	21-31	10yr 6/8	SiCILo	NCM
11.87	0-22	10yr 4/2	SiLo	NCM
	22-32	10yr 6/8	SiCILo	NCM
11.88	0-18	10yr 4/2	SiLo	NCM
	18-28	10yr 6/8	SiCILo	NCM
11.89	0-20	10yr 4/2	SiLo	NCM
	20-30	10yr 6/8	SiCILo	NCM
11.90	0-16	10yr 4/2	SiLo	NCM
	16-26	10yr 6/8	SiCILo	NCM
l1.91	0-23	10yr 4/2	SiLo	NCM
14.00	23-36	10yr 5/4	SiCILo	NCM
11.92	0-20	10yr 4/2	SiLo	NCM
11.00	20-33	10yr 5/4	SiCILo	NCM
11.93	0-11	10yr 4/2	SiLo	NCM
14.04	11-21	10yr 5/4	SiCILo	NCM
11.94	0-24	10yr 4/2	SiLo	NCM
14.05	24-34	10yr 5/4	SiCILo	NCM
l1.95	0-19	10yr 4/2	SiLo	NCM
11.07	19-33	10yr 5/4	SiCILo	NCM
11.96	0-23	10yr 4/2	SiLo	NCM
11.07	23-33	10yr 5/4	SiCILo	NCM
l1.97	0-19	10yr 4/2	SiLo	NCM
11.00	19-32	10yr 5/4	SiCILo	NCM
11.98	0-22	10yr 4/2	SiLo	NCM
	22-32	10yr 5/4	SiCILo	NCM
11.99	0-22	10yr 4/2	SiLo	NCM
	22-32	10yr 5/4	SiCILo	NCM

I1.100	0-28	10ur 1/2	SiLo	Docks: NCM
12.01	0-28	10yr 4/2 10yr 4/2	SiLo	Rocks; NCM NCM
12.01	22-32		SiLo	NCM
12.02		10yr 6/8	SiLo	
12.02 12.03	0-23 0-28	10yr 4/2 10yr 4/2	SaCILo	Roots; NCM NCM
12.03				NCM
12.04	28-38	10yr 5/3	SaCILo	
12.04	0.20	10. 15 1/0	CIL	Garbage pile; NCM
12.05	0-20	10yr 4/2	SiLo	NCM
10.07	20-30	10yr 6/8	SiLo	NCM
12.06	0-15	10yr 4/2	SaCILo	NCM
10.07	15-25	10yr 5/3	SaCILo	NCM
12.07	0-21	10yr 4/2	SiLo	NCM
10.00	21-31	10yr 6/8	SiLo	NCM
12.08	0-24	10yr 4/3	SaCILo	NCM
10.00	24-34	10yr 5/3	SaCILo	NCM
12.09	0-15	10yr 4/2	SiLo	Water; NCM
12.10	0-11	10yr 4/2	SaCILo	NCM
	11-21	10yr 5/3	SaCILo	NCM
12.11	0-17	10yr 4/3	SaCILo	NCM
	17-27	10yr 5/3	SaCILo	NCM
12.12	0-25	10yr 4/3	SiLo	NCM
	25-35	10yr 5/3	SiCILo	NCM
12.13	0-18	10yr 4/3	SaCILo	NCM
	18-28	10yr 6/3	SaCILo	NCM
12.14	0-24	10yr 4/3	SiLo	NCM
	24-34	10yr 5/3	SiCILo	NCM
12.15	0-27	10yr 4/3	SiLo	NCM
	27-37	10yr 5/3	SiCILo	NCM
12.16	0-20	10yr 4/3	SiLo	Roots; NCM
12.17	0-28	10yr 4/3	SiLo	NCM
	28-38	10yr 5/3	SiCILo	NCM
12.18	0-11	10yr 4/2	SaCILo	NCM
	11-21	10yr 5/3	SaCILo	NCM
12.19	0-28	10yr 4/3	SiLo	NCM
	28-38	10yr 5/3	SiCILo	NCM
12.20	0-10	10yr 4/3	SiLo	Water; NCM
12.21	0-26	10yr 4/3	SiLo	NCM
	26-36	10yr 5/3	SiCILo	NCM
12.22	0-31	10yr 4/3	SaCILo	NCM
	31-41	10yr 5/3	SaCILo	NCM
12.23	0-28	10yr 4/3	SiLo	NCM
	28-38	10yr 5/3	SiCILo	NCM
12.24	0-28	10yr 4/3	SiLo	NCM
	28-38	10yr 5/3	SiCILo	NCM
12.25	0-26	10yr 4/3	SaCILo	NCM
	26-36	10yr 5/2	SaCILo	NCM
12.26	0-27	10yr 4/3	SiLo	NCM
	27-37	10yr 5/3	SiCILo	NCM
12.27	0-26	10yr 4/3	SiLo	NCM
	26-36	10yr 5/3	SiCILo	NCM
12.28	0-27	10yr 4/3	SaCILo	NCM
	27-37	10yr 5/2	SaCILo	NCM
12.29	0-10	10yr 3/2	SiLo	Roots; NCM
12.30	0-10	10yr 4/3	SiLo	Roots; NCM
12.31	0-10	10yr 4/3	SiLo	NCM
14.01	29-39	10yr 4/3	SiCILo	NCM
12.32	0-20	10yr 3/3	SiLo	NCM
14,74	20-30	10yr 4/3	SiCILo	NCM
L	ZU-3U	10y1 3/3	SICILU	IVOIVI

12.33	0-30	10yr 4/3	SiLo	NCM
12.33	30-40	10yr 5/3	SiCILo	NCM
12.34	0-20	10yr 4/3	SiLo	Roots; NCM
12.35	0-20	10yr 4/3	SiLo	NCM
12.30	27-37	10yr 5/3	SiCILo	NCM
12.36	0-29	10yr 4/3	SiLo	NCM
12.30	29-39	10yr 5/3	SiCILo	NCM
12.37	0-27	10yr 4/3	SiLo	NCM
12.37	27-37	10yr 5/3	SiCILo	NCM
12.38	0-27	10yr 4/3	SiLo	NCM
12.30	27-37	10yr 5/3	SiCILo	NCM
12.39	0-28	10yr 3/3	SiLo	NCM
12.39	28-38	10yr 4/3	SiCILo	NCM
12.40		10yr 3/3	SaCILo	NCM
12.40	0-16 16-26	10yr 4/4 10yr 5/6	SaCILo	NCM
10 /1	0-27	10yr 3/6	SiLo	NCM
12.41	27-37	10yr 4/3	SiCILo	NCM
10.40				
12.42	0-18	10yr 4/4	SaCILo	NCM NCM
12.42	18-28	10yr 5/6	SaCILo	
12.43	0.20	10vm 4/2	Cil o	Deadfall; NCM
12.44	0-28 28-38	10yr 4/3	SiLo SiCILo	NCM NCM
10.45		10yr 5/3		
12.45	0-29	10yr 4/3	SiLo	NCM NGM
10.47	29-39	10yr 5/3	SiCILo	NCM NCM
12.46	0-30	10yr 4/3	SiLo	NCM None
10.47	30-40	10yr 5/3	SiCILo	NCM No.
12.47	0-24	10yr 4/3	SaCILo	NCM
10.40	24-34	10yr 6/3	SaCILo	NCM
12.48	0-30	10yr 4/3	SiLo	NCM
10.40	30-40	10yr 5/3	SiCILo	NCM
12.49	0-28	10yr 4/3	SiLo	NCM
10.50	28-38	10yr 5/3	SiCILo	NCM
12.50	0-27	10yr 4/3	SiLo	NCM
10.54	27-37	10yr 5/3	SiCILo	NCM
12.51	0-25	10yr 4/2	SiLo	NCM
10.50	25-35	10yr 6/8	SiLo	NCM
12.52	0-25	10yr 4/2	SiLo	NCM
10.50	25-35	10yr 6/8	SiLo	NCM
12.53	0-26	10yr 4/2	SiLo	NCM
10.54	26-36	10yr 6/8	SiLo	NCM
12.54	0-23	10yr 4/2	SiLo	NCM
10.55	23-33	10yr 6/8	SiLo	NCM
12.55	0-22	10yr 4/2	SiLo	NCM
10.57	22-32	10yr 6/8	SiLo	NCM
12.56	0-25	10yr 4/2	SiLo	NCM
10.57	25-35	10yr 6/8	SiLo	NCM
12.57	0-22	10yr 4/2	SiLo	NCM
10.50	22-33	10yr 6/8	SiCILo	NCM
12.58	0-24	10yr 4/2	SiLo	NCM
10.50	24-34	10yr 6/8	SiCILo	NCM
12.59	0-20	10yr 4/2	SiLo	NCM
	20-30	10yr 6/8	SiCILo	NCM
12.60	0-28	10yr 4/2	SiLo	NCM
	28-38	10yr 6/8	SiCILo	NCM
12.61	0-26	10yr 4/2	SiLo	NCM
	26-36	10yr 6/8	SiCILo	NCM
12.62	0-20	10yr 4/2	SiLo	NCM
	20-30	10yr 6/8	SiCILo	NCM
		· · · · · · · · · · · · · · · · · · ·		

12.03	12.63	0-24	10yr 4/3	SaCILo	NCM
12-64	12.03				
23.33 10yr 68 SiCILO NCM	12.64				
12.65	12.04				
20-30	10.45				
12-66	12.00				
22-32	10.44				
12.67	12.00				
12.68	10 / 7				
12.68	12.07				
20-30 10yr 6/8 SiCiL	10.70			SICILO	
12.69	12.08			SILU Cicil a	
20-30	10.70				
12,70	12.09			SILU	
22-32 10yr 6/8 SICILO NCM	10.70				
12.71	12.70	0-22	10yl 4/2		
23.33 10yr 6/8 SiCILO NCM	10.71		10yr 6/8		
12.72	12.71	0-23			
24-34	10.70				
10,73	12.72				
21-31 10yr 6/3 SaCiLo NCM 12.74 0-25 10yr 6/8 SiCiLo NCM 25-35 10yr 6/8 SiCiLo NCM 12.75 0-23 10yr 4/2 SiLo NCM 12.76 0-21 10yr 4/2 SiLo NCM 12.76 0-21 10yr 4/2 SiLo NCM 12.77 0-26 10yr 4/3 SaCiLo NCM 12.77 0-26 10yr 4/3 SaCiLo NCM 12.78 0-22 10yr 4/2 SiLo NCM 12.78 0-22 10yr 4/2 SiLo NCM 12.79 0-10 10yr 4/3 SiLo NCM 12.80 0-28 10yr 6/8 SiCiLo NCM 12.81 0-18 10yr 6/8 SiCiLo NCM 12.82 0-20 10yr 4/3 SiLo NCM 12.83 0-25 10yr 4/3 SiLo NCM 12.84 0-18 10yr 6/8 SiCiLo NCM 12.85 10yr 6/8 SiCiLo NCM 12.86 0-15 10yr 4/3 SiLo NCM 12.87 0-20 10yr 4/3 SiLo NCM 12.88 10yr 6/8 SiCiLo NCM 12.89 0-18 10yr 6/8 SiCiLo NCM 12.80 0-20 10yr 4/3 SiLo NCM 12.81 0-18 10yr 6/8 SiCiLo NCM 12.82 0-20 10yr 4/3 SiLo NCM 12.83 0-25 10yr 4/3 SiLo NCM 12.84 0-18 10yr 6/8 SiCiLo NCM 12.85 0-19 10yr 6/8 SiCiLo NCM 12.86 0-15 10yr 4/3 SiLo NCM 12.87 0-10 10yr 4/3 SiLo NCM 12.88 0-19 10yr 6/8 SiCiLo NCM 12.89 0-18 10yr 6/8 SiCiLo NCM 12.89 0-18 10yr 6/8 SiCiLo NCM 12.89 0-18 10yr 6/8 SiCiLo NCM 12.90 0-20 10yr 6/8 SiCiLo NCM 12.91 0-17 6/4 SaCILo	10.70				
12.74	12.73				
25-35 10yr 6/8 SiCILO NCM 12.75 0.23 10yr 4/2 SiLO NCM 23-33 10yr 6/8 SiCILO NCM 12.76 0.21 10yr 4/2 SiLO NCM 12.77 0.26 10yr 4/3 SiCILO NCM 12.77 0.26 10yr 6/3 SaCILO NCM 12.78 0.22 10yr 6/3 SaCILO NCM 12.79 0.10 10yr 4/3 SiLO NCM 12.79 0.10 10yr 4/3 SiLO NCM 12.80 0.28 10yr 6/8 SiCILO NCM 12.81 0.18 10yr 6/8 SiCILO NCM 18.28 10yr 6/8 SiCILO NCM 18.28 10yr 5/4 SaCILO NCM 18.28 10yr 5/4 SaCILO NCM 12.80 0.25 10yr 4/3 SiLO NCM 18.28 10yr 5/4 SaCILO NCM 18.28 10yr 5/4 SaCILO NCM 18.28 10yr 5/4 SaCILO NCM 18.28 10yr 5/3 SiCILO NCM 12.80 0.25 10yr 4/3 SiLO NCM 18.28 10yr 5/3 SiCILO NCM 18.28 10yr 5/3 SiCILO NCM 12.80 0.25 10yr 4/3 SiLO NCM 12.81 0.18 10yr 4/3 SiLO NCM 12.82 0.25 10yr 4/3 SiLO NCM 12.83 0.25 10yr 4/3 SiLO NCM 12.84 0.18 10yr 4/2 SiLO NCM 18.28 10yr 6/8 SiCILO NCM 18.29 10yr 4/3 SiLO NCM 18.29 10yr 4/3 SiLO NCM 18.20 10yr 4/3 SiLO NCM 18.21 10yr 6/8 SiCILO NCM 18.22 10yr 4/3 SiLO NCM 18.23 10yr 5/3 SiCILO NCM 18.24 10yr 4/3 SiLO NCM 18.25 10yr 5/3 SiCILO NCM 18.26 0.15 10yr 4/3 SiLO NCM 18.27 10yr 4/3 SiLO NCM 18.28 0.25 10yr 4/3 SiLO NCM 18.29 0.18 10yr 4/3 SiLO NCM 18.29 0.19 10yr 4/3 SiLO NCM 18.20 0.20 10yr	10.74				
12.75	12.74				
23-33 10yr 6/8 SiCILO NCM 27-6 0-21 10yr 4/2 SiLO NCM 21-31 10yr 6/8 SiCILO NCM 21-31 10yr 6/8 SiCILO NCM 22-77 0-26 10yr 4/3 SaCILO NCM 26-36 10yr 6/3 SaCILO NCM 22-32 10yr 6/8 SiCILO NCM 22-32 10yr 6/8 SiCILO NCM 22-32 10yr 4/2 SiLO NCM 22-33 10yr 6/8 SiCILO NCM 22-34 10yr 6/8 SiCILO NCM 28-38 10yr 4/2 SiLO NCM 28-38 10yr 6/8 SiCILO NCM 28-30 0-28 10yr 4/3 SaCILO NCM 28-30 10yr 4/3 SiLO NCM 28-30 10yr 4/3 SiLO NCM 28-30 10yr 5/3 SiCILO NCM 28-30 10yr 4/3 SiLO NCM 28-30 10yr 4/3 SiLO NCM 28-30 10yr 4/3 SiLO NCM 28-30 10yr 4/3 SiCILO NCM 28-30 10yr 5/3 SiCILO NCM 28-30 10yr 4/3 SiCILO NCM 29-30 10yr 4/3 SiCILO NCM 29-30 10yr 4/3 SiCILO NCM 29-30 10yr 4/3 SiCILO NCM 29-31 10yr 4/3 SaCILO NCM 29-31 10yr 4/3 SaCIL	10.75				
12.76	12.75				
21.31	10.77				
12.77	12.76				
26-36 10yr 6/3 SaCILO NCM 12.78 0-22 10yr 4/2 SiLO NCM 22-32 10yr 6/8 SiCILO NCM 12.79 0-10 10yr 4/3 SiLO Roots: NCM 12.80 0-28 10yr 4/2 SiLO NCM 12.81 0-18 10yr 4/3 SaCILO NCM 12.81 0-18 10yr 4/3 SaCILO NCM 12.82 0-20 10yr 4/3 SiLO NCM 12.83 0-25 10yr 4/3 SiLO NCM 12.84 0-18 10yr 6/8 SiCILO NCM 12.85 0-19 10yr 4/3 SiLO NCM 12.86 0-15 10yr 4/3 SiLO NCM 12.87 0-10 10yr 4/3 SaCILO NCM 12.88 0-25 10yr 4/3 SiLO NCM 12.89 10yr 6/8 SiCILO NCM 12.80 10yr 6/8 SiCILO NCM 12.81 10yr 6/8 SiCILO NCM 12.82 10yr 6/8 SiCILO NCM 12.83 10yr 6/8 SiCILO NCM 12.84 0-18 10yr 4/3 SaCILO NCM 12.85 0-19 10yr 4/3 SaCILO NCM 12.86 0-15 10yr 4/3 SiCILO NCM 12.87 0-10 10yr 4/3 SiLO NCM 12.88 0-25 10yr 5/3 SiCILO NCM 12.89 0-18 10yr 6/8 SiCILO NCM 12.89 0-18 10yr 4/3 SaCILO NCM 12.89 0-18 10yr 4/3 SiCILO NCM 12.90 0-20 10yr 4/3 SiLO NCM 12.91 0-21 10yr 4/3 SaCILO NCM	10.77				
12.78	12.77				
10	10.70				
12.79	12.78				
12.80	10.70				
28-38 10yr 6/8 SiCILO NCM 12.81 0.18 10yr 4/3 SaCILO NCM 18-28 10yr 5/4 SaCILO NCM 12.82 0.20 10yr 4/3 SiLO NCM 12.83 0.25 10yr 4/3 SiLO NCM 12.84 0.18 10yr 4/2 SiLO NCM 12.84 0.18 10yr 4/2 SiLO NCM 18-28 10yr 6/8 SiCILO NCM 12.85 0.19 10yr 4/3 SaCILO NCM 12.86 0.15 10yr 4/3 SiCILO NCM 12.87 0.10 10yr 4/3 SiCILO NCM 12.88 0.25 10yr 5/3 SiCILO NCM 12.89 0.18 10yr 4/3 SiCILO NCM 12.89 0.18 10yr 4/3 SiCILO NCM 12.90 0.20 10yr 6/4 SaCILO NCM 12.91 0.21 10yr 4/3 SiCILO NCM 12.92 10yr 6/8 SiCILO NCM 12.93 0.10 10yr 4/3 SiCILO NCM 12.90 0.20 10yr 6/4 SaCILO NCM 12.91 0.21 10yr 4/3 SiCILO NCM 12.91 0.21 10yr 4/3 SaCILO NCM 12.91 10yr 6/4 SaCILO NCM					
12.81	12.80				
18-28	10.04				
12.82	12.81				
20-30 10yr 5/3 SiCILO NCM 12.83 0-25 10yr 4/3 SiLO NCM 12.84 0-18 10yr 4/2 SiLO NCM 12.85 0-19 10yr 4/3 SaCILO NCM 12.86 0-15 10yr 4/3 SiLO NCM 12.86 0-15 10yr 4/3 SiLO NCM 12.87 0-10 10yr 4/3 SiLO NCM 12.88 0-25 10yr 5/3 SiCILO NCM 12.89 0-18 10yr 4/2 SiLO NCM 12.89 0-18 10yr 4/3 SaCILO NCM 12.90 0-20 10yr 4/3 SiLO NCM 12.91 0-21 10yr 4/3 SaCILO NCM	10.00				
12.83	12.82				
25-35 10yr 5/3 SiCILO NCM 12.84 0-18 10yr 4/2 SiLO NCM 18-28 10yr 6/8 SiCILO NCM 12.85 0-19 10yr 4/3 SaCILO NCM 19-29 10yr 6/4 SaCILO NCM 12.86 0-15 10yr 4/3 SiLO NCM 12.87 0-10 10yr 4/3 SiLO NCM 12.88 0-25 10yr 5/3 SiCILO NCM 12.88 0-25 10yr 4/2 SiLO NCM 12.89 0-18 10yr 4/3 SaCILO NCM 12.90 0-20 10yr 4/3 SiLO NCM 12.91 0-21 10yr 4/3 SiCILO NCM 12.91 0-21 10yr 4/3 SaCILO NCM 12.92 10yr 6/4 SaCILO NCM 12.93 10yr 6/4 SaCILO NCM 12.94 0-21 10yr 4/3 SaCILO NCM 12.96 0-20 10yr 4/3 SaCILO NCM 12.97 0-21 10yr 4/3 SaCILO NCM 12.98 0-21 10yr 4/3 SaCILO NCM 12.99 0-21 10yr 4/3 SaCILO NCM 12.91 0-21 10yr 4/3 SaCILO NCM 12.91 0-21 10yr 4/3 SaCILO NCM 12.91 0-21 10yr 4/3 SaCILO NCM	10.00				
12.84	12.83				
18-28	10.04				
10	12.84				
19-29	10.05				
12.86	12.85				
15-25 10yr 5/3 SiCILo NCM 12.87 0-10 10yr 4/3 SiLo NCM 10-20 10yr 5/3 SiCILo NCM 12.88 0-25 10yr 4/2 SiLo NCM 20-25 10yr 6/8 SiCILo Rocks; NCM 12.89 0-18 10yr 4/3 SaCILo NCM 18-28 10yr 6/4 SaCILo NCM 12.90 0-20 10yr 4/3 SiLo NCM 20-30 10yr 5/3 SiCILo NCM 12.91 0-21 10yr 4/3 SaCILo NCM 21-31 10yr 6/4 SaCILO NCM 21-31	10.07				
10-20	12.86				
10-20 10yr 5/3 SiCILo NCM 12.88 0-25 10yr 4/2 SiLo NCM 20-25 10yr 6/8 SiCILo Rocks; NCM 12.89 0-18 10yr 4/3 SaCILo NCM 18-28 10yr 6/4 SaCILO NCM 12.90 0-20 10yr 4/3 SiLo NCM 20-30 10yr 5/3 SiCILO NCM 12.91 0-21 10yr 4/3 SaCILO NCM 21-31 10yr 6/4 SaCILO NCM 21-31	10.07				
12.88 0-25 10yr 4/2 SiLo NCM 20-25 10yr 6/8 SiCILo Rocks; NCM 12.89 0-18 10yr 4/3 SaCILo NCM 18-28 10yr 6/4 SaCILo NCM 12.90 0-20 10yr 4/3 SiLo NCM 20-30 10yr 5/3 SiCILo NCM 12.91 0-21 10yr 4/3 SaCILo NCM 21-31 10yr 6/4 SaCILo NCM	12.87				
20-25 10yr 6/8 SiCILO Rocks; NCM 12.89 0-18 10yr 4/3 SaCILO NCM 18-28 10yr 6/4 SaCILO NCM 12.90 0-20 10yr 4/3 SiLO NCM 20-30 10yr 5/3 SiCILO NCM 12.91 0-21 10yr 4/3 SaCILO NCM 21-31 10yr 6/4 SaCILO NCM	10.00				
12.89 0-18 10yr 4/3 SaCILo NCM 18-28 10yr 6/4 SaCILo NCM 12.90 0-20 10yr 4/3 SiLo NCM 20-30 10yr 5/3 SiCILo NCM 12.91 0-21 10yr 4/3 SaCILo NCM 21-31 10yr 6/4 SaCILo NCM	12.88				
18-28 10yr 6/4 SaCILo NCM	10.00				
12.90 0-20 10yr 4/3 SiLo NCM 20-30 10yr 5/3 SiCILo NCM 12.91 0-21 10yr 4/3 SaCILo NCM 21-31 10yr 6/4 SaCILo NCM	12.89				
20-30 10yr 5/3 SiCILo NCM	10.00				
12.91	12.90				
21-31 10yr 6/4 SaCILo NCM					
	12.91				
12.92					
	12.92	0-26	10yr 4/2	SiLo	Rocks; NCM

12.93	0-20	10yr 4/3	SiLo	Rocks; NCM
12.94	0-20	10yr 4/3	SaCILo	NCM
12.74	19-29	10yr 6/4	SaCILo	NCM
12.95	0-20	10yr 4/3	SiLo	Roots; NCM
12.96	0-20	10yr 4/2	SiLo	NCM
12.70	18-28	10yr 6/8	SiCILo	NCM
12.97	0-8	10yr 4/3	SaCILo	NCM
12.77	8-18	10yr 6/3	SaCILo	NCM
12.98	0-10	10yr 4/3	SiLo	NCM
12.70	20-30	10yr 5/3	SiCILo	NCM
12.99	0-26	10yr 4/2	SiLo	NCM
12.77	26-36	10yr 4/2	SiCILo	NCM
12.100	0-16	10yr 4/3	SaCILo	NCM
12.100	16-26	10yr 6/3	SaCILo	NCM
13.01	0-20	10yr 4/2	SiLo	NCM
13.01	20-31	10yr 6/8	SiCILo	NCM
13.02	0-30	10yr 4/2	SiLo	NCM
13.02	30-40	10yr 4/2	SiCILo	NCM
13.03	0-25	10yr 4/2	SiLo	NCM
13.03	25-35	10yr 4/2	SiCILo	NCM
13.04	0-21	10yr 4/2	SiLo	NCM
13.04	21-31	10yr 6/8	SiCILo	NCM
13.05	0-29	10yr 4/2	SiLo	NCM
13.03	29-39	10yr 4/2	SiCILo	NCM
13.06	0-30	10yr 4/2	SiLo	NCM
13.00	30-40	10yr 4/2	SiCILo	NCM
13.07	0-28	10yr 4/2	SiLo	NCM
13.07	28-38	10yr 4/2	SiCILo	NCM
13.08	0-20	10yr 4/2	SiLo	NCM
13.00	20-30	10yr 6/8	SiCILo	NCM
13.09	0-27	10yr 4/2	SiLo	NCM
13.07	27-37	10yr 6/8	SiCILo	NCM
13.10	0-25	10yr 4/2	SiLo	NCM
13.10	25-35	10yr 4/2	SiCILo	NCM
13.11	0-28	10yr 4/3	SiLo	NCM
13.11	28-38	10yr 6/4	SiCILo	NCM
13.12	0-30	10yr 4/3	SiLo	NCM
13.12	30-40	10yr 6/4	SiCILo	NCM
13.13	0-28	10yr 4/3	SiLo	NCM
13.13	28-38	10yr 6/4	SiCILo	NCM
13.14	0-27	10yr 4/3	SiLo	NCM
10.11	27-37	10yr 4/3	SiCILo	NCM
13.15	0-28	10yr 4/3	SiLo	NCM
13.13	28-38	10yr 4/3	SiCILo	NCM
13.16	0-30	10yr 4/3	SiLo	NCM
13.10	30-40	10yr 7/3	SiCILo	NCM
13.17	0-28	10yr 4/3	SiLo	NCM
13.17	28-38	10yr 7/3	SiCILo	NCM
13.18	0-29	10yr 4/3	SiLo	NCM
13.10	29-39	10yr 7/3	SiCILo	NCM
13.19	0-27	10yr 4/3	SiLo	NCM
10.17	27-37	10yr 7/3	SiCILo	NCM
13.20	0-27	10yr 4/3	SiLo	NCM
10.20	27-37	10yr 7/3	SiCILo	NCM
13.21	0-23	10yr 4/3	SaCILo	NCM
10.21	23-33	10yr 5/4	SaCILo	NCM
13.22	0-22	10yr 4/3	SaCILo	NCM
10.22	22-32	10yr 5/4	SaCILo	NCM
L	ZZ-JZ	10 yr 5/4	JUCILU	

13.23	0-27	10yr 4/3	SaCILo	NCM
13.23	27-37	10yr 4/3	SaCILo	NCM
13.24	0-29		SaCILo	NCM
13.24	29-39	10yr 4/3		
13.25	0-31	10yr 5/4	SaCILo SaCILo	NCM NCM
13.25	31-41	10yr 4/3	SaCILo	NCM
12.24		10yr 5/4		
13.26	0-21	10yr 4/3	SaCILo	NCM NCM
12.27	21-31	10yr 5/4	SaCILo	NCM NCM
13.27	0-29 29-39	10yr 4/3	SaCILo SaCILo	NCM NCM
12.20	0-25	10yr 5/4		NCM
13.28		10yr 4/3	SaCILo	NCM
12.20	25-35	10yr 5/4	SaCILo	
13.29	0-28	10yr 4/3	SaCILo	NCM
12.20	28-38	10yr 5/4	SaCILo	NCM NCM
13.30	0-29	10yr 4/3	SaCILo	NCM NCM
10.01	29-39	10yr 5/4	SaCILo	NCM
13.31	0-27	10yr 4/3	SiLo	NCM NCM
12.22	27-37	10yr 7/3	SiCILo	NCM
13.32	0-29	10yr 4/3	SiLo	NCM NOM
12.22	29-39	10yr 7/3	SiCILo	NCM NCM
13.33	0-28	10yr 4/3	SiLo	NCM NOM
10.04	28-38	10yr 7/3	SiCILo	NCM
13.34	0-25	10yr 4/3	SiLo	NCM
10.05	25-35	10yr 7/3	SiCILo	NCM
13.35	0-26	10yr 4/3	SiLo	NCM
10.04	26-37	10yr 7/3	SiCILo	NCM
13.36	0-28	10yr 4/3	SiLo	NCM
	28-38	10yr 7/3	SiCILo	NCM
13.37	0-28	10yr 4/3	SiLo	NCM
	28-38	10yr 7/3	SiCILo	NCM
13.38	0-20	10yr 4/3	SiLo	NCM
	20-30	10yr 7/3	SiCILo	NCM
13.39	0-27	10yr 4/3	SiLo	NCM
	27-37	10yr 7/3	SiCILo	NCM
13.40	0-27	10yr 4/3	SiLo	NCM
	27-37	10yr 7/3	SiCILo	NCM
13.41	0-16	10yr 4/2	SiLo	NCM
	16-26	10yr 6/8	SiCILo	NCM
13.42	0-20	10yr 4/2	SiLo	NCM
	20-30	10yr 6/8	SiCILo	NCM
13.43	0-18	10yr 4/2	SiLo	NCM
	18-28	10yr 6/8	SiCILo	NCM
13.44	0-24	10yr 4/2	SiLo	NCM
	24-34	10yr 6/8	SiCILo	NCM
13.45	0-23	10yr 4/2	SiLo	NCM
	23-33	10yr 6/8	SiCILo	NCM
13.46	0-22	10yr 4/2	SiLo	NCM
	22-32	10yr 6/8	SiCILo	NCM
13.47	0-26	10yr 4/2	SiLo	NCM
	26-36	10yr 6/8	SiCILo	NCM
13.48	0-20	10yr 4/2	SiLo	NCM
	20-30	10yr 6/8	SiCILo	NCM
13.49	0-21	10yr 4/2	SiLo	NCM
	21-31	10yr 6/8	SiCILo	NCM
13.50	0-24	10yr 4/2	SiLo	NCM
	24-34	10ýr 6/8	SiCILo	NCM
13.51	0-28	10yr 4/3	SaCILo	NCM
	28-38	10yr 5/4	SaCILo	NCM
	-			

13.52	0-25	10yr 4/3	SaCILo	NCM
13.32	25-35	10yr 4/3	SaCILO	NCM
13.53	0-24	10yr 4/3	SaCILO	NCM
13.53	24-34	10yr 4/3	SaCILO	NCM
13.54	0-21	10yr 5/4 10yr 4/3	SaCILO	NCM
13.34	21-31	10yr 4/3	SaCILO	NCM
13.55	0-17		SaCILO	NCM
13.33	17-27	10yr 4/3	SaCILO	NCM
12 F4	0-24	10yr 5/4 10yr 4/3	SaCILO	NCM
13.56	24-34	10yr 4/3	SaCILO	NCM
13.57	0-26	10yr 5/4 10yr 4/3	SaCILO	NCM
13.57	26-36	10yr 4/3	SaCILO	NCM
13.58	0-32	10yr 3/4 10yr 4/3	SaCILo	NCM
13.30	32-42	10yr 4/3	SaCILo	NCM
13.59	0-29	10yr 4/3	SaCILO	NCM
13.39	29-39	10yr 4/3	SaCILo	NCM
13.60	0-32	10yr 3/4 10yr 4/3	SaCILo	NCM
13.00	32-42	10yr 4/3	SaCILO	NCM
12 /1				NCM
13.61	0-15	10yr 4/3	SiLo	
12.42	15-25	10yr 7/3	SiCILo	NCM NCM
13.62	0-20	10yr 4/3	SiLo	
10.70	20-30	10yr 7/3	SiCILo	NCM Dealer NCM
13.63	0-10	10yr 4/3	SiLo	Rocks; NCM
13.64	0-26	10yr 4/3	SiLo	NCM NCM
10.75	26-36	10yr 7/3	SiCILo	NCM
13.65	0-29	10yr 4/3	SiLo	NCM
10.77	29-39	10yr 7/3	SiCILo	NCM
13.66	0-26	10yr 4/3	SiLo	NCM
10 / 7	26-36	10yr 7/3	SiCILo	NCM
13.67	0-27	10yr 4/3	SiLo	NCM NCM
12.70	27-37	10yr 7/3	SiCILo	NCM
13.68	0-27	10yr 4/3	SiLo	NCM
12.70	27-37	10yr 7/3	SiCILo	NCM NCM
13.69	0-28	10yr 4/3 10yr 7/3	SiLo SiCILo	NCM NCM
12.70	28-38			
13.70	0-28	10yr 4/3	SiLo	NCM NCM
10 71	28-38	10yr 7/3	SiCILo	NCM NCM
13.71	0-23	10yr 4/2	SiLo	NCM
10.70	23-33	10yr 6/8	SiCILo	NCM
13.72	0-30	10yr 4/2	SiLo	NCM NCM
12 72	30-40	10yr 6/8	SiCILO	NCM NCM
13.73	0-27	10yr 4/2	SiLo	NCM
12.74	27-37	10yr 6/8	SiCILO	NCM NCM
13.74	0-30	10yr 4/2	SiLo	NCM NCM
12.75	30-40	10yr 6/8	SiCILO	NCM
13.75	0-23	10yr 4/2	SiLo	NCM NCM
12.74	23-33	10yr 6/8	SiCILO	NCM
13.76	0-15	10yr 4/2	SiLo	NCM
12 77	15-25	10yr 6/8	SiCIL0	NCM NCM
13.77	0-21	10yr 4/2	SiLo	NCM
12.70	21-31	10yr 6/8	SiCILo	NCM NCM
13.78	0-18	10yr 4/2	SiLo	NCM
12.70	18-28	10yr 6/8	SiCILo	NCM NCM
13.79	0-22	10yr 4/2	SiLo	NCM
12.00	22-32	10yr 6/8	SiCILo	NCM NCM
13.80	0-25	10yr 4/2	SiLo	NCM
12.01	25-35	10yr 6/8	SiCILO	NCM NCM
13.81	0-29	10yr 4/3	SaCILo	NCM

	29-39	10yr 5/4	SaCILo	NCM
13.82	0-39	10yr 4/2	SaCILo	NCM
13.02	39-49	10yr 5/3	SaCILo	NCM
13.83	0-33	10yr 4/2	SaCILo	NCM
13.03	33-43	10yr 5/4	SaCILo	NCM
12.04				NCM
13.84	0-28	10yr 4/3	SaCILo	
12.05	28-38	10yr 5/3	SaCILo	NCM
13.85	0-27	10yr 4/2	SaCILo	NCM
10.07	27-37	10yr 5/3	SaCILo	NCM
13.86	0-28	10yr 4/2	SaCILo	NCM
10.07	28-38	10yr 5/4	SaCILo	NCM
13.87	0-26	10yr 4/2	SaCILo	NCM
	26-36	10yr 5/4	SaCILo	NCM
13.88	0-24	10yr 4/2	SaCILo	NCM
	24-34	10yr 5/4	SaCILo	NCM
13.89	0-28	10yr 4/2	SaCILo	NCM
	28-38	10yr 5/4	SaCILo	NCM
13.90	0-27	10yr 4/2	SaCILo	NCM
	27-37	10yr 5/4	SaCILo	NCM
13.91	0-26	10yr 4/2	SiLo	NCM
	26-36	10yr 6/8	SiCILo	NCM
13.92	0-28	10yr 4/3	SiLo	NCM
	28-38	10yr 7/3	SiCILo	NCM
13.93	0-19	10yr 4/2	SiLo	NCM
	19-29	10yr 6/8	SiCILo	NCM
13.94	0-26	10yr 4/3	SaCILo	NCM
10171	26-36	10yr 5/4	SaCILo	NCM
13.95	0-29	10yr 4/3	SiLo	NCM
10.70	29-39	10yr 7/3	SiCILo	NCM
13.96	0-20	10yr 4/2	SiLo	NCM
13.70	20-30	10yr 6/8	SiCILo	NCM
13.97	0-24	10yr 4/3	SaCILo	NCM
13.77	24-34	10yr 5/4	SaCILo	NCM
13.98	0-29	10yr 4/3	SiLo	NCM
13.70	29-39	10yr 7/3	SiCILo	NCM
12.00				NCM
13.99	0-15	10yr 4/2	SiLo	
12 100	15-25	10yr 6/8	SiCILo	NCM NCM
13.100	0-28	10yr 4/3	SiLo	NCM NCM
1/0.01	28-38	10yr 7/3	SiCILo	NCM
K2.01	0-25	10YR 3/3	SiLo	NCM
	25-33	Mottled	CILo	NCM
K3.01	0-28	10YR 3/3	SiLo	NCM
		10YR 5/3,		
	28-36	mottled	CILo	NCM
K3.01R1	0-20	10YR 3/3	SiLo	NCM
		10YR 5/3,		
	20-30	mottled 6/4,6/3	CILo	NCM
K3.01R2	0-18	10YR 4/3	SiCl	NCM
	18-33	10YR 5/4	SiCI	NCM
K3.01R3	0-32	10YR 3/3	SiLo	NCM
		10YR 5/3,		
	32-42	mottled 6/4,6/3	CILo	NCM
K3.01R4	0-26	10YR 3/3	SiLo	NCM
1.0.011.7	0 20	10YR 5/3,	JILU	TION .
	26-31	mottled 6/4,6/3	CILo	NCM
	ZU-3 I	mouleu 0/4,0/3	UILU	IVOIVI

Appendix E
Artifact Inventory

Shovel Test	Stratum	Depth (cmbs)	Count	Description	Comments	Production Date Range	Sources
C5.09	1	0-21	1	Projectile Point/Biface	>5% Cortical; Gray Chert. Straight Stemmed, Approx. 5.5 cm long and 3 cm wide at the shoulders, and 0.5 cm thick at the thickest point.	Possible Bare Island or Lamoka (Early-Late Archaic)	Ritchie 1971
C6.01	1	0-26	6	White Refined Earthenware	Undecorated		
C6.01	1	0-26	1	White Refined Earthenware	Blue Flow Body Sherd		
C6.01	1	0-26	1	Bottle Glass Fragment	Colorless		
C6.03	1	0-34	2	Window Glass Fragments			
C6.06	2	17-32	1	White Refined Earthenware	Undecorated Body Sherd		
C6.08	2	13-27	1	Bottle Glass Fragment	Colorless		
Conderman Prehistoric Site	Surface	Surface	1	Modified Chert Flake	<5% cortex on dorsal site, Gray Chert (3.0 cm)		
Conderman Prehistoric Site	Surface	Surface	1	Unmodified Chert Flake	Noncortical; Gray Chert (2.0 cm)		
Conderman Prehistoric Site	Surface	Surface	7	Lithic Shatter	Noncortical; Gray Chert		
Conderman Prehistoric Site	Surface	Surface	1	Lithic Shatter	50% Cortical; Gray Chert		
D1 Surface	Surface	Surface	1	Lithic Flake	Noncortical; Gray Chert (2.5 cm)		
F1.41	1	0-36	1	White Refined Earthenware Transferprint	Light Blue	1830+	FMNH, 2016
F1.43	1	0-33	1	Red Brick	Fragment		
			1	Refined Earthenware	Raised Molded "Bump" Design In Body; Missing Glaze	1810s-Early 20th C	UVM, 2016
F1.44	1	0-22	1	Refined Earthenware	Possible Black Transfer	1830-1864	MACL, 2016
F1.45	1	0-33	1	White Refined Earthenware Transferprint	Light Blue	1830+	FMNH, 2016
F1.50	1	0-25	1	Glazed Red Earthenware	Possible Drainage Tile/Firebrick		
F1.53	1	0-18	1	Glazed Red Earthenware	Possible Drainage Tile/Firebrick		
F1.54	1	0-38	1	Refined Earthenware	Unglazed Body Fragment	1830+	FMNH, 2016
F1.55	2	36-48	1	Refined Earthenware	Unglazed Body Fragment	1830+	FMNH, 2016
F1.55	2	36-48	1	Refined Earthenware	Dark Blue; Possible Flow Blue	1860-1890	MACL, 2016
F1.56	1	0-31	3	Red Brick	Fragments		
			3	Refined Earthenware	Whiteware	1830+	FMNH, 2016
			1	Green Bottle Glass	Body Fragment		

Shovel Test	Stratum	Depth (cmbs)	Count	Description	Comments	Production Date Range	Sources
			1	White Refined Earthenware	Light Blue	1830+	FMNH. 2016
				Transferprint		1830+	FIVINH, 2010
			1	Clear Glass			
			1	Glazed Red Earthenware	Possible Drainage Tile		
F1.57	1	0-29	2	Refined Earthenware	Whiteware	1830+	FMNH, 2016
			1	Refined Earthenware	Dark Blue; Possible Flow Blue	1860-1890	MACL, 2016
F1.58	1	0-26	1	Refined Earthenware	Whiteware	1830+	FMNH, 2016
F1.60	1	0-18	1	Clear Flat Glass	Possible Window		
			1	Cut Nail		1810s-Early 20th C	UVM, 2016
F1.62	1	0-36	1	Refined Earthenware	Whiteware	1830+	FMNH, 2016
F2.03	1	0-40	6	Refined Earthenware	Whiteware	1830+	FMNH, 2016
			1	Cut Nail		1810s-Early 20th C	UVM, 2016
F2.25	1	0-45	1	Light Red Brick	Fragment; Possible Firebrick		
F3.02	1	0-27	1	Refined Earthenware	Whiteware	1830+	FMNH, 2016
G9.46	1	0-31	1	Refined Earthenware	Whiteware Vessel Rim Section With Gold Luster	1810s-Early 20th C	
H2.56	1	0-30	1	Bifacial core	>5% Cortical; Dark Gray Chert; 3.0 cm long		
Area H3 Surface	Surface	Surface	1	Unmodified Chert Flake	>5% Cortical; Dark Gray Chert (2.0 cm)		
H3.01	1	0-32	2	Cut Nail		1810s-Early 20th C	UVM, 2016
H3.01	1	0-32	1	Wire Nail		Post-1890	UVM, 2016
H3.01	1	0-32	1	Porcelain Teacup Handle	Undecorated		
H3.01	1	0-32	6	Brick Fragment	Red		
H3.01	1	0-32	3	Window Glass Fragment	Colorless		
H3.01	1	0-32	1	Coal			
H3.01	1	0-32	1	Plastic Fragment			
H3.01	1	0-32	2	White Refined Earthenware	Blue Flow Body Sherd	1830+	FMNH, 2016
H3.02	1	0-33	4	Brick Fragment	Red		
H3.02	1	0-33	1	Window Glass Fragment	Colorless		
H3.03	1	0-23	2	Window Glass Fragment	Colorless		
H3.03	1	0-23	1	Brick Fragment	Red		
H3.04	1	0-30	1	White Refined Earthenware	Undecorated	1830+	FMNH, 2016
H3.04	1	0-30	1	Kaolin Pipe Stem	Line and dot embossing		
H3.04	1	0-30	1	Brick Fragment	Red		
H3.05	1	0-34	1	Unmodified Chert Microflake	Noncortical; Gray Chert (<0.5 cm)		
H3.05.R1	1	0-40	3	Unmodified Chert Microflake	Noncortical; Gray Chert (<0.5 cm)		
H3.05.R8	1	0-20	4	Lithic Shatter	Noncortical; Gray Chert		

Shovel Test	Stratum	Depth (cmbs)	Count	Description	Comments	Production Date Range	Sources
H3.05.R8	1	0-20	7	Unmodified Chert Microflake	Noncortical; Gray Chert (<0.5 cm)		
H3.05.R9	1	0-30	5	Unmodified Chert Microflake	Noncortical; Gray Chert (<0.5 cm)		
H3.05.R9	1	0-30	1	Lithic Shatter	Noncortical; Gray Chert		
Area 14 Surface	Surface	Surface	1	Biface	Gray Chert; approximately 4.0 cm long, 2.5 cm wide at its base, and 0.4 cm wide at its widest point		
Area I4 Surface	Surface	Surface	13	Unmodified Chert Flake	20% Cortical; Gray/Dark Gray Chert (Four 2.0 cm, Nine 1.5 cm)		
Area 14 Surface	Surface	Surface	2	Lithic Shatter	Noncortical; Gray Chert		
Mack School Prehistoric Site	Surface	Surface	5	Lithic Shatter	Noncortical; Gray Chert		
Van Keuren Prehistoric Site 1	Surface	Surface	1	Unmodified Chert Flake	Noncortical; Gray Chert (2.5 cm)		
Van Keuren Prehistoric Site 2	Surface	Surface	5	Unmodified Chert Flake	Noncortical; Gray Chert (5mm)		
Van Keuren Prehistoric Site 2	Surface	Surface	3	Lithic Shatter	Noncortical; Gray Chert		