



ANDREW M. CUOMO

Governor

ROSE HARVEY
Commissioner

July 28, 2017

Andrew C. Davis State of New York Department of Public Service 3 Empire State Plaza Albany, NY 12223-1350 (via email)

Re: PSC/Article 10

Baron Winds Project/76 Turbines/300MW

Towns of Cohocton, Dansville, Fremont, Hornell and Wayland, Steuben County

15PR02834

Dear Mr. Davis:

The Office of Parks, Recreation and Historic Preservation (OPRHP) has been asked for comments on this undertaking by the project sponsor. We are providing this information as part of what we anticipate will by a coordinated Section 14.09 (NYPRHPL) review. Our assessment relates only to historic buildings and archaeological resources. Please note that our findings do not include potential environmental impacts to New York State Parkland that may be involved in or near the project. Such impacts must be considered as part of the environmental review of the project pursuant to the State Environmental Quality Review Act (New York Environmental Conservation Law Article 8) and its implementing regulations (6 NYCRR Part 617).

This letter is to inform your agency that we have received a request to evaluate properties for potential historic/cultural significance. The material submitted was based on our agency's *generic wind farm survey guidance (2006)*. The evaluated survey area, as defined by our guidance, was a five-mile ring drawn around each of the individual turbine sites. The outer edges of these circles are connected thus producing a five-mile survey area around the entire project. It was also recommended that for an analysis of potential visual impacts to historic resources that the next step was to determine sight lines based on topographic features and the locations and maximum heights of each turbine.

The building survey data was received in April 2017 and subsequent information requests were completed by the applicant in May. The survey of historic architecture was presented in two volumes titled: *Historic Architectural Resources Survey-Baron Winds Project (April 2017, edr.)* This document identified a total of 265 individual properties within the survey area. The survey included 9 previously listed National Register properties (1 of which, the Adsit House is no longer extant reducing this number to 8); 88 individual properties were identified as meeting the register criteria, 30 properties we identified as contributing to historic districts; 130 properties were noted as not meeting the criteria; 6 previously identified eligible properties were no longer extant; and 2 previously identified cemeteries were inaccessible for updated evaluations.

The Division for Historic Preservation reviewed the assessments prepared by the consultants and found that we concurred with all but 18 of their determinations. Our findings are noted in the attached Appendix A.

The listed and eligible resources identified in the survey report are diverse in both nature and their physical settings. Properties that will be in the view shed of the project include those in established village/hamlet settings as well as resources that occupy open rural agricultural settings. With few exceptions the scale of the building stock is limited to the height of single and two-story residential, commercial and agricultural buildings with few non-agricultural elements breaking the treetops in this sparsely populated area.

Within the survey area, this agency has identified several key loci where visual impacts should be carefully assessed. These areas encompass the Village of Cohocton (Larrowe House, the Village of Wayland and the Hornell Historic District. Many of these resources may have a direct visual connection to the proposed towers. In addition, several of the individual rural agrarian properties will be in the viewshed of a significant number of the proposed towers. Given the dramatic topography of this area the potential view shed/setting impacts associated with these resources should be carefully assessed.

Although the full extent of potential impacts from the proposed undertaking cannot be assessed absent simulations as part of a comprehensive visual analysis, OPRHP believes that sufficient information does exist to determine that under Section 14.09, 1(c) of New York State Parks and Recreation Law, the undertaking will have an *Adverse Impact* on cultural resources. The introduction of the sleek, ultramodern, approximately 450+ foot tall¹ kinetic wind turbines (up to 76 proposed) throughout this scenic landscape forever alters and changes the rural setting, which itself is a significant element in much of the survey area and serves as the backdrop for the architectural, cultural and scenic tourism heritage of these communities. We also note that the archaeological assessment for the project is ongoing.

We would recommend that the applicant utilize the visual analysis as a tool to aid in the exploration of feasible and prudent alternatives that avoid or minimize the adverse impact(s). The assessment of potential impact avoidance options may include previous efforts to reduce the number of turbines, the relocation of turbine units, and/or various screening options. We would recommend that only after an assessment of avoidance options has been established should potential mitigation options be discussed. All consultation regarding avoidance options and potential later mitigation options should involve those state/federal agencies directly associated with the permitting/approval process for this project.

At this point in time we have concluded our evaluation of eligible resources and the potential impacts to those resources associated with this project. Please be aware that we will be asking the project sponsor for GPS data gathered as part of the survey.

If I can be of any further assistance I can be reached at john.bonafide@parks.ny.gov or (518) 268-2166.

Singerely,

John A. Bonafide

Director, Technical Preservation Services Bureau

Agency Historic Preservation Officer

cc: Grant Johnson, EDR (via CRIS email) att: Appendix A-Resource Assessment

¹ Approximate blade tip height based on an identified hub height of 330 feet (Everpower project web site).

Appendix A-Resource Assessment

Survey ID	USN	Address	Property description and/ or name	Municipality	County	Recommendation of NRHP Eligibility (EDR)	NYSPO Finding
1	N/A	North side of Eveland Road	Three-quarter-acre cemetery with an estimated 90 headstones circa 1821 (North Oak Hill Cemetery).	Town of Dansville	Steuben	NRHP-Eligible Resource (EDR Recommended)	Concur
2	N/A	South side of Cemetery Road	Three-acre cemetery with an estimated 1150 headstones circa 1830 (Rogersville Forest Lawn Cemetery).	Town of Dansville	Steuben	NRHP-Eligible Resource (EDR Recommended)	Concur
3	N/A	9645 County Route 46	Two-story, Stick-style, "L"-haped clapboard residence with center gables and decorative trusses.	Town of Dansville	Steuben	NRHP-Eligible Resource (EDR Recommended)	Concur
4	N/A	North side of Cobbs School Road	One-half-acre cemetery with 11 stones standing circa 1818 (Cream Hill Cemetery).	Town of Dansville	Steuben	NRHP-Eligible Resource (EDR Recommended)	Concur
5	N/A	West side of Demmery Road	One-acre cemetery with an estimated 85 headstones circa 1822 (Beachville Cemetery).	Town of Dansville	Steuben	NRHP-Eligible Resource (EDR Recommended)	Concur
6	N/A	East side of County Route 21	Two-and-a-half-acre cemetery with an estimated 700 headstones circa 1813 (Loon Lake Union Cemetery).	Town of Wayland	Steuben	NRHP-Eligible Resource (EDR Recommended)	Concur
7	N/A	Corner of County Route 92 and Emo Road	Three-quarter-acre cemetery with an estimated 170 headstones circa 1853 (North Loon Lake Cemetery).	Town of Wayland	Steuben	NRHP-Eligible Resource (EDR Recommended)	Concur
8	N/A	East side of County Route 92	One-half-acre cemetery with an estimated 240 headstones circa 1813 (East Wayland Cemetery).	Town of Wayland	Steuben	NRHP-Eligible Resource (EDR Recommended)	Concur
9	N/A	10719 State Route 21	Two-story Greek Revival-style residence with gable-front-and-wing massing and farm buildings.	Town of Wayland	Steuben	NRHP-Eligible Resource (EDR Recommended)	Concur
10	10128.000003	2452 Quanz Road	Two-story Queen Anne-style brick and clapboard residence with round tower and porte cochere.	Town of Wayland	Steuben	NRHP-Eligible Resource (EDR Recommended)	Concur
11	N/A	11118 County ₉₁ Route	Two-story brick parochial school and rectory circa 1924 (Henkel Memorial School).	Town of Wayland	Steuben	NRHP-Eligible Resource (EDR Recommended)	Do Not Concur- NOT NRE
12	N/A	East side of State Route 63 and Dieter Road	Two-and-a-half-acre cemetery with an estimated 350 headstones circa 1878 (Old St Joseph Cemetery).	Town of Wayland	Steuben	NRHP-Eligible Resource (EDR Recommended)	Concur
13	N/A	11485 State Route 15	One-story vernacular residence with aluminum siding and gable-front-and-wing massing.	Town of Wayland	Steuben	Not NRHP-Eligible Resource (EDR Recommended)	Concur
14	N/A	401 Second Avenue	Two-story Craftsman-style wood shingle residence with side-gable roof and gable dormer.	Village of Wayland	Steuben	NRHP-Eligible Resource (EDR Recommended)	Do Not Concur- NOT NRE
15	N/A	317 Clark Street	Two-story Mansard-style asymmetrical residence with flared roof, dormers, and recessed door.	Village of Wayland	Steuben	NRHP-Eligible Resource (EDR Recommended)	Concur

16	N/A	206 Fremont Street	Church with vinyl siding, center square bell tower and cruciform plan (Holy Family Catholic Church).	Village of Wayland	Steuben	Not NRHP-Eligible Resource (EDR Recommended)	Concur
17	N/A	209 Fremont Street	Former two-story parochial school building circa 1931, no longer extant (Saint Joseph's School).	Village of Wayland	Steuben Longer Extant	Resource No Longer Extant	Concur
18	N/A	5 Hamilton Street	One-and-a-half-story Craftsman-style brick and stucco residence with centered shed dormer.	Village of Wayland	Steuben	Not NRHP-Eligible Resource (EDR Recommended)	Concur
19	N/A	12 Hamilton Street	Two-story Italianate-style clapboard residence with full length porch and decorative brackets.	Village of Wayland	Steuben	NRHP-Eligible Resource (EDR Recommended)	Concur
20	N/A	307 West Naples Street	Two-story Prairie-style wood shingle and clapboard residence with four- square massing.	Village of Wayland	Steuben	Not NRHP-Eligible Resource (EDR Recommended)	Concur
21	N/A	205 West Naples Street	Two-story New Traditional-style brick residence with a full width, double height entry porch.	Village of Wayland	Steuben	Not NRHP-Eligible Resource (EDR Recommended)	Concur
22	N/A	112 West Naples Street	Two-story Craftsman-style wood clapboard residence with side-gable roof and gable dormer.	Village of Wayland	Steuben	NRHP-Eligible Resource (EDR Recommended)	Do Not Concur- NOT NRE
23	10156.000092	100 West Naples Street	Two-story Queen Anne-style clapboard residence with spindlework detailing and shingled gables.	Village of Wayland	Steuben	NRHP-Eligible Resource (EDR Recommended)	Concur
24	N/A	6 Scott Street	Two-story Queen Anne-style clapboard residence with hipped roof and shingled cross-gables.	Village of Wayland	Steuben	Not NRHP-Eligible Resource (EDR Recommended)	Concur
25	10156.000175	19 South Main Street	Two-story, three-bay, vernacular clapboard residence with craftsman-style porch.	Village of Wayland	Steuben	Not NRHP-Eligible Resource (EDR Recommended)	Concur
26	N/A	9 North Main Street	Two-story, five-bay, Italianate-style brick commercial block with glazed storefront.	Village of Wayland	Steuben	NRHP-Eligible Resource (EDR Recommended)	Do Not Concur- NOT NRE
27	N/A	12 North Main Street	Two-story, three-bay, Italianate-style brick commercial block with ornate comice circa 1896.	Village of Wayland	Steuben	Not NRHP-Eligible Resource (EDR Recommended)	Concur
28	10156.000128	8 East Naples Street	Two-story, three-bay, Italianate-style brick commercial block with two-story wing.	Village of Wayland	Steuben	Not NRHP-Eligible Resource (EDR Recommended)	Concur
29	N/A	303 North Main Street	Two-and-a-half-story Dutch Colonial Revival-style shingle residence with front facing gambrel.	Village of Wayland	Steuben	Not NRHP-Eligible Resource (EDR Recommended)	Concur
30	N/A	West side of State Route 15	Seven-acre cemetery with an estimated 2000 headstones circa 1838 (Wayland Village Cemetery).	Village of Wayland	Steuben	NRHP-Eligible Resource (EDR Recommended)	Concur
31	10156.000174	18 East Avenue	Two-story vernacular residence with gable-front roof, full width porch and four-square plan.	Village of Wayland	Steuben	Not NRHP-Eligible Resource (EDR Recommended)	Concur
32	10156.000019	-7 North Lackawanna Street	One-story brick convenience store with metal roof.	Village of Wayland	Steuben	Not NRHP-Eligible Resource (EDR Recommended)	Concur

33	10156.000020	9-11 North Lackawanna Street	Two-story vernacular residence with gable-front-and-wing massing and enclosed porch.	Village of Wayland	Steuben	Not NRHP-Eligible Resource (EDR Recommended)	Concur
34	10156.000021	17 North Lackawanna Street	Two-story vernacular residence with side-gable roof, hall-and-parlor massing, and addition.	Village of Wayland	Steuben	Not NRHP-Eligible Resource (EDR Recommended)	Concur
35	10156.000009	100 North Lackawanna Street	Two-and-a-half story Shingle-style residence with tower and bracketed, flared eaves.	Village of Wayland	Steuben	NRHP-Eligible Resource (EDR Recommended)	Concur
36	10156.000022	101 North Lackawanna Street	Two-story vernacular residence with vinyl siding and side-gable massing.	Village of Wayland	Steuben	Not NRHP-Eligible Resource (EDR Recommended)	Concur
37	10156.000010	102 North Lackawanna Street	Two-story Queen Anne-style residence with vinyl siding and shingled tower.	Village of Wayland	Steuben	Not NRHP-Eligible Resource (EDR Recommended)	Concur
38	10156.000023	103 North Lackawanna Street	Two-story Victorian-style residence with vinyl siding, side-gable massing, and central front-gable.	Village of Wayland	Steuben	Not NRHP-Eligible Resource (EDR Recommended)	Concur
39	10156.000024	105 North Lackawanna Street	Two-story vernacular residence with asbestos siding, and gable-front-and-wing massing.	Village of Wayland	Steuben	Not NRHP-Eligible Resource (EDR Recommended)	Concur
40	10156.000011	106 North Lackawanna Street	Two-story Queen Anne-style residence with hipped roof, full width porch and round shingled tower.	Village of Wayland	Steuben	Not NRHP-Eligible Resource (EDR Recommended)	Concur
41	10156.000025	107 North Lackawanna Street	Two-story vernacular residence with gable-front-and-wing massing and enclosed porch.	Village of Wayland	Steuben	Not NRHP-Eligible Resource (EDR Recommended)	Concur
42	10156.000012	110 North Lackawanna Street	Two-story Colonial Revival-style residence with vinyl siding and a Palladian window.	Village of Wayland	Steuben	Not NRHP-Eligible Resource (EDR Recommended)	Concur
43	10156.000026	111 North Lackawanna Street	Two-story Italianate-style residence with asbestos siding, eave brackets and porch addition.	Village of Wayland	Steuben	Not NRHP-Eligible Resource (EDR Recommended)	Concur
44	10156.000013	112 North Lackawanna Street	Two-story Queen Anne-style residence with cross-gable roof and spindle-work detailing at porch.	Village of Wayland	Steuben	Not NRHP-Eligible Resource (EDR Recommended)	Concur
45	10156.000014	202 North Lackawanna Street	Two-story vernacular residence with vinyl siding and center gable circa 1875.	Village of Wayland	Steuben	Not NRHP-Eligible Resource (EDR Recommended)	Concur
46	10156.000027	203 North Lackawanna Street	One-story Ranch-style residence with low-pitched cross-gable roof and recessed entry.	Village of Wayland	Steuben	Not NRHP-Eligible Resource (EDR Recommended)	Concur
47	10156.000018	204 North Lackawanna Street	Two-story Colonial Revival-style residence with hipped roof and covered entrance.	Village of Wayland	Steuben	Not NRHP-Eligible Resource (EDR Recommended)	Concur
48	10156.000092	205 North Lackawanna Street	Two-story vernacular residence with front-gable-and-wing massing, and metal shed roof at porch.	Village of Wayland	Steuben	Not NRHP-Eligible Resource (EDR Recommended)	Concur
49	10156.000015	208 North Lackawanna Street	Two-story vernacular residence with front-gable-and-wing massing, asbestos siding and entry porch.	Village of Wayland	Steuben	Not NRHP-Eligible Resource (EDR Recommended)	Concur
		0000	associating and only porom				

50	10156.000028	6 South Lackawanna Street	Two-story vernacular residence with front-gable-and-wing massing, asbestos siding and gable window.	Village of Wayland	Steuben	Not NRHP-Eligible Resource (EDR Recommended)	Concur
51	10156.000029	8 South Lackawanna Street	Two-story vernacular residence with vinyl siding, center gable and enclosed porch.	Village of Wayland	Steuben	Not NRHP-Eligible Resource (EDR Recommended)	Concur
52	10156.000030	12 South Lackawanna Street	Two-story Greek Revival-style residence, highly modified, with gambrel-roofed barn.	Village of Wayland	Steuben	Not NRHP-Eligible Resource (EDR Recommended)	Concur
53	10156.000031	14 South Lackawanna Street	Two-story, three-bay, vernacular residence with vinyl siding and enclosed entrance vestibule.	Village of Wayland		Not NRHP-Eligible (EDR Recommended)	Concur
54	10156.000060	15 South Lackawanna Street	Former two-story Italianate-style residence, no longer extant.	Village of Wayland	Steuben	Resource No Longer Extant	Concur
55	10156.000032	16 South Lackawanna Street	Two-story vernacular residence with single-story addition and carriage house.	Village of Wayland	Steuben	Not NRHP-Eligible Resource (EDR Recommended)	Concur
56	10156.000061	17 South Lackawanna Street	One-and-a-half-story Craftsman-style residence with centered shed dormer and enclosed porch.	Village of Wayland	Steuben	Not NRHP-Eligible Resource (EDR Recommended)	Concur
57	10156.000033	18 South Lackawanna Street	Two-story vernacular residence with cross-gable roof, and heavily modified wraparound porch.	Village of Wayland	Steuben	Not NRHP-Eligible Resource (EDR Recommended)	Concur
58	10156.000062	19 South Lackawanna Street	Two-story Gothic- and Colonial Revival-style residence with hipped roof and enclosed porch addition.	Village of Wayland	Steuben	Not NRHP-Eligible Resource (EDR Recommended)	Concur
59	10156.000063	101 South	Lackawanna Street Gothic Revival- style stone church with corner bell tower circa 1917 (Saint Paul's Church).	Village of Wayland	Steuben	NRHP-Eligible Resource (EDR Recommended)	Do Not Concur- NOT NRE
60	10156.000064	103 South Lackawanna Street	Two-story, three-bay, vernacular residence with side-gable massing, covered porch and center gable.	Village of Wayland	Steuben	Not NRHP-Eligible Resource (EDR Recommended)	Concur
61	10156.000065	105 South Lackawanna Street	Two-story vernacular residence with vinyl siding, multiple additions and enclosed porch.	Village of Wayland	Steuben	Not NRHP-Eligible Resource (EDR Recommended)	Concur
62	10156.000066	107 South Lackawanna Street	Two-story vernacular residence with vinyl siding, front-gable and wraparound porch.	Village of Wayland	Steuben	Not NRHP-Eligible Resource (EDR Recommended)	Concur
63	10156.000005	109 South Lackawanna Street	Two-story Queen Anne-style residence with cutaway bay, cross-gable massing and carriage house.	Village of Wayland	Steuben	Not NRHP-Eligible Resource (EDR Recommended)	Concur
64	10156.000035	110 South Lackawana Street	Two-story Italianate-style residence with hipped roof, bracketed eaves and full width porch.	Village of Wayland	Steuben	NRHP-Eligible Resource (EDR Recommended)	Do Not Concur- NOT NRE
65	10156.000036	112 South Lackawanna Street	One-and-a-half-story Craftsman-style residence with central gable dormer and full width porch.	Village of Wayland	Steuben	Not NRHP-Eligible Resource (EDR Recommended)	Concur
66	10156.000006	113 South Lackawanna Street	Two-story Victorian-style residence with shingled gable end, tripartite window and wraparound porch.	Village of Wayland	Steuben	Not NRHP-Eligible Resource (EDR Recommended)	Concur

07	40450 000007	4440 "		100		N. (MDUD EF 31)	
67	10156.000037	114 South Lackawanna Street	One-story vernacular residence with vinyl siding, central front-gable and shed roof addition.	Village of Wayland	Steuben	Not NRHP-Eligible Resource (EDR Recommended)	Concur
68	10156.000067	117 South Lackawanna Street	Two-story Colonial Revival-style residence with hipped roof, wall dormers and enclosed porches.	Village of Wayland	Steuben	Not NRHP-Eligible Resource (EDR Recommended)	Concur
69	N/A	6 Mill Street	Two-story Queen Anne-style residence with cross-gable roof, gable shingles and wraparound porch.	Village of Wayland	Steuben	Not NRHP-Eligible Resource (EDR Recommended)	Concur
70	10156.000086	9 Mill Street	Two-story vernacular residence with vinyl siding, cross-gable roof and porch addition.	Village of Wayland	Steuben	Not NRHP-Eligible Resource (EDR Recommended)	Concur
71	10156.000039	200 South Lackawanna Street	Two-story, three-bay vernacular residence with hipped roof and side porch.	Village of Wayland	Steuben	Not NRHP-Eligible Resource (EDR Recommended)	Concur
72	10165.000068	203 South Lackawanna Street	Two-story vernacular residence with aluminum siding, cross-gable massing and enclosed porch.	Village of Wayland	Steuben	Not NRHP-Eligible Resource (EDR Recommended)	Concur
73	10156.000040	204 South Lackawanna Street	Two-story vernacular residence with vinyl siding, cross-gable massing and wraparound porch.	Village of Wayland	Steuben	Not NRHP-Eligible Resource (EDR Recommended)	Concur
74	10156.000069	205 South Lackawanna Street	Two-story vernacular residence with decorative gable shingles and crossgable massing.	Village of Wayland	Steuben	Not NRHP-Eligible Resource (EDR Recommended)	Concur
75	10156.000041	206 South Lackawanna Street	Two-story, two-bay, vernacular residence with vinyl siding, hipped roof and entrance porch.	Village of Wayland	Steuben	Not NRHP-Eligible Resource (EDR Recommended)	Concur
76	10156.000070	207 South Lackawanna Street	Two-story vernacular residence with vinyl siding, gable-front-and-wing massing and wall dormer.	Village of Wayland	Steuben	Not NRHP-Eligible Resource (EDR Recommended)	Concur
77	10156.000042	08 South Lackawana Street	Two-story, three-bay, Colonial Revival-style residence with hipped roof and full width porch.	Village of Wayland	Steuben	Not NRHP-Eligible Resource (EDR Recommended)	Concur
78	10156.000071	209 South Lackawanna Street	Two-story Victorian-style residence with shingled gable ends, large brick chimney and addition.	Village of Wayland	Steuben	Not NRHP-Eligible Resource (EDR Recommended)	Concur
79	10156.000043	210 South Lackawanna Street	Two-story vernacular residence with vinyl siding, decorative gable shingles and cross-gable massing.	Village of Wayland	Steuben	Not NRHP-Eligible Resource (EDR Recommended)	Concur
80	10156.000072	211 South Lackawanna Street	Two-story vernacular residence with vinyl siding, cross-gable massing and decorative brick chimney.	Village of Wayland	Steuben	Not NRHP-Eligible Resource (EDR Recommended)	Concur
81	10156.000044	212 South Lackawanna Street	Two-story Colonial Revival-style residence with hipped roof and narrow center wall gables.	Village of Wayland	Steuben	Not NRHP-Eligible Resource (EDR Recommended)	Concur
82	10156.000073	213 South Lackawanna Street	Two-story Colonial Revival-style residence with hipped-roof-and-wing massing and porch.	Village of Wayland	Steuben	Not NRHP-Eligible Resource (EDR Recommended)	Concur
83	10156.000045	214 South Lackawanna Street	Two-story vernacular residence with vinyl siding, gable-front-and-wing massing and wraparound porch.	Village of Wayland	Steuben	Not NRHP-Eligible Resource (EDR Recommended)	Concur

84	10156.000074	215 South Lackawanna Street	Two-story, three-bay, Colonial Revival-style residence with hipped roof and porch.	Village of Wayland	Steuben	Not NRHP-Eligible Resource (EDR Recommended)	Concur
85	10156.000046	216 South Lackawanna Street	Two-story, two-bay, Colonial Revival- style residence with hipped roof, hipped dormer and porch.	Village of Wayland	Steuben	Not NRHP-Eligible Resource (EDR Recommended)	Concur
86	10156.000007	218 South Lackawanna Street	Two-story vernacular residence with vinyl siding, gable-front-and-wing massing and porch.	Village of Wayland	Steuben	Not NRHP-Eligible Resource (EDR Recommended)	Concur
87	10156.000075	217 South Lackawanna Street	Two-story vernacular residence with aluminum siding, gable-front-and-wing massing and porch.	Village of Wayland	Steuben	Not NRHP-Eligible Resource (EDR Recommended)	Concur
88	10156.000047	220 South Lackawanna Street	One-story manufactured residence with enclosed porch addition.	Village of Wayland	Steuben	Not NRHP-Eligible Resource (EDR Recommended)	Concur
89	10156.000076	221 South Lackawanna Street	Two-story Colonial Revival-style residence with hipped roof, hipped dormer and enclosed porch.	Village of Wayland	Steuben	Not NRHP-Eligible Resource (EDR Recommended)	Concur
90	10156.000048	222 South Lackawanna Street	Two-story Queen Anne-style, cross- gable residence with spindlework at wraparound porch.	Village of Wayland	Steuben	Not NRHP-Eligible Resource (EDR Recommended)	Concur
91	10156.000049	300 South Lackawanna Street	One-and-a-half-story Craftsman-style residence with shingled gable dormer and full width porch.	Village of Wayland	Steuben	Not NRHP-Eligible Resource (EDR Recommended)	Concur
92	10156.000077	301 South Lackawanna Street	Two-story vernacular residence with vinyl siding, cross-gable massing, porch and repurposed barn.	Village of Wayland	Steuben	Not NRHP-Eligible Resource (EDR Recommended)	Concur
93	N/A	302 South Lackawanna Street	One-and-a-half-story Craftsman-style residence with gable dormer and porch with sloped piers.	Village of Wayland	Steuben	Not NRHP-Eligible Resource (EDR Recommended)	Concur
94	10156.000078	305 South Lackawanna Street	Two-story New Traditional Classical Revival-style residence with gable-front-and-wing massing.	Village of Wayland	Steuben	Not NRHP-Eligible Resource (EDR Recommended)	Concur
95	10156.000051	308 South Lackawanna Street	Two-story Victorian-style residence with cross-gable massing and porches (former Motel Monroe).	Village of Wayland	Steuben	Not NRHP-Eligible Resource (EDR Recommended)	Concur
96	10156.000079	309 South Lackawanna Street	Two-story vernacular residence with aluminum siding, hipped roof and porch addition.	Village of Wayland	Steuben	Not NRHP-Eligible Resource (EDR Recommended)	Concur
97	10156.000052	312 South Lackawanna Street	Two-story Shingle-style residence with square plan, symmetrical cross-gables and enclosed porch.	Village of Wayland	Steuben	Not NRHP-Eligible Resource (EDR Recommended)	Concur
98	10156.000080	313 South Lackawanna Street	Two-story vernacular residence with partially enclosed porch and small center wall gables.	Village of Wayland	Steuben	Not NRHP-Eligible Resource (EDR Recommended)	Concur
99	10156.000081	317 South Lackawanna Street	Two-story, two-bay, Colonial Revival- style residence with hipped roof and four-square plan.	Village of Wayland	Steuben	Not NRHP-Eligible Resource (EDR Recommended)	Concur
100	10156.000054	318 South Lackawanna Street	Two-story vernacular residence with asbestos siding, decorative gable shingles and enclosed porch.	Village of Wayland	Steuben	Not NRHP-Eligible Resource (EDR Recommended)	Concur

101	10156.000082	319 South Lackawanna Street	Two-and-a-half story, two-bay, vernacular residence with front-gable roof, and full-width porch.	Village of Wayland	Steuben	Not NRHP-Eligible Resource (EDR Recommended)	Concur
102	10156.000055	320 South Lackawanna Street	Two-story vernacular residence with front-gable-and wing massing, and enclosed porch.	Village of Wayland	Steuben	Not NRHP-Eligible Resource (EDR Recommended)	Concur
103	10156.000083	321 South Lackawanna Street	Two-story, two-bay, Colonial Revival- style residence with hipped roof and enclosed porch.	Village of Wayland	Steuben	Not NRHP-Eligible Resource (EDR Recommended)	Concur
104	10156.000056	322 South Lackawanna Street	Two-story vernacular residence with narrow gable-front massing and one-story wing addition.	Village of Wayland	Steuben	Not NRHP-Eligible Resource (EDR Recommended)	Concur
105	10156.000084	323 South Lackawanna Street	Two-story, two-bay, Colonial Revival- style residence with hipped roof, porch and additions.	Village of Wayland	Steuben	Not NRHP-Eligible Resource (EDR Recommended)	Concur
106	10156.000057	324 South Lackawanna Street	Two-story vernacular residence with narrow gable-front massing and wraparound enclosed porch.	Village of Wayland	Steuben	Not NRHP-Eligible Resource (EDR Recommended)	Concur
107	10156.000169	209 Lincoln Street	Two-story Gothic Revival-style residence with vinyl siding, rectangular plan and centered gable.	Village of Wayland	Steuben	Not NRHP-Eligible Resource (EDR Recommended)	Concur
108	10156.000173	100 Granger Road	One-and-a-half-story vernacular residence with front facing gable wing and roof extension over door.	Village of Wayland	Steuben	Not NRHP-Eligible Resource (EDR Recommended)	Concur
109	N/A	East side of County Route 37	One-quarter-acre cemetery with 2 headstones circa 1853 (Garnsey Family Cemetery).	Town of Cohocton	Steuben	NRHP-Eligible Resource (EDR Recommended)	Do Not Concur- NOT NRE
110	N/A	North side of State Route 21	One-quarter-acre cemetery with an estimated 30 headstones circa 1861 (Bowles Corners Cemetery).	Town of Cohocton	Steuben	NRHP-Eligible Resource (EDR Recommended)	Concur
111	N/A	3991 State Route 21	Two-story vernacular fieldstone residence with gable-front-and-wing massing and porch with shed roof.	Town of Cohocton	Steuben	NRHP-Eligible Resource (EDR Recommended)	Concur
112	07NR05717	11763 Rowe Road	Two-story Tudor Revival-style residence circa 1926 (Rowe House).	Town of Cohocton	Steuben	NRHP-Listed Resource	NR Listed
113	N/A	5 Main Street	Two-story vernacular residence with projecting center gable and end-wall brick chimney.	Hamlet of Atlanta	Steuben	NRHP-Eligible Resource (EDR Recommended)	Do Not Concur- NOT NRE
114	09NR06057	2 Main Street	Queen Anne-style brick church with bell tower (Presbyterian Church of Atlanta).	Hamlet of Atlanta	Steuben	NRHP-Listed Resource	NR Listed
115	N/A	59 East Main Street	Two-story Colonial Revival-style stone/clapboard residence with hipped roof & Neoclassical porch.	Hamlet of Atlanta	Steuben	NRHP-Eligible Resource (EDR Recommended)	Concur
116	N/A	38 University Avenue	Two-and-a-half-story Stick-style clapboard residence with decorative gable trusses and tower.	Hamlet of Atlanta	Steuben	NRHP-Eligible Resource (EDR Recommended)	Concur
117	10109.000002	25 University Avenue	One-story Ranch-style residence (previously surveyed, no longer extant).	Hamlet of North Cohocton	Steuben	Not NRHP-Eligible Resource (EDR Recommended)	Concur

110	1 1/4	N (1 1 1		I 11 1 1 1 1 1 1 1 1 1 1 1 1 1 1 1 1 1		NDUD EI: "I	
118	N/A	North side of State Route 21	Three-quarter-acre cemetery with an estimated 150 headstones circa 1819-84 (Old Clearview Cemetery).	Hamlet of North Cohocton	Steuben	NRHP-Eligible Resource (EDR Recommended)	Concur
119	N/A	South side of State Route 21	Eight-acre cemetery with an estimated 3300 headstones circa 1891 (Clearview Cemetery).	Hamlet of North Cohocton	Steuben	NRHP-Eligible Resource (EDR Recommended)	Concur
120	N/A	11 State Route 21	Two-story Italianate-style residence with hooded gable window and decorative porch supports.	Hamlet of North Cohocton	Steuben	NRHP-Eligible Resource (EDR Recommended)	Concur
121	N/A	2 University Avenue	Two-and-a-half-story Second Empire- style commercial block (Olde Country Store).	Hamlet of North Cohocton	Steuben	NRHP-Eligible Resource (EDR Recommended)	Do Not Concur- NOT NRE
122	N/A	6 University Avenue	Two-story Gothic-style residence with tall narrow windows and flared gable ends.	Hamlet of North Cohocton	Steuben Recommended)	Not NRHP-Eligible Resource (EDR	Concur
123	N/A	7 University Avenue	Two-story Victorian-style brick residence with decorative gable woodwork and jigsaw trim porch railing.	Hamlet of North Cohocton	Steuben	NRHP-Eligible Resource (EDR	Concur
124	10149.000003	7 Maple Avenue	One-story manufactured residence (previously surveyed Carbrey Building no longer extant).	Hamlet of North Cohocton	Steuben	Resource No Longer Extant	Concur
125	10109.000043	11190 Dutch Hill Road	Two-story Saltbox-style residence with asbestos-siding and replacement porch circa 1830.	Town of Cohocton	Steuben	Not NRHP-Eligible Resource (EDR Recommended)	Concur
126	N/A	11190 State Route 371	Two-story, five-bay Georgian-style clapboard saltbox residence with cornice dentils and 6/6 windows.	Town of Cohocton	Steuben	NRHP-Eligible Resource (EDR Recommended)	Concur
127	10109.000044	11086 State Route 371	Two-story heavily modified Greek Revival-style residence and farm buildings, circa 1849.	Town of Cohocton	Steuben	Not NRHP-Eligible Resource (EDR Recommended)	Concur
128	N/A	10926 State Route 371	One-and-a-half-story New Traditional Craftsman-style residence with vinyl siding and porch.	Town of Cohocton	Steuben	Not NRHP-Eligible Resource (EDR Recommended)	Concur
129	N/A	10849 State Route 371	Former two-story frame house with two towers, no longer extant.	Town of Cohocton	Steuben	Resource No Longer Extant	Concur
130	10109.000018	10645 State Route 371	Two-story vernacular residence with reconstructed wraparound porch and farm buildings.	Town of Cohocton	Steuben	Not NRHP-Eligible Resource (EDR Recommended)	Concur
131	10109.000019	10433 State Route 371	Two-story Tudor Revival-style residence with half-timbered front-gable porch and Tudor-style garage.	Town of Cohocton	Steuben	NRHP-Eligible Resource (EDR Recommended)	Do Not Concur- NOT NRE
132	N/A	North side of Lent Hill Road	One-quarter-acre cemetery with an estimated 25 headstones circa 1818 (Lent Hill Cemetery).	Town of Cohocton	Steuben	NRHP-Eligible Resource (EDR Recommended)	Concur
133	N/A	North side of Warren Hill Road	One-quarter-acre cemetery with 5 headstones circa 1812 (Haight Cemetery).	Town of Cohocton	Steuben	NRHP-Eligible Resource (EDR Recommended)	Concur
134	N/A	West side of Davis Hollow Road	One-half-acre cemetery with an estimated 125 headstones circa 1884 (St. Paul's Lutheran Cemetery).	Town of Cohocton	Steuben	NRHP-Eligible Resource (EDR Recommended)	Concur

135	N/A	East side of Davis Hollow Road	One-quarter-acre cemetery with an estimated 30 headstones circa 1862 (Gaiss Cemetery).	Town of Cohocton	Steuben	NRHP-Eligible Resource (EDR Recommended)	Concur
136	N/A	97 Maple Avenue	Gothic Revival-style brick church with lancets and tower circa 1923 (St. Paul's Lutheran Church).	Village of Cohocton	Steuben	NRHP-Eligible Resource (EDR Recommended)	Concur
137	N/A	West side of South Dansville Road	One-and-a-half-acre cemetery with an estimated 530 headstones circa 1868 (Zion Lutheran Cemetery).	Village of Cohocton	Steuben	NRHP-Eligible Resource (EDR Recommended)	Concur
138	10149.000007	3 Shultz Street	Two-story Queen Anne-style clapboard residence with gable cutaway bays and full width porch.	Village of Cohocton	Steuben	Not NRHP-Eligible Resource (EDR Recommended)	Concur
139	10149.000021	70 Maple Avenue	Two-story vernacular residence with aluminum siding, enclosed porch and saltbox addition.	Village of Cohocton	Steuben	Not NRHP-Eligible Resource (EDR Recommended)	Concur
140	10149.000011	57 Maple Avenue	One-story board-and-batten railroad depot (former Cohocton Station).	Village of Cohocton	Steuben	NRHP-Eligible Resource (EDR Recommended)	Concur
141	N/A	58 Maple Avenue	Two-story Queen Anne-style brick residence with decorative gable woodwork and spindlework at porch.	Village of Cohocton	Steuben	NRHP-Eligible Resource (EDR Recommended)	Do Not Concur- NOT NRE
142	10149.000009	2 Church Street	Two-story Greek Revival-style clapboard residence with front-gable-and-wing massing.	Village of Cohocton	Steuben	Not NRHP-Eligible Resource (EDR Recommended)	Concur
143	10149.000010	5 Larrowe Street	Two-story vernacular residence with aluminum siding and gable-front-and-wing massing.	Village of Cohocton	Steuben	Not NRHP-Eligible Resource (EDR Recommended)	Concur
144	N/A	9 Larrowe Street	Two-and-a-half-story Colonial Revival-style residence with hipped roof and full width porch.	Village of Cohocton	Steuben	Not NRHP-Eligible Resource (EDR Recommended)	Concur
145	N/A	11 Church Street	Two-story Queen Anne-style residence with hipped roof, lower cross-gables and wraparound porch.	Village of Cohocton	Steuben	NRHP-Eligible Resource (EDR Recommended)	Concur
146	N/A	13 Church Street	Two-and-a-half-story Colonial Revival-style stucco residence with Mission-style porch.	Village of Cohocton	Steuben	NRHP-Eligible Resource (EDR Recommended)	Do Not Concur- NOT NRE
147	10149.000014	30 Park Avenue	Two-story Art Deco-style brick school building circa 1934 (Wayland Cohocton Central School).	Village of Cohocton	Steuben	NRHP-Eligible Resource (EDR Recommended)	Concur
148	N/A	35 Maple Avenue	Mission-style church with tile roof and bell towers circa 1918 (Holy Family Catholic Church).	Village of Cohocton	Steuben	NRHP-Eligible Resource (EDR Recommended)	Concur
149	N/A	31 Maple Avenue	Two-and-a-half-story Colonial Revival-style residence with gable dormers and entry porch.	Village of Cohocton	Steuben	NRHP-Eligible Resource (EDR Recommended)	Do Not Concur- NOT NRE
150	N/A	29 Maple Avenue	Two-story vernacular residence with gable-front-and-wing massing and wraparound porch.	Village of Cohocton	Steuben	Not NRHP-Eligible Resource (EDR Recommended)	Concur
151	10149.000012	3 Wheeler Street	Two-story cross-gable clapboard residence with decorative end gable woodwork.	Village of Cohocton	Steuben	Not NRHP-Eligible Resource (EDR Recommended)	Concur

152	N/A	14 Maple Avenue	Two-story, three-bay Italianate-style brick commercial block (Cohocton Historical Society).	Village of Cohocton	Steuben	NRHP-Eligible Resource (EDR Recommended)	Do Not Concur- NOT NRE
						,	
153	10149.000019	4 - 8 Maple Avenue	Two-story Italianate commercial block with arched windows and stylized comice (Cohocton Library).	Village of Cohocton	Steuben	Not NRHP-Eligible Resource (EDR Recommended)	Concur
154	10149.000013	6 Rosencrans Street	Two-story Greek Revival-style clapboard residence with gable-front-and-wing massing.	Village of Cohocton	Steuben	NRHP-Eligible Resource (EDR Recommended)	Concur
155	90NR03084	15 South Main Street	Larrowe House, an Italianate high- style residence circa 1856 (Cohocton Town and Village Hall).	Village of Cohocton	Steuben	NRHP-Listed Resource	NR Listed
156	N/A	16 South Main Street	Two-story Queen Anne high-style residence with cupola and Eastlake porch details.	Village of Cohocton	Steuben	NRHP-Eligible Resource (EDR Recommended)	Concur
157	N/A	10 South Main Street	Two-story Greek Revival- and Italianate- style residence with hipped block and cupola.	Village of Cohocton	Steuben	NRHP-Eligible Resource (EDR Recommended)	Concur
158	N/A	South Main Street	Six-acre cemetery with an estimated 2400 headstones circa 1802 (Mapleview Cemetery).	Village of Cohocton	Steuben	NRHP-Eligible Resource (EDR Recommended)	Concur
159	N/A	20 North Main Street	Two-story Queen Anne-style residence with square tower and gable-end shingles and vergeboards.	Village of Cohocton	Steuben	NRHP-Eligible Resource (EDR Recommended)	Concur
160	N/A	8 Warner Avenue	One-and-a-half-story Gothic Revival- style residence with pointed arch window in a centered gable.	Village of Cohocton	Steuben	Not NRHP-Eligible Resource (EDR Recommended)	Concur
161	N/A	Corner of Hill Street and County Route 35	One-acre cemetery with an estimated 615 headstones circa 1838 (Old St. Pius Cemetery).	Town of Cohocton	Steuben	NRHP-Eligible Resource (EDR Recommended)	Concur
162	N/A	46-48 Mill Street	Vacant industrial mill complex circa 1948 (former Birkett Mills).	Village of Cohocton	Steuben	NRHP-Eligible Resource (EDR Recommended)	Concur
163	N/A	West side of State Route 415	One-acre cemetery with an estimated 30 headstones circa 1859 (Larrowe Cemetery).	Village of Cohocton	Steuben	NRHP-Eligible Resource (EDR Recommended)	Concur
164	N/A	9980 State Route 415	Two-story, five-bay Pre-Railroad era clapboard home with wing addition circa 1811 (Davis House)	Town of Cohocton	Steuben	NRHP-Eligible Resource (EDR Recommended)	Concur
165	N/A	4079 Wentworth Road	Two-story brick Italianate-style residence with 20th century addition and farm outbuildings.	Town of Cohocton	Steuben	Not NRHP-Eligible Resource (EDR Recommended)	Concur
166	N/A	West side of Pinchen Road	One-quarter-acre cemetery with an estimated 18 headstones circa 1811 (Windom Hill Cemetery).	Town of Fremont	Steuben	NRHP-Eligible Resource (EDR Recommended)	Concur
167	N/A	North side of Canfield Road	One-half-acre cemetery with an estimated 295 headstones circa 1821 (Haskinsville Cemetery).	Town of Fremont	Steuben	NRHP-Eligible Resource (EDR Recommended)	Concur
168	N/A	North side of County Route 54	One-acre-cemetery with an estimated 95 headstones circa 1821 (Old Dutch Street [Conderman] Cemetery).	Town of Fremont	Steuben	NRHP-Eligible Resource (EDR Recommended)	Concur

169	N/A	South side of County Route 54	One-quarter-acre cemetery with an estimated 30 headstones circa 1817 (Baldwin Cemetery).	Town of Fremont	Steuben	NRHP-Eligible Resource (EDR Recommended)	Concur
170	N/A	East Side of Cream Hill Road	Two-acre cemetery with an estimated 750 headstones circa 1839 (Fremont Center Cemetery).	Town of Fremont	Steuben	NRHP-Eligible Resource (EDR Recommended)	Concur
171	N/A	North side of County Route 70A	One-quarter-acre cemetery with an estimated 40 headstones circa 1808 (Big Creek Cemetery).	Town of Fremont	Steuben	NRHP-Eligible Resource (EDR Recommended)	Concur
172	N/A	2714 County Route 70A	Gable front church with pressed stone, wood shingles and tower (Sovereign Grace Baptist Church).	Town of Fremont	Steuben	NRHP-Eligible Resource (EDR Recommended)	Concur
173	N/A	7532 Russell Road	Two-story Queen Anne-style clapboard residence with tower and porches.	Town of Fremont	Steuben	Not NRHP-Eligible Resource (EDR Recommended)	Concur
174	10113.000003	2311 County Route 70A	Two-story modern vernacular "L" shaped residence with attached garage.	Town of Fremont	Steuben	Not NRHP-Eligible Resource (EDR Recommended)	Concur
175	10113.000004	2014 County Route 70A	One-story vernacular residence undergoing second floor addition.	Town of Fremont	Steuben	Not NRHP-Eligible Resource (EDR Recommended)	Concur
176	10113.000006	7696 Ricks Road	Two-story vinyl sided residence with broad gable roof and square plan.	Town of Fremont	Steuben	Not NRHP-Eligible Resource (EDR Recommended)	Concur
177	N/A	East side of Ricks Road	One-quarter-acre cemetery with an estimated 50 headstones circa 1844 (Amos White Cemetery).	Town of Fremont	Steuben	NRHP-Eligible Resource (EDR Recommended)	Concur
178	10113.000005	1917 County Route 70A	Two-story clapboard vernacular residence with replacement picture windows and side-gable roof.	Town of Fremont	Steuben	Not NRHP-Eligible Resource (EDR Recommended)	Concur
179	N/A	Dennis Road dead end (private)	One-tenth of an acre cemetery (Harding Hill Cemetery, not publicly accessible).	Town of Fremont	Steuben	NRHP Eligibility Unknown	Concur
180	N/A	East side of State Route 21	Four-acre cemetery with an estimated 2200 headstones circa 1919 (St. Mary's Cemetery).	Town of Fremont	Steuben	NRHP-Eligible Resource (EDR Recommended)	Concur
181	10147.000013	8008 State Route 36	Two-story, five-bay, Georgian and Federal-style clapboard residence circa 1805 (Hurlbut House).	Village of Arkport	Steuben	NRHP-Eligible Resource (EDR Recommended)	Concur
182	N/A	922 Jones Road	Two-story vemacular farmhouse with two sheds and three bams circa 1920 (Jones Farm).	Town of Hornellsville	Steuben	NRHP-Eligible Resource (EDR Recommended)	Concur
183	N/A	North side of Bald Hill Road (Robertson Cemetery)	Six-acre cemetery with an estimated 444 headstones circa 1883 (Robertson Cemetery).	City of Hornell	Steuben	NRHP-Eligible Resource (EDR Recommended)	Concur
184	N/A	South side of Bald Hill Road (Rural Cemetery)	Twenty-acre cemetery with an estimated 7950 headstones circa 1846 (Rural Cemetery).	City of Hornell	Steuben	NRHP-Eligible Resource (EDR Recommended)	Concur
185	N/A	North side of Old Almond Road (Hope Cemetery)	Nineteen-acre cemetery with an estimated 6043 headstones circa 1801 (Hope Cemetery).	City of Hornell	Steuben	NRHP-Eligible Resource (EDR Recommended)	Concur

186	N/A	West side of Main Street (Temple Beth- El Cemetery)	Two-acre cemetery with an estimated 129 headstones circa 1869 (Temple Beth-El Cemetery).	City of Hornell	Steuben	NRHP Eligibility Unknown	Concur
187	N/A	Northeast corner of Elm Street and Bald Hill Road	Two-acre pet cemetery circa 1907 (Hornell Area Humane Society Pet Cemetery)	City of Hornell	Steuben	NRHP-Eligible Resource (EDR Recommended)	Concur
188	N/A	1 Cemetery Road	Two-story Craftsman-style residence with clapboard and shingle cladding.	City of Hornell	Steuben	NRHP-Eligible Resource (EDR Recommended)	Do Not Concur- NOT NRE
189	N/A	East side of State Route 21(St. Ann's Cemetery)	Eight-acre cemetery with an estimated 3456 headstones circa 1855 (St. Ann's Cemetery).	City of Hornell	Steuben	NRHP-Eligible Resource (EDR Recommended)	Concur
190	N/A	137 Thacher Street	Two-and-a-half story Queen Anne- and Colonial Revival-style clapboard residence with gable shingles.	City of Hornell	Steuben	NRHP-Eligible Resource (EDR Recommended)	Do Not Concur- NOT NRE
191	10141.000840	129 Thacher Street	Two-story vernacular residence with wraparound porch and vinyl siding.	City of Hornell	Steuben	Not NRHP-Eligible Resource (EDR Recommended)	Concur
192	90NR02021	100 Seneca Street	Three-story Romanesque Revival- style masonry arsenal with tower circa 1893 (Hornell Armory).	City of Hornell	Steuben	NRHP-Listed Resource	NR Listed
193	90NR02020	64 Genesee Street	One-and-a-half-story Beaux Arts-style brick building circa 1911 (Hornell Public Library).	City of Hornell	Steuben	NRHP-Listed Resource	NR Listed
194	02NR04939	34 Main Street	Two-story Federal-style brick residence circa 1828, no longer extant (Adsit House).	City of Hornell	Steuben	Resource No Longer Extant	Concur
195	10141.000043	233 Canisteo Street	Former Merrill Silk Mill/Chapman Transmission/Wholesale Grocery, no longer extant.	City of Hornell	Steuben	Resource No Longer Extant	Concur
196	01NR01767	38 Broadway	Four-story Neoclassical-style brick commercial block circa 1910 (St. Ann's Federation Building).	City of Hornell	Steuben	NRHP-Listed Resource	NR Listed
197	15NR00119	12 Church Street	Single-story yellow brick synagogue circa 1946 (Temple Beth El).	City of Hornell	Steuben	NRHP-Listed Resource	NR Listed
198	10141.000818	8-10 Seneca Street	Single-story one-part commercial block with two plate glass storefronts and bracketed cornice.	City of Hornell	Steuben	NRHP-Eligible Resource (District)	Concur
199	10141.000820	14 Seneca Street	Two-story, two-part brick commercial block with glazed storefront and arched windows above.	City of Hornell	Steuben	NRHP-Eligible Resource (District)	Concur
200	10141.000421	16-20 Seneca Street	Three-story, two-part brick commercial block with glazed storefront and arched windows above.	City of Hornell	Steuben	NRHP-Eligible Resource (District)	Concur
201	10141.000823	22-30 Seneca Street	Three-story, two-part brick commercial block with glazed storefront and rectangular windows above.	City of Hornell	Steuben	Resource (District)	Concur
202	10141.000824	32 Seneca Street	Three-story, 11-bay brick commercial block with four storefronts (Seneca Street Station).	City of Hornell	Steuben	Resource (District)	Concur

203	10141.000825	40-42 Seneca Street	Three-story, seven-bay, Italianate- style brick commercial block with storefront and stone quoins.	City of Hornell	Steuben	NRHP-Eligible Resource (District)	Concur
204	10141.000826	44 Seneca Street	Three-story, two-part brick commercial block with storefront and paired rectangular windows above.	City of Hornell	Steuben	Resource (District)	Concur
205	97NR01248	50 Seneca Street	Single-story brick postal building in the Neo-Georgian style circa 1916 (Old Post Office).	City of Hornell	Steuben	NRHP-Listed Resource	NR Listed
206	10141.000891	37 Seneca Street	Three-story, two-part brick commercial block with arched windows and single story addition.	City of Hornell	Steuben	NRHP-Eligible Resource (District)	Concur
207	10141.000822	17-23 Seneca Street	Two-story, two-part Beaux Arts-style brick commercial block with chamfered corner circa 1921.	City of Hornell	Steuben	NRHP-Eligible Resource (District)	Concur
208	10141.000821	15 Seneca Street	One-story, masonry commercial block with concrete block storefront infill.	City of Hornell	Steuben	Not NRHP-Eligible Resource (EDR Recommended)	Concur
209	10141.000819	9 Seneca Street	Two-story Victorian-style brick commercial block with upper-story double-height bay windows.	City of Hornell	Steuben	NRHP-Eligible Resource (District)	Concur
210	10141.000017	82 Main Street	Two-story masonry temple-front bank with recessed entrance circa 1920 (Steuben Trust Co/City Hall).	City of Hornell	Steuben	NRHP-Eligible	Concur
211	10141.000020	84 Main Street	Three-story Beaux Arts- and Neoclassical-style commercial block circa 1895 (Hollands Bldg/City Hall).	City of Hornell	Steuben	NRHP-Eligible	Concur
212	10141.000021	94 Main Street	Three-story, four-bay brick commercial block with storefront, corbelled cornice, and window hoods.	City of Hornell	Steuben	NRHP-Eligible Resource (District)	Concur
213	10141.000022	96 Main Street	Three-story, three-bay brick commercial block with storefront, corbelled cornice, and window hoods.	City of Hornell	Steuben	NRHP-Eligible Resource (District)	Concur
214	10141.000024	98-100 Main Street	Two-story, seven-bay brick commercial block with two storefronts, corbelled cornice, and window hoods.	City of Hornell	Steuben	NRHP-Eligible Resource (District)	Concur
215	10141.000025	104 Main Street	Two-story, three-bay brick commercial block with corbelled cornice and square upper story windows.	City of Hornell	Steuben	NRHP-Eligible Resource (District)	Concur
216	10141.000026	106-112 Main Street	Three-story, nine-bay brick commercial block with corbelled cornice and pilasters.	City of Hornell	Steuben	NRHP-Eligible Resource (District)	Concur
217	10141.000028	118 Main Street	Four-story brick commercial block with upper story corrugated metal panels above two storefronts.	City of Hornell	Steuben	Not NRHP-Eligible Resource (EDR Recommended)	Concur
218	10141.000029	120-124 Main Street	Two-story, seven-bay brick commercial block with corrugated metal panels on the western half.	City of Hornell	Steuben	Not NRHP-Eligible Resource (EDR Recommended)	Concur
219	10141.000031	126 Main Street	Two-story Italianate-style brick commercial block with arched windows and bracketed cornice.	City of Hornell	Steuben	NRHP-Eligible Resource (District)	Concur
		Street 126 Main	commercial block with corrugated metal panels on the western half. Two-story Italianate-style brick commercial block with arched	·		Resource (EDR Recommended) NRHP-Eligible	

220	10141.000032	134 Main Street	Two-story, four-bay brick commercial block with two storefronts and corbelled comice.	City of Hornell	Steuben	NRHP-Eligible Resource (District)	Concur
221	10141.000041	136 Main Street	Three-story, three-bay brick commercial block with storefront, corbelled cornice and arched windows.	City of Hornell	Steuben	NRHP-Eligible Resource (District)	Concur
222	10141.000042	138 Main Street	Three-story, five-bay, square brick commercial block with flattened arch window hoods.	City of Hornell	Steuben	NRHP-Eligible Resource (District)	Concur
223	10141.000023	150 Main Street	Stone church with two square towers flanking a stained glass window (United Presbyterian Church).	City of Hornell	Steuben NRHP-Eligible	NRHP-Eligible Resource (District)	Concur
224	N/A	162 Main Street	Single-story commercial block with vertical wood siding and asphalt shingle roof.	City of Hornell	Steuben	Not NRHP-Eligible Resource (EDR Recommended)	Concur
225	10141.000812	166 Main Street	Two-story brick commercial block with replacement brick veneer and vinyl facade.	City of Hornell	Steuben	Not NRHP-Eligible (EDR Recommended)	Concur
226	10141.000533	174 Main Street	Two-story commercial block with cream colored brick and flat arched openings on first floor.	City of Hornell	Steuben	NRHP-Eligible Resource (District)	Concur
227	10141.000027	180 Main Street	Two-story commercial block with cream colored brick and second story rectangular windows.	City of Hornell	Steuben	NRHP-Eligible Resource (District)	Concur
228	10141.000030	188 Main Street	Three-story Victorian-style brick commercial block with double-height bay window.	City of Hornell	Steuben	NRHP-Eligible Resource (District)	Concur
229	10141.000040	190-196 Main Street	Two-story, eight-bay square commercial block with cream colored brick and square windows.	City of Hornell	Steuben	Not NRHP-Eligible (EDR Recommended)	Do Not Concur - (District- Contributing)
230	10141.000415	198 Main Street	Three-and-half story, Second Empire- style brick commercial block with mansard roof and dormers.	City of Hornell	Steuben	NRHP-Eligible Resource (District)	Concur
231	10141.000816	200 Main Street	Three-story brick commercial block with window shutters and decorative cornice.	City of Hornell	Steuben	Not NRHP-Eligible Resource (EDR Recommended)	Concur
232	10141.000817	204 Main Street	Three-and-a-half story brick commercial block with doors in the western bay, and a tripartite window.	City of Hornell	Steuben	Not NRHP-Eligible (EDR Recommended)	Concur
233	10141.000037	83-93 Main Street	Two-story, Art Deco-style, yellow brick commercial block with triangular plan (Landman Building).	City of Hornell	Steuben	NRHP-Eligible Resource (District)	Concur
234	10141.000036	95-99 Main Street	Three-story, Victorian-style brick commercial block with two double-height bay windows.	City of Hornell	Steuben	NRHP-Eligible Resource (District)	Concur
235	10141.000035	101 Main Street	Three-story, Italianate-style brick commercial building with quoins and bracketed tower.	City of Hornell	Steuben	Resource (District)	Concur
236	10141.000034	103 Main Street	Four-story commercial block with circa 1950 stucco panels and steel windows.	City of Hornell	Steuben	Not NRHP-Eligible (EDR Recommended)	Concur

237	10141.000046	117 Main Street	Three-story Chateauesque-style commercial block with elaborate brickwork and roof pinnacles.	City of Hornell	Steuben	NRHP-Eligible	Concur
238	N/A	South side of County Route 109	One-acre cemetery with an estimated 85 headstones circa 1845 (Nicholson Cemetery).	Town of Hornellsville	Steuben	NRHP-Eligible Resource (EDR Recommended)	Concur
239	N/A	South side Neils Creek Road at Pawling Road	One-quarter-acre cemetery with an estimated 30 headstones circa 1844 (Merrill [Parkhill] Cemetery).	Town of Cohocton	Steuben	NRHP-Eligible Resource (EDR Recommended)	Concur
240	N/A	South side of Brasted District Road	One-half-acre cemetery with an estimated 150 headstones circa 1826 (Allen Cemetery) .	Town of Howard	Steuben	NRHP-Eligible Resource (EDR Recommended)	Concur
241	N/A	3589 County Route 70A	Two-story Stick-style residence with cross-gable massing and decorative trusses in gable ends.	Town of Howard	Steuben	Not NRHP-Eligible Resource (EDR Recommended)	Concur
242	N/A	3597 County Route 70A	Two-story Victorian-style residence with gable-front-and-wing-massing and porch within the " C.	Town of Howard	Steuben	Not NRHP-Eligible Resource (EDR Recommended)	Concur
243	N/A	3607 County Route 70A	Two-story public hall building with vinyl siding circa 1911 (Howard Public Library).	Town of Howard	Steuben	Not NRHP-Eligible Resource (EDR Recommended)	Concur
244	N/A	3611 County Route 70A	Wood clapboard and shingle church with cross-gable massing and central tower (Howard Union Church).	Town of Howard	Steuben	NRHP-Eligible Resource (EDR Recommended)	Concur
245	N/A	7509 County Route 70A	One-story former brick school with arched entrance and decorative cast stone panels.	Town of Howard	Steuben	NRHP-Eligible Resource (EDR Recommended)	Concur
246	N/A	3615 County Route 70A	Two-story modem vernacular shingle residence with side-gable roof and barn.	Town of Howard	Steuben	Not NRHP-Eligible (EDR Recommended)	Concur
247	N/A	3617 Old Smith Pond Road	Two-story Italianate-style clapboard residence with cupola and porches (Baldwin House).	Town of Howard	Steuben	NRHP-Eligible Resource (EDR Recommended)	Concur
248	N/A	3619 Old Smith Pond Road	Three-story modern garage. (Two- story vernacular residence no longer extant).	Town of Howard	Steuben	Resource No Longer Extant	Concur
249	N/A	3720 Mill Road	Two-story vernacular cross-gable residence with engaged corner tower and wraparound porch.	Town of Howard	Steuben	Not NRHP-Eligible Resource (EDR Recommended)	Concur
250	N/A	3777 County Road 70A	Four-and-a-half-acre cemetery with an estimated 2200 headstones circa 1827 (Howard Cemetery).	Town of Howard	Steuben	NRHP-Eligible Resource (NYSOPRHP Determined)	Concur
251	N/A	7291 County Route 27	Two-and-a-half story Colonial Revival-style stone and clapboard residence with hipped roof and dormers.	Town of Howard	Steuben	Not NRHP-Eligible Resource (EDR Recommended)	Concur
252	N/A	7189 County Route 27	Two-story vernacular residence with vinyl siding, cross-gable massing and porch addition.	Town of Howard	Steuben	Not NRHP-Eligible Resource (EDR Recommended)	Concur
253	N/A	7201 Craig Road	Two-story, Victorian-style clapboard residence with projecting center gable and porch spindlework.	Town of Howard	Steuben	Not NRHP-Eligible Resource (EDR Recommended)	Concur

254	N/A	3929 Smith Pond Road	Two-story Victorian-style residence with gable-front-and-wing-massing and porch within the "L".	Town of Howard	Steuben	Not NRHP-Eligible Resource (EDR Recommended)	Do Not Concur - NRE
255	N/A	4144 Sharps Corner Road	Two-story, five-bay, Gothic Revival- style residence with sunburst window beneath center gable.	Town of Howard	Steuben	Not NRHP-Eligible Resource (EDR Recommended)	Concur
256	N/A	North side of Cross Road	One-acre cemetery with an estimated 350 headstones circa 1838 (Vale of Rest Cemetery).	Town of Avoca	Steuben	NRHP-Eligible Resource (EDR Recommended)	Concur
257	10102.000022	61057 State Route 415	Two-story Italianate-style brick residence with hipped roof and full width porch.	Town of Avoca	Steuben	Not NRHP-Eligible Resource (EDR Recommended)	Concur
258	N/A	61081 State Route 415	Two-story Greek Revival-style clapboard residence with side-gable-and-wing massing and porch.	Town of Avoca	Steuben	NRHP-Eligible Resource (EDR Recommended)	Concur
259	N/A	9077 Church Street	Two-story, four-bay, Italianate-style brick residence with shallow hipped roof and full length porch.	Town of Avoca	Steuben	NRHP-Eligible Resource (EDR Recommended)	Concur
260	N/A	East side of Church Street	One-quarter-acre cemetery with an estimated 115 headstones circa 1835 (Wallace Cemetery).	Town of Avoca	Steuben	NRHP-Eligible Resource (EDR Recommended)	Concur
261	N/A	61118 State Route 415	Two-story Victorian-style brick residence with double-height bay.	Town of Avoca	Steuben	Not NRHP-Eligible Resource (EDR Recommended)	Concur
262	N/A	61122 State Route 415	Two-story Italianate- and Colonial Revival-style brick residence with paired windows and porches.	Town of Avoca	Steuben	Not NRHP-Eligible Resource (EDR Recommended)	Concur
263	N/A	61126 State Route 415	Two-story, three-bay, Italianate-style brick residence with window pediments and entry porch.	Town of Avoca	Steuben	Not NRHP-Eligible Resource (EDR Recommended)	Concur
264	N/A	61140 State Route 415	Two-story Stick-style clapboard church with tower and attached lodgings (United Methodist Church).	Town of Avoca	Steuben	NRHP-Eligible Resource (EDR Recommended)	Concur
265	N/A	61157 State Route 415	Two-and-a-half-story Queen Anne- style clapboard residence with cutaway bay and triangular dormer.	Town of Avoca	Steuben	Not NRHP-Eligible Resource (EDR Recommended)	Concur



Photograph Information:

Date: May 10, 2017 Time: 4:07 PM

Weather Conditions: Partly Cloudy

View Location Information:

Location: Yocum Road, Town of Wayland

Direction of View: Southeast Camera Elevation: 1629 feet

Latitude/Longitude: 42.54212226° N, 77.56569449° W
Landscape Similarity Zone: Rural Uplands/Ridgeline
Viewer Type: Local Residents, Tourists/Recreational Users

Sensitive Site: Quad County Snowmobile Trail

Built Wind Farm Visible: No

Nearest Visible Proposed Turbine: 2.4 miles
Most Distant Visible Turbine: 3 miles

Camera Properties:

Camera Make/Model: Nikon D7100

Focal Length: 32mm

Camera Sensor Size: 23.5 mm

Project Information:

Model: Vestas V126

Hub Height: 292 feet (89 meters)

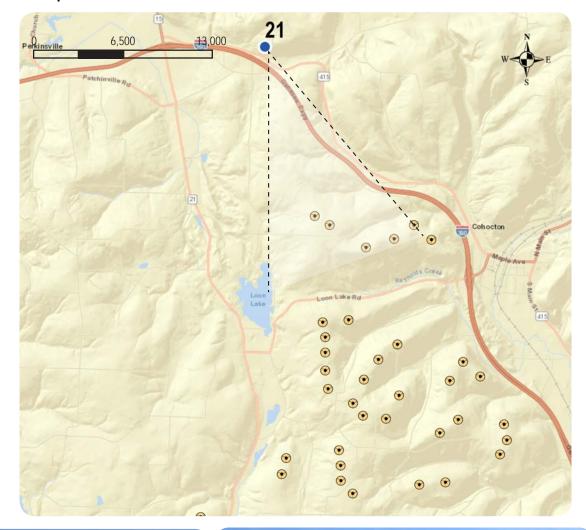
Rotor Diameter: 413 feet (125.8 meters)

Max. Height Above Ground Level:

499 feet (152 meters)

Number of Turbines in Project: 76 Turbines

Viewpoint Location



Viewpoint Context











Baron Winds Project

Towns of, Cohocton, Dansville, Fremont, Howard, and Wayland, Steuben County, New York

Viewpoint 21: Yocum Road

Sheet 1 of 39







Baron Winds Project
Towns of Cohocton, Dansville, Fremont, and Wayland, Steuben County, New York
Viewpoint 21: View Southeast from Yocum Road, Existing Conditions
Sheet 2 of 39





Baron Winds Project
Towns of Cohocton, Dansville, Fremont, and Wayland, Steuben County, New York
Viewpoint 21: View Southeast from Yocum Road, Simulation
Sheet 3 of 39

Photograph Information:

Date: December 19, 2016

Time: 3:41 PM

Weather Conditions: Partly Cloudy

View Location Information:

Location: County Route 46, Town of Fremont

Direction of View: East

Camera Elevation: 1949 feet

Latitude/Longitude: 42.42112707° N, 77.64527981° W Landscape Similarity Zone: Rural Uplands/Ridgeline

Viewer Type: Local Residents

Sensitive Site: None

Built Wind Project Visible: No

Nearest Visible Proposed Turbine: 2.2 miles

Most Distant Visible Turbine: 6.3 miles

Camera Properties:

Camera Make/Model: Nikon D3100

Focal Length: 35 mm

Camera Sensor Size: 23.1 mm

Project Information:

Model: Vestas V126

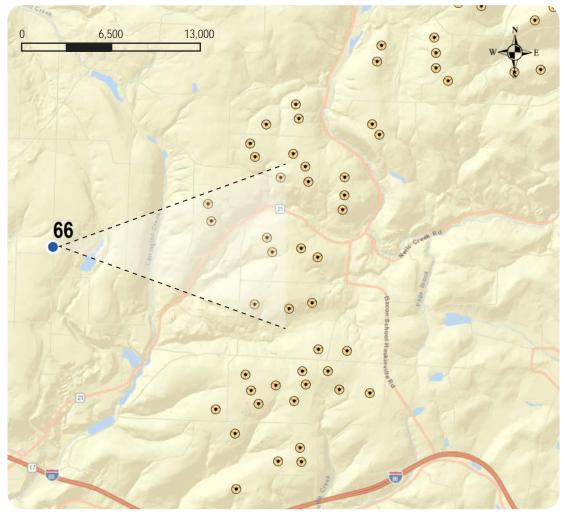
Hub Height: 292 feet (89 meters)
Rotor Diameter: 413 feet (125.8 meters)

Max. Height Above Ground Level:

499 feet (152 meters)

Number of Turbines in Project: 76 Turbines

Viewpoint Location



Viewpoint Context











Context Photo: View to the South

Towns of Avoca, Cohocton, Dansville, Fremont, Howard, and Wayland, Steuben County, New York

Viewpoint 66: County Route 46

Sheet 4 of 39

Baron Winds Project





Baron Winds Project
Towns of Cohocton, Dansville, Fremont, and Wayland, Steuben County, New York
Viewpoint 66: View East from County Route 46, Existing Conditions
Sheet 5 of 39





Baron Winds Project
Towns of Cohocton, Dansville, Fremont, and Wayland, Steuben County, New York
Viewpoint 66: View East from County Route 46, Simulation
Sheet 6 of 39

Photograph Information:

Date: December 20, 2016

Time: 11:58 AM

Weather Conditions: Partly Cloudy

View Location Information:

Location: County Route 54 at Jones Road, Town of Fremont

Direction of View: South-Southeast Camera Elevation: 2006 feet

Latitude/Longitude: 42.39953478° N, 77.57235969° W Landscape Similarity Zone: Rural Uplands/Ridgeline

Viewer Type: Local Residents

Sensitive Site: None

Built Wind Project Visible: Yes

Nearest Visible Proposed Turbine: 0.1 mile

Most Distant Visible Turbine: 1.4 miles

Camera Properties:

Camera Make/Model: Nikon D7100

Focal Length: 35 mm

Camera Sensor Size: 23.5 mm

Project Information:

Model: Vestas V126

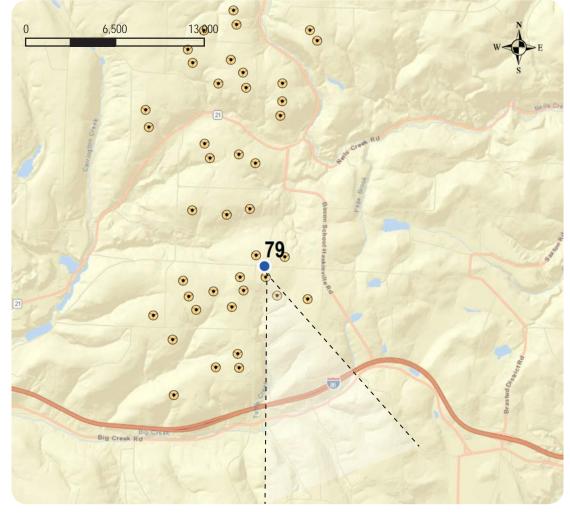
Hub Height: 292 feet (89 meters)
Rotor Diameter: 413 feet (125.8 meters)

Max. Height Above Ground Level:

499 feet (152 meters)

Number of Turbines in Project: 76 Turbines

Viewpoint Location



Viewpoint Context












Baron Winds Project

Towns of Avoca, Cohocton, Dansville, Fremont, Howard, and Wayland, Steuben County, New York

Viewpoint 79: County Route 54 at Jones Road

Sheet 7 of 39







Baron Winds Project
Towns of Cohocton, Dansville, Fremont, and Wayland, Steuben County, New York
Viewpoint 79: View South-Southeast from County Route 54 at Jones Road, Existing Conditions
Sheet 8 of 39





Baron Winds Project
Towns of Cohocton, Dansville, Fremont, and Wayland, Steuben County, New York
Viewpoint 79: View South-Southeast from County Route 54 at Jones Road, Simulation
Sheet 9 of 39

Photograph Information:

Date: December 20, 2016

Time: 10:53 AM

Weather Conditions: Cloudy

View Location Information:

Location: Finger Lake Trail at Cochrane Road, Town of Bath

Direction of View: Northwest Camera Elevation: 1625 feet

Latitude/Longitude: 42.34371401° N, 77.38660901° W Landscape Similarity Zone: Rural Uplands/Ridgeline Viewer Type: Local Residents, Tourists/Recreational Users

Sensitive Site: Finger Lakes Trail **Built Wind Project Visible: Yes**

Nearest Visible Proposed Turbine: 9.3 miles Most Distant Visible Turbine: 12.6 miles

Viewpoint Location



Project Information:

Camera Properties:

Focal Length: 35 mm

Model: Vestas V126

Hub Height: 292 feet (89 meters) Rotor Diameter: 413 feet (125.8 meters) Max. Height Above Ground Level:

499 feet (152 meters)

Number of Turbines in Project: 76 Turbines

Viewpoint Context











Baron Winds Project

Towns of Avoca, Cohocton, Dansville, Fremont, Howard, and Wayland, Steuben County, New York

Viewpoint 114: Finger Lake Trail at Cochrane Road

Sheet 10 of 39





O movement of the contract of

Baron Winds Project
Towns of Cohocton, Dansville, Fremont, and Wayland, Steuben County, New York
Viewpoint 114: View Northwest from Finger Lake Trail at Cochrane Road, Existing Conditions
Sheet 11 of 39





Baron Winds Project
Towns of Cohocton, Dansville, Fremont, and Wayland, Steuben County, New York
Viewpoint 114: View Northwest from Finger Lake Trail at Cochrane Road, Simulation
Sheet 12 of 39

Date: December 20, 2016

Photograph Information:

Time: 5:22 PM

Weather Conditions: Partly Cloudy

View Location Information:

Location: South Woods Road at Burt Hill Road, Town of

Howard

Direction of View: North-Northwest

Camera Elevation: 2123 feet

Latitude/Longitude: 42.33106601° N, 77.55845800° W

Landscape Similarity Zone: Rural Uplands/Ridgeline

Viewer Type: Local Residents

Sensitive Site: None

Built Wind Project Visible: Yes

Nearest Visible Proposed Turbine: 3.5 miles

Most Distant Visible Turbine: 11.9 miles

Camera Properties:

Camera Make/Model: Nikon D7100

Focal Length: 34 mm

Camera Sensor Size: 23.5 mm

Project Information:

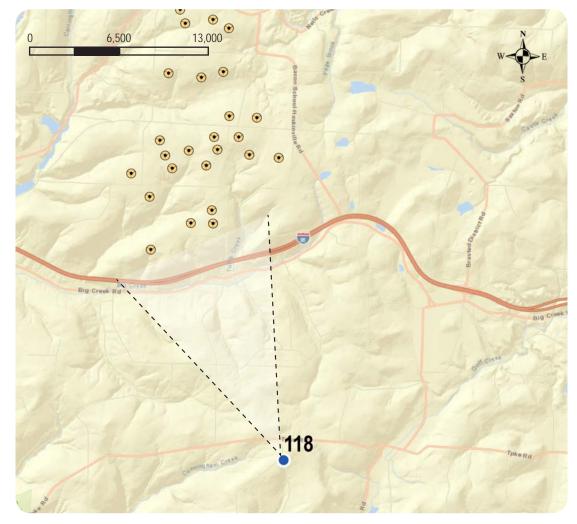
Model: Vestas V126

Hub Height: 292 feet (89 meters)
Rotor Diameter: 413 feet (125.8 meters)
Max. Height Above Ground Level:

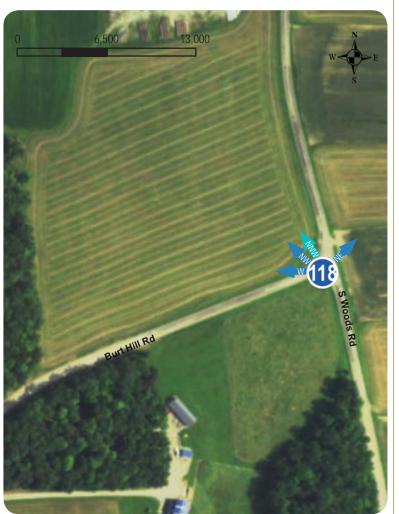
499 feet (152 meters)

Number of Turbines in Project: 76 Turbines

Viewpoint Location



Viewpoint Context











Baron Winds Project

Towns of Avoca, Cohocton, Dansville, Fremont, Howard, and Wayland, Steuben County, New York

Viewpoint 118: South Woods Road at Burt Hill Road

Sheet 13 of 39





Baron Winds Project
Towns of Cohocton, Dansville, Fremont, and Wayland, Steuben County, New York
Viewpoint 118: View North-Northwest from South Woods Road at Burt Hill Road, Existing Conditions
Sheet 14 of 39





Baron Winds Project
Towns of Cohocton, Dansville, Fremont, and Wayland, Steuben County, New York
Viewpoint 118: View North-Northwest from South Woods Road at Burt Hill Road, Simulation
Sheet 15 of 39

Photograph Information:

Date: May 10, 2017 Time: 2:30 PM

Weather Conditions: Partly Cloudy

View Location Information:

Location: Lent Hill Road at Eveland Road, Town of Cohocton

Direction of View: Southwest and West

Camera Elevation: 2071 feet

Latitude/Longitude: 42.52207674° N, 77.40469357° W Landscape Similarity Zone: Rural Uplands/Ridgeline

Viewer Type: Local Residents

Sensitive Site: None

Built Wind Project Visible: Yes

Nearest Visible Proposed Turbine: 5.8 miles

Most Distant Visible Turbine: 13.4 miles

Camera Properties:

Camera Make/Model: Nikon D7100

Focal Length: 34 mm

Camera Sensor Size: 23.5 mm

Project Information:

Model: Vestas V126

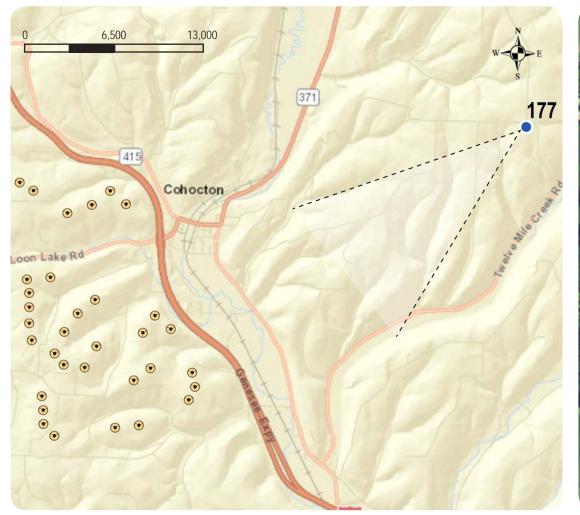
Hub Height: 292 feet (89 meters)
Rotor Diameter: 413 feet (125.8 meters)

Max. Height Above Ground Level:

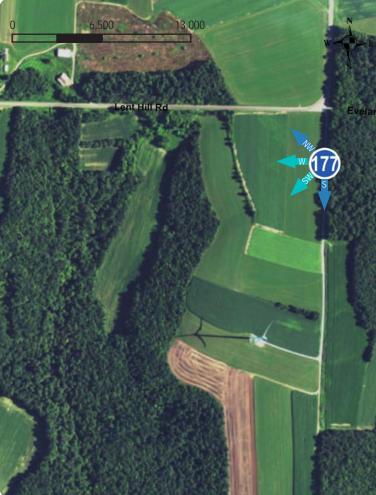
499 feet (152 meters)

Number of Turbines in Project: 76 Turbines

Viewpoint Location



Viewpoint Context











Baron Winds Project

Towns of Avoca, Cohocton, Dansville, Fremont, Howard, and Wayland, Steuben County, New York

Viewpoint 177: Lent Hill Road at Eveland Road

Sheet 16 of 39







Baron Winds Project
Towns of Cohocton, Dansville, Fremont, and Wayland, Steuben County, New York
Viewpoint 177: View Southwest and West from Lent Hill Road at Eveland Road, Existing Conditions
Sheet 17 of 39





Baron Winds Project
Towns of Cohocton, Dansville, Fremont, and Wayland, Steuben County, New York
Viewpoint 177: View Southwest and West from Lent Hill Road at Eveland Road, Simulation
Sheet 18 of 39

Photograph Information:

Date: May 10, 2017 **Time:** 5:40 PM

Weather Conditions: Partly Cloudy

View Location Information:

Location: Rex Road, Town of Cohocton

Direction of View: North-Northeast and Northeast

Camera Elevation: 2080 feet

Latitude/Longitude: 42.45517877° N, 77.54370050° W Landscape Similarity Zone: Rural Uplands/Ridgeline

Viewer Type: Local Residents

Sensitive Site: None

Built Wind Project Visible: Yes

Nearest Visible Proposed Turbine: 0.1 mile Most Distant Visible Turbine: 3.7 miles

Camera Properties:

Camera Make/Model: Nikon D7100

Focal Length: 32 mm

Camera Sensor Size: 23.5 mm

Project Information:

Model: Vestas V126

Hub Height: 292 feet (89 meters)

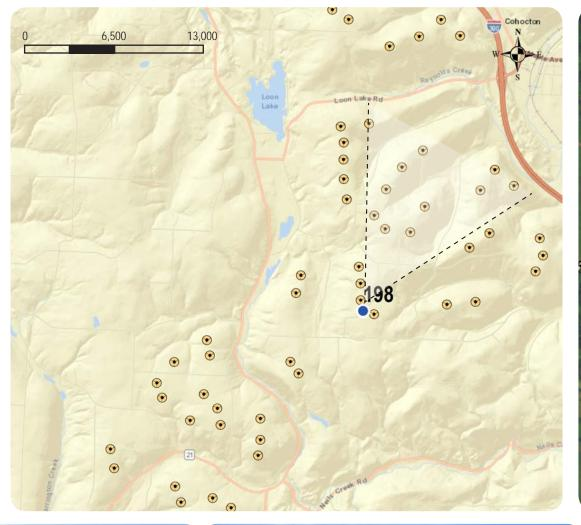
Rotor Diameter: 413 feet (125.8 meters)

Max. Height Above Ground Level:

499 feet (152 meters)

Number of Turbines in Project: 76 Turbines

Viewpoint Location



Viewpoint Context











Baron Winds Project

Towns of Avoca, Cohocton, Dansville, Fremont, Howard, and Wayland, Steuben County, New York

Viewpoint 198: Rex Road

Sheet 19 of 39







Baron Winds Project
Towns of Cohocton, Dansville, Fremont, and Wayland, Steuben County, New York
Viewpoint 198: View North-Northeast amd Northeast from Rex Road, Existing Conditions
Sheet 20 of 39





Baron Winds Project
Towns of Cohocton, Dansville, Fremont, and Wayland, Steuben County, New York
Viewpoint 198: View North-Northeast amd Northeast from Rex Road, Simulation
Sheet 21 of 39

Photograph Information:

Date: January 11, 2017 **Time:** 12:42 PM

Weather Conditions: Cloudy

View Location Information:

Location: State Route 371, Town of Cohocton

Direction of View: South-Southwest

Camera Elevation: 1342 feet

Latitude/Longitude: 42.54264026° N, 77.46124544° W

Landscape Similarity Zone: Rural Valley

Nearest Visible Proposed Turbine: 5 miles

Most Distant Visible Turbine: 7.3 miles

Viewer Type: Local Residents, Through-Travelers/

Commuters

Sensitive Site: SR 371

Built Wind Farm Visible: Yes

Camera Properties:

Camera Make/Model: Nikon D7100

Focal Length: 34mm

Camera Sensor Size: 23.5 mm

Project Information:

Model: Vestas V126

Hub Height: 292 feet (89 meters)

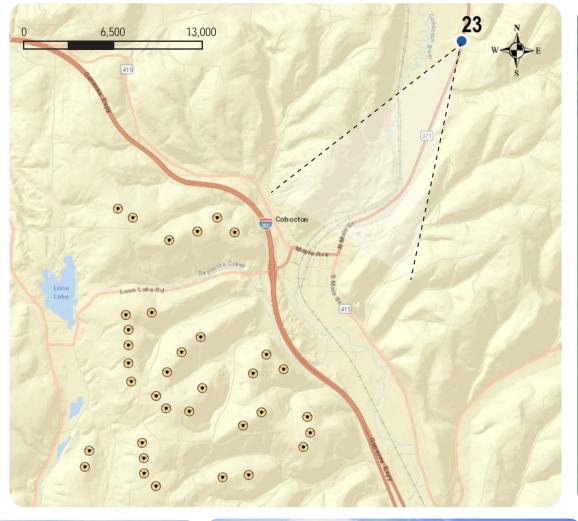
Rotor Diameter: 413 feet (125.8 meters)

Max. Height Above Ground Level:

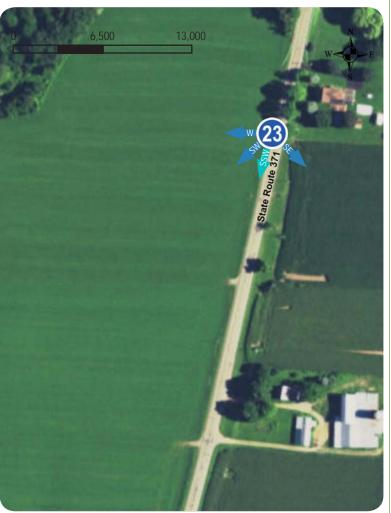
499 feet (152 meters)

Number of Turbines in Project: 76 Turbines

Viewpoint Location



Viewpoint Context











Baron Winds Project

Towns of Avoca, Cohocton, Dansville, Fremont, Howard, and Wayland, Steuben County, New York

Viewpoint 23: State Route 371

Sheet 22 of 39







Baron Winds Project
Towns of Cohocton, Dansville, Fremont, and Wayland, Steuben County, New York
Viewpoint 23: View South-Southwest from State Route 371, Existing Conditions
Sheet 23 of 39





Baron Winds Project
Towns of Cohocton, Dansville, Fremont, and Wayland, Steuben County, New York
Viewpoint 23: View South-Southwest from State Route 371, Simulation
Sheet 24 of 39

Photograph Information:

Date: January 11, 2017 **Time:** 12:52 PM

Weather Conditions: Cloudy

View Location Information:

Location: State Route 371, Town of Cohocton

Direction of View: Southwest Camera Elevation: 1304 feet

Latitude/Longitude: 42.51275325° N, 77.47678947° W

Landscape Similarity Zone: Rural Valley

Viewer Type: Local Residents, Tourists/Recreational Users

Sensitive Site: SR 371 and Cohocton River State-

Designated Fishing Access **Built Wind Farm Visible:** Yes

Nearest Visible Proposed Turbine: 2.8 miles Most Distant Visible Turbine: 4.95 miles

Camera Make/Model: Nikon D7100

Focal Length: 34mm

Camera Properties:

Camera Sensor Size: 23.5 mm

Project Information:

Model: Vestas V126

Hub Height: 292 feet (89 meters)

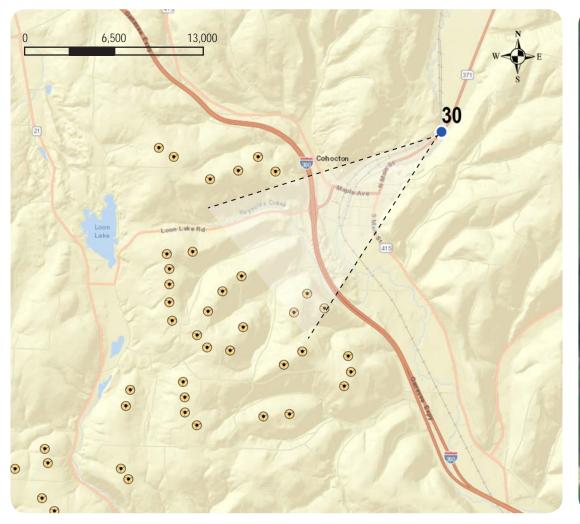
Rotor Diameter: 413 feet (125.8 meters)

Max. Height Above Ground Level:

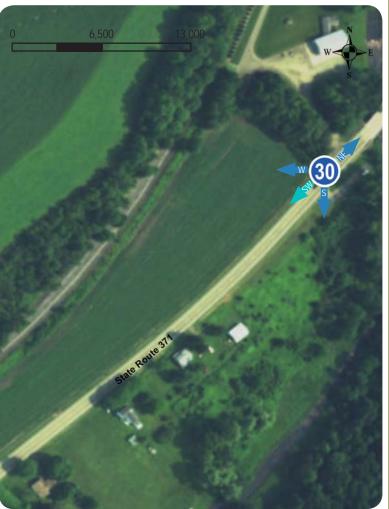
499 feet (152 meters)

Number of Turbines in Project: 76 Turbines

Viewpoint Location



Viewpoint Context











Baron Winds Project

Towns of Avoca, Cohocton, Dansville, Fremont, Howard, and Wayland, Steuben County, New York

Viewpoint 30: State Route 371

Sheet 25 of 39







Baron Winds Project
Towns of Cohocton, Dansville, Fremont, and Wayland, Steuben County, New York
Viewpoint 30: View Southwest from State Route 371, Existing Conditions
Sheet 26 of 39





Baron Winds Project
Towns of Cohocton, Dansville, Fremont, and Wayland, Steuben County, New York
Viewpoint 30: View Southwest from State Route 371, Simulation
Sheet 27 of 39

Photograph Information:

Date: December 20, 2016
Time: 1:42 PM

Weather Conditions: Partly Cloudy

View Location Information:

Location: State Route 415, Town of Cohocton

Direction of View: West-Northwest

Camera Elevation: 1284 feet

Latitude/Longitude: 42.48884225° N, 77.49006547° W Landscape Similarity Zone: Rural Valley/Transportation

Corridor

Viewer Type: Local Residents, Tourists/Recreational Users

Sensitive Site: SR 415
Built Wind Farm Visible: No

Nearest Visible Proposed Turbine: 1.9 miles Most Distant Visible Turbine: 3.5 miles

Camera Properties:

Camera Make/Model: Nikon D7100

Focal Length: 34mm

Camera Sensor Size: 23.5 mm

Project Information:

Model: Vestas V126

Hub Height: 292 feet (89 meters)

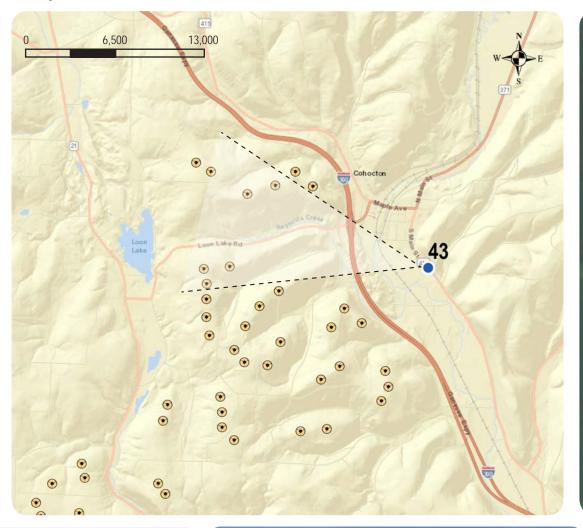
Rotor Diameter: 413 feet (125.8 meters)

Max. Height Above Ground Level:

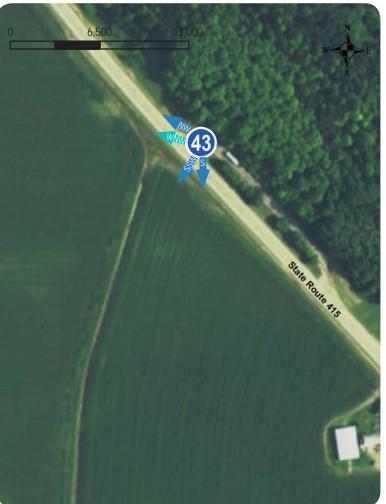
499 feet (152 meters)

Number of Turbines in Project: 76 Turbines

Viewpoint Location



Viewpoint Context











Baron Winds Project

Towns of Avoca, Cohocton, Dansville, Fremont, Howard, and Wayland, Steuben County, New York

Viewpoint 43: State Route 415 Pull off and Parking Area

Sheet 28 of 39







Baron Winds Project
Towns of Cohocton, Dansville, Fremont, and Wayland, Steuben County, New York
Viewpoint 43: View West-Northwest from State Route 415 Pull off and Parking Area, Existing Conditions
Sheet 29 of 39





Baron Winds Project
Towns of Cohocton, Dansville, Fremont, and Wayland, Steuben County, New York
Viewpoint 43: View West-Northwest from State Route 415 Pull off and Parking Area, Simulation
Sheet 30 of 39

Photograph Information:

Date: January 11, 2017 **Time:** 10:06 AM

Weather Conditions: Partly Cloudy

View Location Information:

Location: State Route 21 at South Church Road, Town of

Wayland

Direction of View: East

Camera Elevation: 1713 feet

Latitude/Longitude: 42.46483699° N, 77.56674102° W

Landscape Similarity Zone: Rural Valley

Viewer Type: Local Residents

Sensitive Site: SR 21

Built Wind Project Visible: No

Nearest Visible Proposed Turbine: 1.1 miles

Most Distant Visible Turbine: 2 miles

Viewpoint Location

Camera Properties:

Focal Length: 34 mm

Project Information:

Model: Vestas V126

Camera Make/Model: Nikon D7100

Camera Sensor Size: 23.5 mm

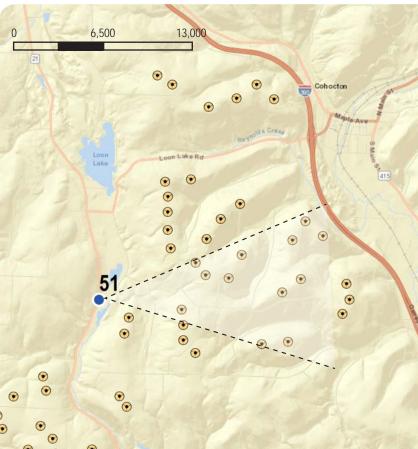
Hub Height: 292 feet (89 meters)

Max. Height Above Ground Level:

499 feet (152 meters)

Rotor Diameter: 413 feet (125.8 meters)

Number of Turbines in Project: 76 Turbines



Viewpoint Context











Context Photo: View to the South-Southeast

Baron Winds Project

Towns of Avoca, Cohocton, Dansville, Fremont, Howard, and Wayland, Steuben County, New York

Viewpoint 51: State Route 21 at South Church Road

Sheet 31 of 39







Baron Winds Project
Towns of Cohocton, Dansville, Fremont, and Wayland, Steuben County, New York
Viewpoint 51: View East from State Route 21 at South Church Road, Existing Conditions
Sheet 32 of 39





Baron Winds Project
Towns of Cohocton, Dansville, Fremont, and Wayland, Steuben County, New York
Viewpoint 51: View East from State Route 21 at South Church Road, Simulation
Sheet 33 of 39

Photograph Information:

Date: May 10, 2017 **Time:** 1:51 PM

Weather Conditions: Partly Cloudy

View Location Information:

Location: Wallace Back Road, Town of Avoca

Direction of View: West-Northwest

Camera Elevation: 1297 feet
Latitude/Longitude: 42.44393800° N, 77.45501300° W

Landscape Similarity Zone: Rural Valley

Viewer Type: Local Residents

Sensitive Site: None

Built Wind Project Visible: No

Nearest Visible Proposed Turbine: 2.8 miles
Most Distant Visible Turbine: 6.5 miles

Camera Make/Model: Nikon D7100

Focal Length: 32 mm

Camera Properties:

Camera Sensor Size: 23.5 mm

Project Information:

Model: Vestas V126

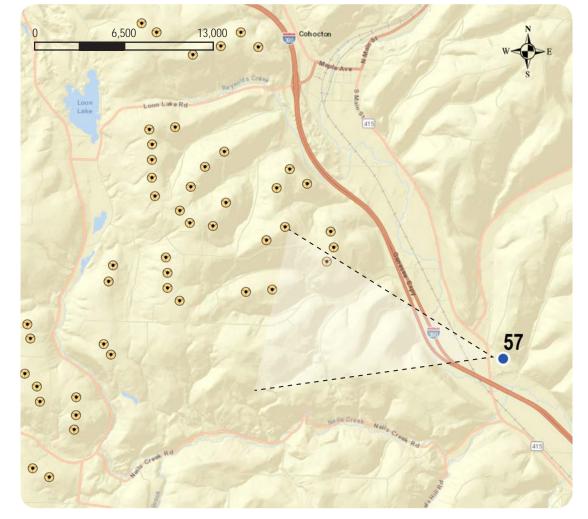
Hub Height: 292 feet (89 meters)
Rotor Diameter: 413 feet (125.8 meters)

Max. Height Above Ground Level:

499 feet (152 meters)

Number of Turbines in Project: 76 Turbines

Viewpoint Location



Viewpoint Context











context Photo: View to the North

Baron Winds Project

Towns of Avoca, Cohocton, Dansville, Fremont, Howard, and Wayland, Steuben County, New York

Viewpoint 57: Wallace Back Road

Sheet 34 of 39







Baron Winds Project
Towns of Cohocton, Dansville, Fremont, and Wayland, Steuben County, New York
Viewpoint 57: View West-Northwest from Wallace Back Road, Existing Conditions
Sheet 35 of 39





Baron Winds Project
Towns of Cohocton, Dansville, Fremont, and Wayland, Steuben County, New York
Viewpoint 57: View West-Northwest from Wallace Back Road, Simulation
Sheet 36 of 39

Photograph Information:

Date: December 20, 2016

Time: 11:00 AM

Weather Conditions: Mostly Cloudy

View Location Information:

Location: Queen-Anne Style Residence; Russell Road at

County Route 70A, Town of Fremont

Direction of View: North

Camera Elevation: 1510 feet

Latitude/Longitude: 42.36776937° N, 77.57556555° W

Landscape Similarity Zone: Rural Valley

Viewer Type: Local Residents

Sensitive Site: Two-story Queen Anne-style residence with

tower

Built Wind Project Visible: No

Nearest Visible Proposed Turbine: 0.8 mile

Most Distant Visible Turbine: 1 mile

Viewpoint Location

13,000

Camera Properties:

Camera Make/Model: Nikon D7100

Focal Length: 35 mm

Camera Sensor Size: 23.5 mm

Project Information:

Model: Vestas V126

Hub Height: 292 feet (89 meters)

Rotor Diameter: 413 feet (125.8 meters)

Max. Height Above Ground Level:

499 feet (152 meters)

Number of Turbines in Project: 76 Turbines

Viewpoint Context











Baron Winds Project

Towns of Avoca, Cohocton, Dansville, Fremont, Howard, and Wayland, Steuben County, New York

Viewpoint 92: Queen-Anne Style Residence; Russell Road at County Route 70A

Sheet 37 of 39







Baron Winds Project
Towns of Cohocton, Dansville, Fremont, and Wayland,





Baron Winds Project
Towns of Cohocton, Dansville, Fremont, and Wayland, Steuben County, New York
Viewpoint 92: View North from Queen-Anne Style Residence; Russell Road at County Route 70A, Simulation

Photograph Information:

Date: May 10, 2017 Time: 3:47 PM

Weather Conditions: Partly Cloudy

View Location Information:

Location: I-390 Scenic Overlook, Town of Cohocton

Direction of View: West-Northwest Camera Elevation: 1344 feet

Latitude/Longitude: 42.47594399° N, 77.49403101° W Landscape Similarity Zone: Transportation Corridor

Viewer Type: Through-Travelers/Commuters
Sensitive Site: I-390

Built Wind Project Visible: Yes

Nearest Visible Proposed Turbine: .7 miles

Most Distant Visible Turbine: 1.8 miles

Viewpoint Location

Camera Properties:

Focal Length: 34 mm

Project Information:

Model: Vestas V126

Camera Make/Model: Nikon D7100

Camera Sensor Size: 23.5 mm

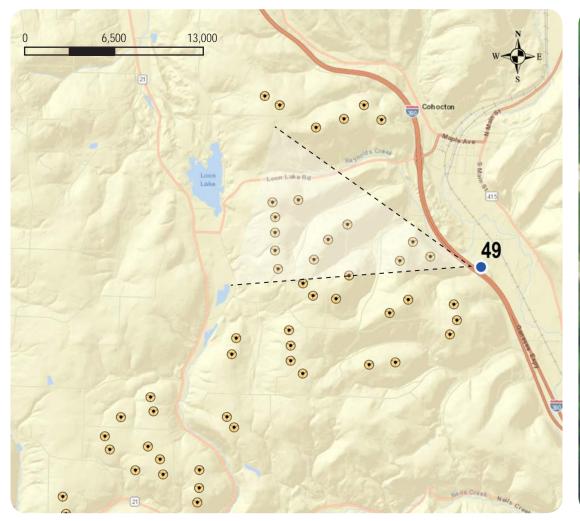
Hub Height: 292 feet (89 meters)

Max. Height Above Ground Level:

499 feet (152 meters)

Rotor Diameter: 413 feet (125.8 meters)

Number of Turbines in Project: 76 Turbines



Viewpoint Context












Baron Winds Project

Towns of Avoca, Cohocton, Dansville, Fremont, Howard, and Wayland, Steuben County, New York

Viewpoint 49: I-390 Scenic Overlook


Sheet 40 of 45







Baron Winds Project
Towns of Cohocton, Dansville, Fremont, and Wayland, Steuben County, New York
Viewpoint 49: View West-Northwest from I-390 Scenic Overlook, Existing Conditions
Sheet 41 of 45





Baron Winds Project
Towns of Cohocton, Dansville, Fremont, and Wayland, Steuben County, New York
Viewpoint 49: View West-Northwest from I-390 Scenic Overlook, Simulation
Sheet 42 of 45

Photograph Information:

Date: January 11, 2017 **Time:** 1:55 PM

Weather Conditions: Partly Cloudy

View Location Information:

Location: I-390 Overpass at Wentworth Road, Town of

Cohocton

Direction of View: Southwest and West

Camera Elevation: 1313 feet

Latitude/Longitude: 42.46164801° N, 77.48188800° W Landscape Similarity Zone: Transportation Corridor Viewer Type: Local Residents, Through-Travelers/

Commuters

Sensitive Site: I-390

Built Wind Project Visible: Yes

Nearest Visible Proposed Turbine: 1 mile Most Distant Visible Turbine: 1.1 miles

Camera Properties:

Camera Make/Model: Nikon D7100

Focal Length: 34 mm

Camera Sensor Size: 23.5 mm

Project Information:

Model: Vestas V126

Hub Height: 292 feet (89 meters)

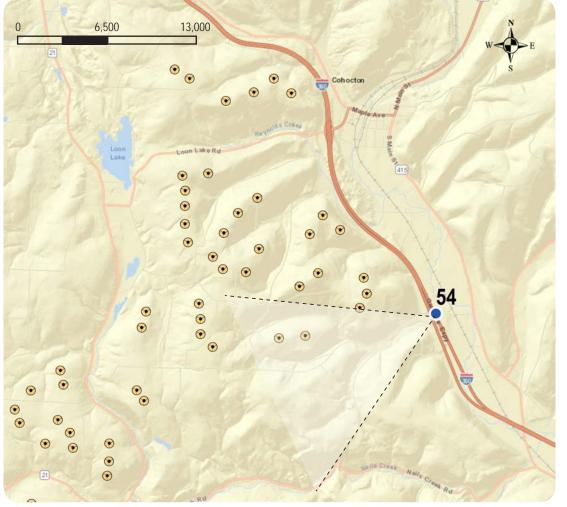
Rotor Diameter: 413 feet (125.8 meters)

Max. Height Above Ground Level:

499 feet (152 meters)

Number of Turbines in Project: 76 Turbines

Viewpoint Location



Viewpoint Context











Baron Winds Project

Towns of Avoca, Cohocton, Dansville, Fremont, Howard, and Wayland, Steuben County, New York

Viewpoint 54: I-390 Overpass at Wentworth Road

Sheet 43 of 45











Date: December 20, 2016

Photograph Information:

Time: 4:16 PM

Weather Conditions: Clear

View Location Information:

Location: I-86 Scenic Pull off and Parking Area, Town of

Hornellsville

Direction of View: Northeast **Camera Elevation:** 1372 feet

Latitude/Longitude: 42.34151217° N, 77.72479558° W Landscape Similarity Zone: Rural Uplands/Ridgeline and

Transportation Coordior

Viewer Type: Through-Travelers/Commuters

Sensitive Site: I-86 Scenic Overlook Built Wind Project Visible: No

Nearest Visible Proposed Turbine: 8.55 miles

Most Distant Visible Turbine: 12.2 miles

Camera Properties:

Camera Make/Model: Nikon D7100

Focal Length: 34 mm

Camera Sensor Size: 23.5 mm

Project Information:

Model: Vestas V126

Hub Height: 292 feet (89 meters)

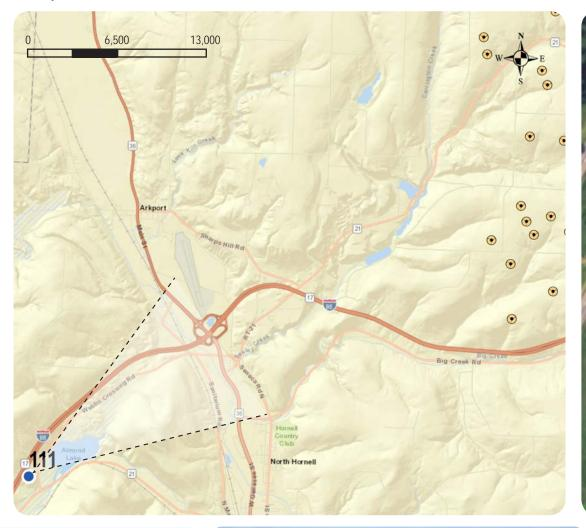
Rotor Diameter: 413 feet (125.8 meters)

Max. Height Above Ground Level:

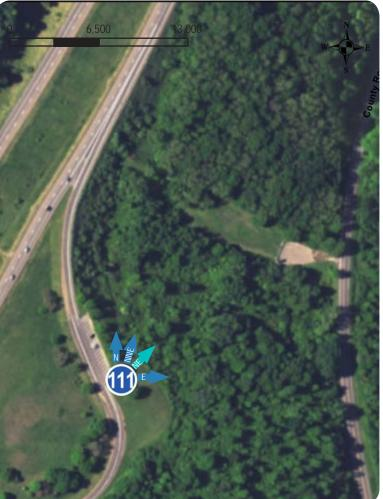
499 feet (152 meters)

Number of Turbines in Project: 76 Turbines

Viewpoint Location



Viewpoint Context











Baron Winds Project

Towns of Avoca, Cohocton, Dansville, Fremont, Howard, and Wayland, Steuben County, New York

Viewpoint 111: I-86 Scenic Pull off and Parking Area

Sheet 46 of 65







Baron Winds Project
Towns of Cohocton, Dansville, Fremont, and Wayland, Steuben County, New York
Viewpoint 111: View Northeast from I-86 Scenic Pull off and Parking Area, Existing Conditions
Sheet 47 of 65





Baron Winds Project
Towns of Cohocton, Dansville, Fremont, and Wayland, Steuben County, New York
Viewpoint 111: View Northeast from I-86 Scenic Pull off and Parking Area, Simulation
Sheet 48 of 65

Photograph Information:

Date: December 20, 2016 and May 10, 2017

Time: 12:29 PM and 1:02 PM
Weather Conditions: Partly Cloudy

View Location Information:

Location: Larrowe House; Village of Cohocton Clerk's Office,

Town of Cohocton

Direction of View: South-Southwest

Camera Elevation: 1308 feet

Latitude/Longitude: 42.49827524° N, 77.49467948° W

Landscape Similarity Zone: Village/Hamlet

Viewer Type: Local Residents, Tourists/Recreational Usersal

Sensitive Site: Larrowe House and Memorial Park

Built Wind Farm Visible: No

Nearest Visible Proposed Turbine: 1.5 miles Most Distant Visible Turbine: 2.9 miles

Camera Properties:

Camera Make/Model: Nikon D7100

Focal Length: 34mm

Camera Sensor Size: 23.5 mm

Project Information:

Model: Vestas V126

Hub Height: 292 feet (89 meters)

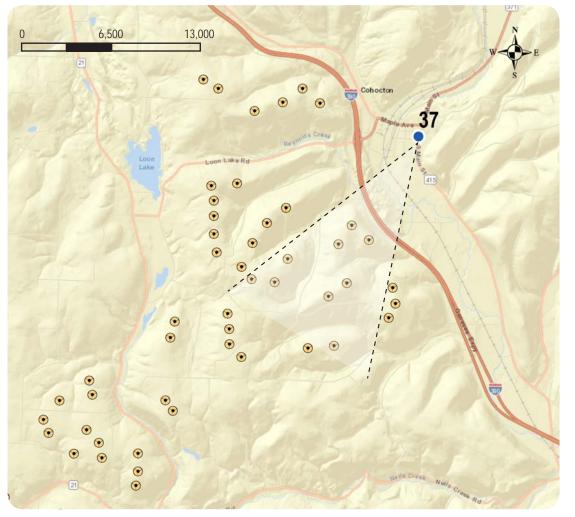
Rotor Diameter: 413 feet (125.8 meters)

Max. Height Above Ground Level:

499 feet (152 meters)

Number of Turbines in Project: 76 Turbines

Viewpoint Location



Viewpoint Context











Baron Winds Project

Towns of Avoca, Cohocton, Dansville, Fremont, Howard, and Wayland, Steuben County, New York

Viewpoint 37: Larrowe House; State Route 415

Sheet 49 of 65















Baron Winds Project
Towns of Cohocton, Dansville, Fremont, and Wayland, Steuben County, New York
Viewpoint 37: View South-Southwest from Larrowe House; Village of Cohocton Clerk's Office, Existing Conditions
Sheet 52 of 65





Baron Winds Project
Towns of Cohocton, Dansville, Fremont, and Wayland, Steuben County, New York
Viewpoint 37: View South-Southwest from Larrowe House; Village of Cohocton Clerk's Office, Simulation
Sheet 53 of 65

Photograph Information:

Date: March 23, 2017 Time: 1:19 PM

Weather Conditions: Clear

View Location Information:

Location: Ellsworth "Ozzie" Tripp Sports Compex, Cohocton

Elementary School, Town of Cohocton

Direction of View: South-Southwest and Southwest

Camera Elevation: 1301 feet

Latitude/Longitude: 42.49539374° N, 77.49870653° W

Landscape Similarity Zone: Village/Hamlet

Viewer Type: Local Residents, Tourists/Recreational Users Sensitive Site: Ellsworth "Ozzie" Tripp Sports Compex and

Cohocton Elementary School **Built Wind Project Visible:** Yes

Nearest Visible Proposed Turbine: 1.2 miles
Most Distant Visible Turbine: 2.7 miles

Camera Make/Model: Nikon D7100

Focal Length: 32 mm

Camera Properties:

Camera Sensor Size: 23.5 mm

Project Information:

Model: Vestas V126

Hub Height: 292 feet (89 meters)

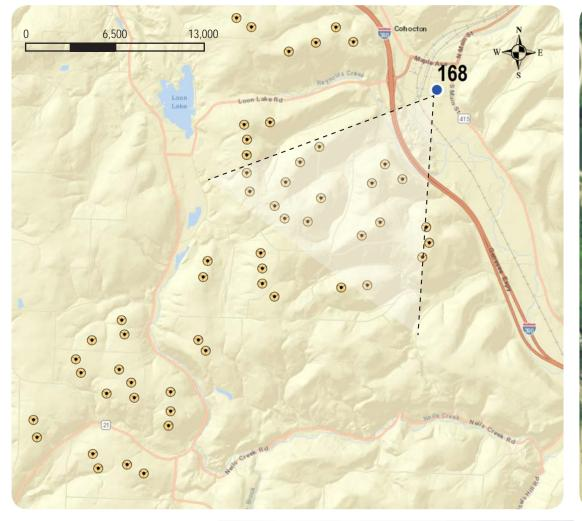
Rotor Diameter: 413 feet (125.8 meters)

Max. Height Above Ground Level:

499 feet (152 meters)

Number of Turbines in Project: 76 Turbines

Viewpoint Location



Viewpoint Context











Baron Winds Project

Towns of Avoca, Cohocton, Dansville, Fremont, Howard, and Wayland, Steuben County, New York

Viewpoint 168: Soccer Fields, Cohocton Elementary School

Sheet 54 of 65











Photograph Information:

Date: December 20, 2016
Time: 11:50 AM

Weather Conditions: Partly Cloudy

View Location Information:

Location: DEC Truck Trail in Canacadea State Forest, Town

of Hornellsville

Direction of View: Northeast **Camera Elevation:** 1910 feet

Latitude/Longitude: 42.33520801° N, 77.71106302° W

Landscape Similarity Zone: Forest Viewer Type: Tourists/Recreational Users Sensitive Site: Canacadea State Forest

Built Wind Project Visible: No

Nearest Visible Proposed Turbine: 6.6 miles

Most Distant Visible Turbine: 14.4 miles

Camera Properties:

Camera Make/Model: Nikon D7100

Focal Length: 34 mm

Camera Sensor Size: 23.5 mm

Project Information:

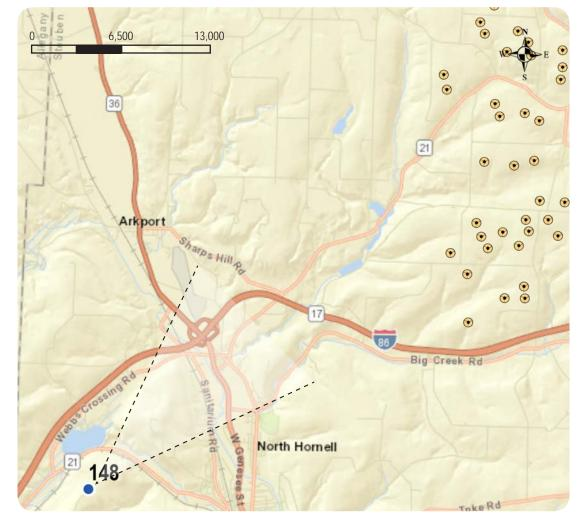
Model: Vestas V126

Hub Height: 292 feet (89 meters)
Rotor Diameter: 413 feet (125.8 meters)
Max. Height Above Ground Level:

499 feet (152 meters)

Number of Turbines in Project: 76 Turbines

Viewpoint Location



Viewpoint Context












Baron Winds Project

Towns of Avoca, Cohocton, Dansville, Fremont, Howard, and Wayland, Steuben County, New York

Viewpoint 148: Trail in Canacadea State Forest

Sheet 57 of 65







Towns of Cohocton, Dansville, Fremont, and Wayland, Steuben County, New



Www.edrdpc.com

Baron Winds Project
Towns of Cohocton, Dansville, Fremont, and Wayland, Steuben County, New York
Viewpoint 148: View Northeast from DEC Truck Trail in Canacadea State Forest, Simulation

Photograph Information:

Date: March 23, 2017 Time: 2:46 PM

Weather Conditions: Clear

View Location Information:

Location: Blank Hill Road at Canaseraga State Forest, Town

of Ossian

Direction of View: East

Camera Elevation: 1788 feet

Latitude/Longitude: 42.50439401° N, 77.77612799° W

Landscape Similarity Zone: Forest Viewer Type: Tourists/Recreational Users Sensitive Site: Canaseraga State Forest

Built Wind Project Visible: No

Nearest Visible Proposed Turbine: 12.2 miles

Most Distant Visible Turbine: 12.5 miles

Camera Properties:

Camera Make/Model: Nikon D7100

Focal Length: 32 mm

Camera Sensor Size: 23.5 mm

Project Information:

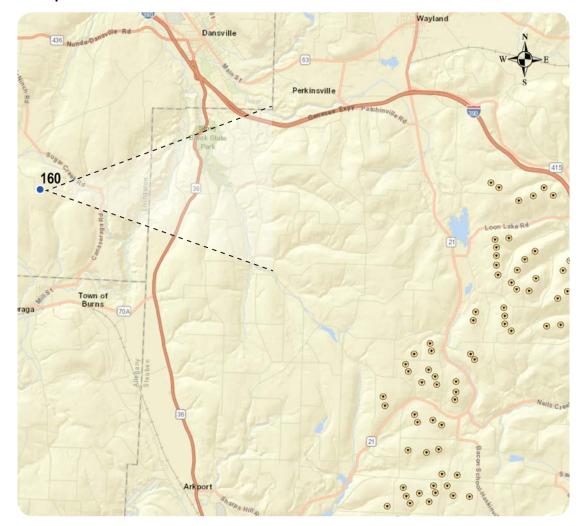
Model: Vestas V126

Hub Height: 292 feet (89 meters)
Rotor Diameter: 413 feet (125.8 meters)
Max. Height Above Ground Level:

499 feet (152 meters)

Number of Turbines in Project: 76 Turbines

Viewpoint Location



Viewpoint Context











Baron Winds Project

Towns of Avoca, Cohocton, Dansville, Fremont, Howard, and Wayland, Steuben County, New York

Viewpoint 160: Blank Hill Road at Canaseraga State Forest

Sheet 60 of 65









Baron Winds Project
Towns of Cohocton, Dansville, Fremont, and Wayland, Steuben County, New York
Viewpoint 160: View East from Blank Hill Road at Canaseraga State Forest, Simulation

Photograph Information:

Date: May 10, 2017 Time: 5:20 PM

Weather Conditions: Partly Cloudy

View Location Information:

Location: Laf A Lot Road, Town of Wayland

Direction of View: Southeast Camera Elevation: 1717 feet

Latitude/Longitude: 42.49606875° N, 77.57210150° W Landscape Similarity Zone: Open Water/Shoreline Viewer Type: Local Residents, Tourists/Recreational Users

Sensitive Site: Loon Lake Built Wind Project Visible: No

Nearest Visible Proposed Turbine: 1.2 miles Most Distant Visible Turbine: 2.9 miles

Camera Properties:

Camera Make/Model: Nikon D7100

Focal Length: 32 mm

Camera Sensor Size: 23.5 mm

Project Information:

Model: Vestas V126

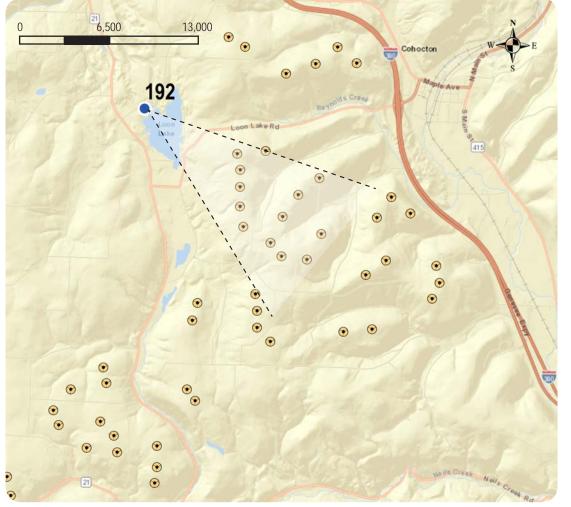
Hub Height: 292 feet (89 meters) Rotor Diameter: 413 feet (125.8 meters)

Max. Height Above Ground Level:

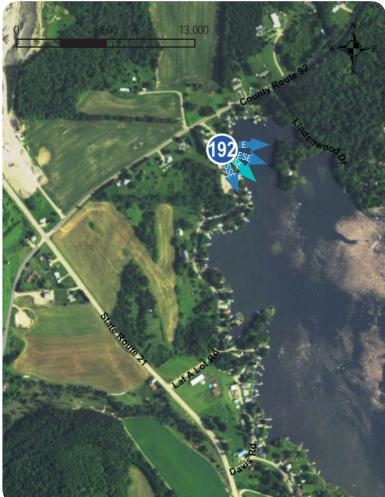
499 feet (152 meters)

Number of Turbines in Project: 76 Turbines

Viewpoint Location



Viewpoint Context











Simulation Photo: View to the Southeast

Context Photo: View to the South-Southeast

Baron Winds Project

Towns of Avoca, Cohocton, Dansville, Fremont, Howard, and Wayland, Steuben County, New York

Viewpoint 192: Laf A Lot Road

Sheet 63 of 65







Baron Winds Project
Towns of Cohocton, Dansville, Fremont, and Wayland, Steuben County, New York
Viewpoint 192: View Southeast from Laf A Lot Road, Existing Conditions
Sheet 64 of 65





Baron Winds Project
Towns of Cohocton, Dansville, Fremont, and Wayland, Steuben County, New York
Viewpoint 192: View Southeast from Laf A Lot Road, Simulation

Appendix C: Visual Simulations (Overhead Collection Line)



Figure 13: Visual Simulation of Proposed Overhead Collection Line Sheet 1 of 4

Proposed Collection Line Visual Simulation

View from Route 21 South, South of Derevees Road.

Location:

Town of Fremont Steuben County

Direction of View: North







Figure 13: Visual Simulation of Proposed Overhead Collection Line Sheet 2 of 4

Proposed Collection Line Visual Simulation

View from Route 21 South, South of Derevees Road.

Location: Town of Fremont Steuben County Direction of View: North







Figure 13: Visual Simulation of Proposed Overhead Collection Line Sheet 3 of 4

Proposed Collection Line Visual Simulation

View from Cohocton Loon Lake Road/County Route 121.

Location: Town of Cohocton Steuben County Direction of View: Northwest







Figure 13: Visual Simulation of Proposed Overhead Collection Line Sheet 4 of 4

Proposed Collection Line Visual Simulation

View from Cohocton Loon Lake Road/County Route 121.

Location: Town of Cohocton Steuben County Direction of View: Northwest



