

Location: View from Engelside House, McNair Road looking Southwest

Town: West Sparta

County: Livingston

Sensitive Site: Engleside



Location: View from State Route 15 looking South

Town: Springwater

County: Livingston

Sensitive Site: SR 15



Baron Winds Project Towns of Cohocton, Dansville, Fremont, and Wayland, Steuben County, New York Visual Fieldwork Photolog

Sheet 1 of 104





Location: View from Snowmobile

Trail at Pardee Hollow Road looking Southwest

Town: Cohocton

County: Steuben

Sensitive Site: Quad County Snowmobile Trail



### Viewpoint 4

# Location:

View from North of Rowe House; Pardee Hollow Road looking Southwest

Town: Cohocton

County: Steuben

## Baron Winds Project Towns of Cohocton, Dansville, Fremont, and Wayland, Steuben County, New York Visual Fieldwork Photolog



Sheet 2 of 104



Location: View from State Route 21 at Kurtz Road looking South

Town: Wayland

County: Steuben

Sensitive Site: SR 21



Location: View from Rowe House; County Line Road looking Southwest

Town: Cohocton

County: Steuben


Sensitive Site: Rowe House



Baron Winds Project Towns of Cohocton, Dansville, Fremont, and Wayland, Steuben County, New York Visual Fieldwork Photolog

Sheet 3 of 104





Location: View from Snyder Road looking Southwest

Town: Cohocton

County: Steuben

## Viewpoint 8

Location: View from Village of Wayland; at Intersection of Routes 15; 21 and 63 looking South

Town: Wayland

County: Steuben

Sensitive Site: Wayland

Baron Winds Project Towns of Cohocton, Dansville, Fremont, and Wayland, Steuben County, New York Visual Fieldwork Photolog Sheet 4 of 104





#### Location: View from State Route 21 looking Southwest

Town: Cohocton

County: Steuben

Sensitive Site: SR 21



# Location:

View from Snowmobile Trail at State Route 21 looking Southwest

Town: Cohocton

County: Steuben

Sensitive Site: SR 21



Baron Winds Project Towns of Cohocton, Dansville, Fremont, and Wayland, Steuben County, New York Visual Fieldwork Photolog



Sheet 5 of 104



Location: View from Wayland

Cohocton Central School District looking Southeast

Town: Wayland

County: Steuben

Sensitive Site: Wayland

Viewpoint 12

Location: View from State Route 21 at University Avenue looking Southwest

Town: Cohocton

County: Steuben

Sensitive Site: North Cohocton



Baron Winds Project Towns of Cohocton, Dansville, Fremont, and Wayland, Steuben County, New York Visual Fieldwork Photolog



Sheet 6 of 104



Location: View from State Route 63 at Buffalo Street looking Southeast

Town: Wayland

County: Steuben

Sensitive Site: SR 63



#### Viewpoint 14

Location: View from State Route 371 looking Southwest

Town: Cohocton

County: Steuben

Sensitive Site: SR 371

Baron Winds Project Towns of Cohocton, Dansville, Fremont, and Wayland, Steuben County, New York Visual Fieldwork Photolog

Sheet 7 of 104





Location: View from State Route 371 looking Southwest

Town: Cohocton

County: Steuben

Sensitive Site: SR 371



#### Viewpoint 16

Location: View from State Route 63 looking Southeast

Town: Wayland

County: Steuben

Sensitive Site: SR 63

Baron Winds Project Towns of Cohocton, Dansville, Fremont, and Wayland, Steuben County, New York Visual Fieldwork Photolog

Sheet 8 of 104





Location: View from Bidlack Road looking Southwest

Town: Cohocton

County: Steuben

Sensitive Site: Atlanta



# Location:

View from State Route 21; North of I-86 Overpass looking Southeast

Town: Wayland

County: Steuben

Sensitive Site: SR 15



Baron Winds Project Towns of Cohocton, Dansville, Fremont, and Wayland, Steuben County, New York Visual Fieldwork Photolog

Sheet 9 of 104





Location:

View from Patchinville Perkinsville Road looking Southeast

Town: Wayland

County: Steuben



#### Viewpoint 20

Location: View from State Route 415; North of I-390 looking Southeast

Town: Wayland

County: Steuben

Sensitive Site: SR 415

Baron Winds Project Towns of Cohocton, Dansville, Fremont, and Wayland, Steuben County, New York Visual Fieldwork Photolog Sheet 10 of 104





Viewpoint 21 Selected Viewpoint Location: View from Yocum Road looking Southeast

Town: Wayland

County: Steuben

Sensitive Site: Quad County Snowmobile Trail



# Location:

View from State Route 15 at I-390 Overpass looking Southeast

Town: Wayland

County: Steuben

Sensitive Site: I-390



Baron Winds Project Towns of Cohocton, Dansville, Fremont, and Wayland, Steuben County, New York Visual Fieldwork Photolog Sheet 11 of 104





Viewpoint 23 Selected Viewpoint Location: View from State Route 371 looking Southwest

Town: Cohocton

County: Steuben

Sensitive Site: SR 371



#### Viewpoint 24

Location: View from State Route 371 looking Southwest

Town: Cohocton

County: Steuben

Sensitive Site: SR 371

# Baron Winds Project Towns of Cohocton, Dansville, Fremont, and Wayland, Steuben County, New York Visual Fieldwork Photolog Sheet 12 of 104





Location: View from Sate Route 21 looking Southeast

Town: Wayland

County: Steuben

Sensitive Site: SR 21



Location: View from Stony Brook State Park; North Entrance looking East

Town: Dansville

County: Steuben

Sensitive Site: Stony Brook State Park



Baron Winds Project Towns of Cohocton, Dansville, Fremont, and Wayland, Steuben County, New York Visual Fieldwork Photolog Sheet 13 of 104





Location: View from I-390 Overpass at Warren Hill Road looking Southwest

Town: Cohocton

County: Steuben

Sensitive Site: I-390



#### Viewpoint 28

Location: View from Henry Drum Road looking Southeast

Town: Wayland

County: Steuben

Baron Winds Project Towns of Cohocton, Dansville, Fremont, and Wayland, Steuben County, New York Visual Fieldwork Photolog Sheet 14 of 104





Location: View from Stony Brook State Park; South Entrance looking Southeast

Town: Dansville

County: Steuben

Viewpoint 30 Selected Viewpoint Location: View from State Route 371 looking West-Southwest

Town: Cohocton

County: Steuben

Sensitive Site: SR 371 and Cohocton River Fishing Access



Baron Winds Project Towns of Cohocton, Dansville, Fremont, and Wayland, Steuben County, New York Visual Fieldwork Photolog Sheet 15 of 104





Location: View from State Route 415 looking Southwest

Town: Cohocton

County: Steuben

Sensitive Site: SR 415



#### Viewpoint 32

Location:

View from North Loon Lake Cemetery; Route 92 at Emo Road looking East-Northeast

Town: Wayland

County: Steuben

Sensitive Site: Quad County Snowmobile Trail

Baron Winds Project Towns of Cohocton, Dansville, Fremont, and Wayland, Steuben County, New York Visual Fieldwork Photolog Sheet 16 of 104





Location: View from St. Paul's Lutheran Church on State Route 415 looking West

Town: Cohocton

County: Steuben

Sensitive Site: Gothic Revival church (1923)



## Location: View from Village of Cohocton; State Route

371 at State Route 415 looking West

Town: Cohocton

County: Steuben


Sensitive Site: Cohocton



Baron Winds Project Towns of Cohocton, Dansville, Fremont, and Wayland, Steuben County, New York Visual Fieldwork Photolog



Sheet 17 of 104



Location: View from Route 35 looking Southwest

Town: Cohocton

County: Steuben

Sensitive Site: Cohocton



Viewpoint 36

Location: View from Country Route 121 at Jones Road looking Southwest

Town: Cohocton

County: Steuben

Sensitive Site: Cohocton

Baron Winds Project Towns of Cohocton, Dansville, Fremont, and Wayland, Steuben County, New York Visual Fieldwork Photolog Sheet 18 of 104





Viewpoint 37 Selected Viewpoint Location: View from Larrowe House; State Route 415 looking Southwest

Town: Cohocton

County: Steuben

Sensitive Site: Larrowe House and Memorial Park

Viewpoint 38

Location: View from Cohocton Elementary School Playground looking Southwest

Town: Cohocton

County: Steuben

Sensitive Site: Cohocton



Baron Winds Project Towns of Cohocton, Dansville, Fremont, and Wayland, Steuben County, New York Visual Fieldwork Photolog



Sheet 19 of 104



Location:

View from State Route 415 Exit Ramp at Country Route 121 looking Southwest

Town: Cohocton

County: Steuben



Location: View from Erie Street looking South-Southwest

Town: Cohocton

County: Steuben

Sensitive Site: Cohocton



Baron Winds Project Towns of Cohocton, Dansville, Fremont, and Wayland, Steuben County, New York Visual Fieldwork Photolog

Sheet 20 of 104





Location:

View from Mill Street at St Jude Drive looking Southwest

Town: Cohocton

County: Steuben

Sensitive Site: Cohocton



Location: View from Loon Lake Union Cemetery; State Route 21 looking East

Town: Wayland

County: Steuben

Sensitive Site: SR 21



Baron Winds Project Towns of Cohocton, Dansville, Fremont, and Wayland, Steuben County, New York Visual Fieldwork Photolog



Sheet 21 of 104



Viewpoint 43 Selected Viewpoint Location: View from State Route 415 Pull off and Parking Area looking Southwest

Town: Cohocton

County: Steuben

Sensitive Site: SR 415



#### Viewpoint 44

#### Location: View from State Route 415 Pull off and Parking Area looking Southwest

Town: Cohocton

County: Steuben

Sensitive Site: SR 415

Baron Winds Project Towns of Cohocton, Dansville, Fremont, and Wayland, Steuben County, New York Visual Fieldwork Photolog Sheet 22 of 104





Location:

View from South Church Road near Cohocton Loon Lake Road looking South

Town: Wayland

County: Steuben



#### Viewpoint 46

Location: View from Anglers Trail at Flint Road looking West

Town: Cohocton

County: Steuben

# Baron Winds Project Towns of Cohocton, Dansville, Fremont, and Wayland, Steuben County, New York Visual Fieldwork Photolog Sheet 23 of 104





Location: View from Snowmobile Trail at South Church Road looking Southeast

Town: Wayland

County: Steuben

Sensitive Site: Quad County Snowmobile Trail



#### Viewpoint 48

#### Location: View from Snowmobile Trail at South Church Road looking Northeast

Town: Wayland

County: Steuben

Sensitive Site: Quad County Snowmobile Trail

Baron Winds Project Towns of Cohocton, Dansville, Fremont, and Wayland, Steuben County, New York Visual Fieldwork Photolog

Sheet 24 of 104





Viewpoint 49 Selected Viewpoint Location: View from I-390 Scenic Pull off and Parking Area looking West

Town: Cohocton

County: Steuben

Sensitive Site: I-390



Location: View from County Route 46 at Stage Road and Day Road looking Southeast

Town: Dansville

County: Steuben

Sensitive Site: South Dansville



Baron Winds Project Towns of Cohocton, Dansville, Fremont, and Wayland, Steuben County, New York Visual Fieldwork Photolog



Sheet 25 of 104



Viewpoint 51 Selected Viewpoint Location: View from State Route 21 at South Church Road looking East-Northeast

Town: Wayland

County: Steuben

Sensitive Site: SR 21 and Cohocton River



#### Viewpoint 52

Location:

View from Canaseraga Four Corners Historic District; Intersection of Main Street and Church Street looking East-Southeast

Town: Burns

County: Allegany

Sensitive Site: Canaseraga Four Corners Historic District

Baron Winds Project Towns of Cohocton, Dansville, Fremont, and Wayland, Steuben County, New York Visual Fieldwork Photolog Sheet 26 of 104





Location: View from Italianate Farmhouse; Wentworth Road looking West

Town: Cohocton

County: Steuben



Viewpoint 54 Selected Viewpoint Location: View from I-390 Overpass at Wentworth Road looking West

Town: Cohocton


County: Steuben

Sensitive Site: I-390

Baron Winds Project Towns of Cohocton, Dansville, Fremont, and Wayland, Steuben County, New York Visual Fieldwork Photolog

Sheet 27 of 104





Location: View from Wethworth Road at Cohocton River looking West

Town: Cohocton

County: Steuben

Sensitive Site: Cohocton River



Location: View from State Route 21 looking East-Northeast

Town: Wayland

County: Steuben

Sensitive Site: SR 21



Baron Winds Project Towns of Cohocton, Dansville, Fremont, and Wayland, Steuben County, New York

Visual Fieldwork Photolog

Sheet 28 of 104





Viewpoint 57 Selected Viewpoint Location: View from State Route 415 at Wallace Back Road looking West-Northwest

Town: Avoca

County: Steuben



#### Viewpoint 58

Location: View from Cream Hill Road looking East

Town: Dansville

County: Steuben

## Baron Winds Project Towns of Cohocton, Dansville, Fremont, and Wayland, Steuben County, New York Visual Fieldwork Photolog Sheet 29 of 104





Location: View from Wallace Wesleyan Church looking West

Town: Avoca

County: Steuben

Sensitive Site: Wallace

## Viewpoint 60

Location: View from Route 415 looking West-Northwest

Town: Avoca

County: Steuben

Sensitive Site: Cohocton River



Baron Winds Project Towns of Cohocton, Dansville, Fremont, and Wayland, Steuben County, New York Visual Fieldwork Photolog

Sheet 30 of 104





Location: View from Route 415 looking West-Northwest

Town: Avoca

County: Steuben

Sensitive Site: Cohocton River

## Viewpoint 62

Location: View from Pull off on Wallace Avoca Road looking West

Town: Avoca

County: Steuben

Baron Winds Project Towns of Cohocton, Dansville, Fremont, and Wayland, Steuben County, New York Visual Fieldwork Photolog



Sheet 31 of 104



Location: View from Route 21 looking Northeast

Town: Fremont

County: Steuben

Sensitive Site: SR 21



#### Viewpoint 64

Location: View from Country Route 6 looking Southwest

Town: Avoca

County: Steuben

Baron Winds Project Towns of Cohocton, Dansville, Fremont, and Wayland, Steuben County, New York Visual Fieldwork Photolog Sheet 32 of 104





#### Location:

View from Haskinsville Town Center; Route 21 at Haskinsville Road looking Southwest

Town: Fremont

County: Steuben

Sensitive Site: Haskinville

Viewpoint 66 Selected Viewpoint Location: View from County Route 46 looking East

Town: Fremont


County: Steuben



Baron Winds Project Towns of Cohocton, Dansville, Fremont, and Wayland, Steuben County, New York Visual Fieldwork Photolog

Sheet 33 of 104





Location: View from Neu Road looking North

Fremont

County: Steuben

# Viewpoint 68

Location:

View from Mount Pleasant Cemetery; Jones Road looking North-Northeast

Baron Winds Project Towns of Cohocton, Dansville, Fremont, and Wayland, Steuben County, New York Visual Fieldwork Photolog



Sheet 34 of 104



Location: View from Jones Road looking Northwest

Town: Fremont

County: Steuben



Viewpoint 70

Location: View from Highland Cemetery looking Northwest

Town: Avoca

County: Steuben

Sensitive Site: Highland Cemetery

Baron Winds Project Towns of Cohocton, Dansville, Fremont, and Wayland, Steuben County, New York Visual Fieldwork Photolog



#### Sheet 35 of 104



Location:

View from Avoca Central School Entrance; East Avenue looking West

Town: Avoca

County: Steuben

Sensitive Site: Avoca

Viewpoint 72

#### Location:

View from Avoca Central School Sports Fields; East Avenue looking West

Town: Avoca

County: Steuben

Sensitive Site: Avoca



Baron Winds Project Towns of Cohocton, Dansville, Fremont, and Wayland, Steuben County, New York Visual Fieldwork Photolog Sheet 36 of 104





### Location:

View from Avoca Central School Sports Fields; East Avenue looking Northwest

Town: Avoca

County: Steuben

Sensitive Site: Avoca Central School



### Location:

View from State Route 415 at Overpass Over Cohocton River looking Northwest

Town: Avoca

County: Steuben

Sensitive Site: Avoca



Baron Winds Project Towns of Cohocton, Dansville, Fremont, and Wayland, Steuben County, New York Visual Fieldwork Photolog

Sheet 37 of 104





Location:

View from Avoca Central School Sports Fields; Chase Street looking West

Town: Avoca

County: Steuben

Sensitive Site: Avoca



### Location: View from Grant Street at Railroad Depot looking Northwest

Town: Avoca

County: Steuben

Sensitive Site: Avoca



Baron Winds Project Towns of Cohocton, Dansville, Fremont, and Wayland, Steuben County, New York Visual Fieldwork Photolog Sheet 38 of 104





Location:

View from Baldwin Burying Ground; County Route 54 looking South-Southeast

Town: Fremont

County: Steuben



### Viewpoint 78

Location: View from I-390 Overpass at Michigan Hollow Road looking West

Town: Avoca

County: Steuben

Sensitive Site: I-390

Baron Winds Project Towns of Cohocton, Dansville, Fremont, and Wayland, Steuben County, New York Visual Fieldwork Photolog Sheet 39 of 104





Viewpoint 79 Selected Viewpoint Location: View from County Route 54 at Jones Road looking South-Southeast

Town: Fremont

County: Steuben



### Viewpoint 80

Location: View from Cemetery; Cream Hill Road at Cemetery Road looking East

Town: Fremont

County: Steuben

Sensitive Site: Fremont

Baron Winds Project Towns of Cohocton, Dansville, Fremont, and Wayland, Steuben County, New York Visual Fieldwork Photolog Sheet 40 of 104





Location: View from Cemetery; Cream Hill Road looking East

Town: Fremont

County: Steuben

Sensitive Site: Fremont



### Location:

View from Hornell Reservoir Number Three looking East-Northeast

Town: Fremont

County: Steuben

Sensitive Site: Hornell Reservoir Number 3



Baron Winds Project Towns of Cohocton, Dansville, Fremont, and Wayland, Steuben County, New York Visual Fieldwork Photolog



Sheet 41 of 104



### Location: View from Hornell Reservoir Number One looking East

Town: Fremont

County: Steuben

Sensitive Site: Hornell Reservoir Number 1



### Viewpoint 84

### Location: View from State Route 36 looking East

Town: Hornellsville

County: Steuben

Sensitive Site: SR 36

# Baron Winds Project Towns of Cohocton, Dansville, Fremont, and Wayland, Steuben County, New York Visual Fieldwork Photolog Sheet 42 of 104





Location: View from Route 415 looking Northwest

Town: Bath

County: Steuben

Sensitive Site: Bicycle Route 17

Viewpoint 86



Town: Fremont

County: Steuben

Sensitive Site: I-86



Baron Winds Project Towns of Cohocton, Dansville, Fremont, and Wayland, Steuben County, New York Visual Fieldwork Photolog

Sheet 43 of 104





Location: View from I-86 Kanona Rest Area; Exit looking Northwest

Town: Bath

County: Steuben



### Viewpoint 88

### Location: View from I-86 Kanona Rest Area looking Northwest

Town: Bath

County: Steuben

Baron Winds Project Towns of Cohocton, Dansville, Fremont, and Wayland, Steuben County, New York Visual Fieldwork Photolog Sheet 44 of 104





Location: View from I-86 Kanona Rest Area looking Northwest

Town: Bath

County: Steuben

Sensitive Site: I-86



### Viewpoint 90

### Location: View from I-86 Kanona Rest Area; Entrance looking Northwest

Town: Bath

County: Steuben

Baron Winds Project Towns of Cohocton, Dansville, Fremont, and Wayland, Steuben County, New York Visual Fieldwork Photolog Sheet 45 of 104





Location: View from Sovereign Grace Baptist Church; County Route 70A looking Northwest

Town: Fremont

County: Steuben

Sensitive Site: Bicycle Route 17



Viewpoint 92 Selected Viewpoint Location: View from Queen-Anne Style Residence; Russell Road at County Route 70A looking North

Town: Fremont

County: Steuben

Sensitive Site: Two-story Queen Annestyle residence with tower

Baron Winds Project Towns of Cohocton, Dansville, Fremont, and Wayland, Steuben County, New York Visual Fieldwork Photolog Sheet 46 of 104





Location:

View from I-86 Overpass at County Route 70 looking West-Northwest

Town: Howard

County: Steuben

Sensitive Site: Howard



### Viewpoint 94

# Location:

View from I-86 Overpass at Doorley Road looking Northeast

Town: Hornellsville

County: Steuben

Sensitive Site: Finger Lakes Trail

Baron Winds Project Towns of Cohocton, Dansville, Fremont, and Wayland, Steuben County, New York Visual Fieldwork Photolog Sheet 47 of 104





Location:

View from Howard Town Center; County Route 70A at County Route 70 looking Northwest

Town: Howard

County: Steuben

Sensitive Site: Bicycle Route 17



# Location:

View from New York State Bicycle Route 66 looking Northeast

Town: Hornellsville

County: Steuben

Sensitive Site: Finger Lakes Trail



# Baron Winds Project Towns of Cohocton, Dansville, Fremont, and Wayland, Steuben County, New York Visual Fieldwork Photolog Sheet 48 of 104





Location: View from New York State Bicycle Route 17 looking Northwest

Town: Bath

County: Steuben

Sensitive Site: Bicycle Route 17



Viewpoint 98

Location: View from Howard Cemetery; County Route 70A looking North

Town: Howard

County: Steuben

Sensitive Site: Bicycle Route 17

Baron Winds Project Towns of Cohocton, Dansville, Fremont, and Wayland, Steuben County, New York Visual Fieldwork Photolog

Sheet 49 of 104





Location:

View from County Route 70A at House Road looking North

Town: Howard

County: Steuben

Sensitive Site: Bicycle Route 17



Location:

View from Cohocton River Fishing Access; State Route 415 at County Route 15 looking Northwest

Town: Bath


County: Steuben

Sensitive Site: Finger Lakes Trail

Baron Winds Project Towns of Cohocton, Dansville, Fremont, and Wayland, Steuben County, New York Visual Fieldwork Photolog

# <image>

Sheet 50 of 104



Location:

View from Kanacadea Camp Avenue Entrance looking East-Northeast

Town: Hornellsville

County: Steuben

Sensitive Site: Bicycle Route 17



### Viewpoint 102

Location: View from Kanacadea Camp Avenue at Almond Lake looking Northeast

Town: Hornellsville

County: Steuben

Sensitive Site: Almond Lake (USACE Recreational Site)



# Baron Winds Project Towns of Cohocton, Dansville, Fremont, and Wayland, Steuben County, New York

Visual Fieldwork Photolog

Sheet 51 of 104



Location: View from Bath National

Cemetery looking Northwest

Town: Bath

County: Steuben

Sensitive Site: NYS Soldiers & Sailor's Home/Bath VA Center HD



# Viewpoint 104

Location: View from Bath National Cemetery looking Northwest

Town: Bath

County: Steuben

Sensitive Site: NYS Soldiers & Sailor's Home/Bath VA Center HD

Baron Winds Project Towns of Cohocton, Dansville, Fremont, and Wayland, Steuben County, New York Visual Fieldwork Photolog

Sheet 52 of 104





### Location:

View from Bath National Cemetery looking Northwest

Town: Bath

County: Steuben

### Sensitive Site: NYS Soldiers & Sailor's Home/Bath VA Center HD



Viewpoint 106

### Location: View from Finger Lake Trail at Robinson Road looking Northwest

Town: Bath

County: Steuben

Sensitive Site: Finger Lakes Trail

Baron Winds Project Towns of Cohocton, Dansville, Fremont, and Wayland, Steuben County, New York Visual Fieldwork Photolog Sheet 53 of 104





Location:

View from Shawmut Park; Hornell Street Extension looking Northeast

Town: Hornell

County: Steuben

Sensitive Site: Hornell



# Viewpoint 108

Location: View from Route 21 at Almond Lake looking Northeast

Town: Hornellsville

County: Steuben

Sensitive Site: Almond Lake (USACE Recreational Site)

Baron Winds Project Towns of Cohocton, Dansville, Fremont, and Wayland, Steuben County, New York Visual Fieldwork Photolog



Sheet 54 of 104



### Location:

View from Route 21 at Almond Lake looking Northeast

Town: Hornellsville

County: Steuben

Sensitive Site: Almond Lake (USACE Recreational Site)



### Viewpoint 110

### Location: View from Finger Lake Trail at Cochrane Road looking Northwest

Town: Bath

County: Steuben

Sensitive Site: Finger Lakes Trail

# Baron Winds Project Towns of Cohocton, Dansville, Fremont, and Wayland, Steuben County, New York Visual Fieldwork Photolog Sheet 55 of 104





### Location:

View from I-86 Scenic Pull off and Parking Area looking Northeast

Town: Hornellsville

County: Steuben

Sensitive Site: I-86 Scenic Overlook

# Viewpoint 112

Location: View from VA Medical Center Walkway; Argonne Avenue looking Northwest

Town: Bath

County: Steuben

Sensitive Site: NYS Soldiers & Sailor's Home/Bath VA Center HD



Baron Winds Project Towns of Cohocton, Dansville, Fremont, and Wayland, Steuben County, New York Visual Fieldwork Photolog



Sheet 56 of 104



### Location:

View from VA Medical Center Upper Level Entrance; Argonne Avenue looking Northwest

Town: Bath

County: Steuben

Sensitive Site: NYS Soldiers & Sailor's Home/Bath VA Center HD



Viewpoint 114 Selected Viewpoint Location: View from Finger Lake Trail at Cochrane Road looking Northwest

Town: Bath

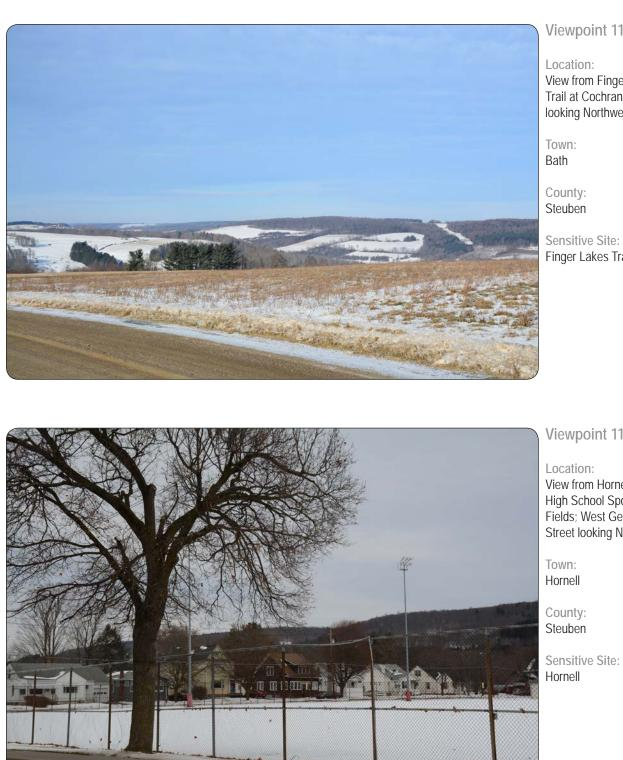
County: Steuben

Sensitive Site: Finger Lakes Trail

Baron Winds Project Towns of Cohocton, Dansville, Fremont, and Wayland, Steuben County, New York Visual Fieldwork Photolog

Sheet 57 of 104





View from Finger Lake Trail at Cochrane Road looking Northwest

Sensitive Site: Finger Lakes Trail

### Viewpoint 116

View from Hornell Senior High School Sports Fields; West Genesee Street looking Northeast

**Baron Winds Project** Towns of Cohocton, Dansville, Fremont, and Wayland, Steuben County, New York Visual Fieldwork Photolog Sheet 58 of 104





Location: View from Route 21 at State Street looking Northeast

Town: Hornell

County: Steuben

Sensitive Site: Hornell



Viewpoint 118 Selected Viewpoint Location: View from South Woods Road at Burt Hill Road looking North-Northwest

Town: Howard

County: Steuben

Baron Winds Project Towns of Cohocton, Dansville, Fremont, and Wayland, Steuben County, New York Visual Fieldwork Photolog Sheet 59 of 104





Location: View from Main Street looking Northeast

Town: Hornell

County: Steuben

Sensitive Site: Hornell



### Viewpoint 120

Location: View from Hornell Intermediate School, Buffalo Street at Cass Street looking Northeast

Town: Hornell

County: Steuben

Sensitive Site: Hornell

Baron Winds Project Towns of Cohocton, Dansville, Fremont, and Wayland, Steuben County, New York Visual Fieldwork Photolog Sheet 60 of 104





Location: View from Finger Lakes Trail at Laine Road looking North-Northeast

Town: Hornellsville

County: Steuben

Sensitive Site: Finger Lakes Trail



### Location:

View from Canisteo River Access at Rotary Park looking North


Town: Canisteo

County: Steuben



Baron Winds Project Towns of Cohocton, Dansville, Fremont, and Wayland, Steuben County, New York Visual Fieldwork Photolog Sheet 61 of 104





Location: View from Route 6 at

Route 70 and Neil Creek looking West-Southwest

Town: Avoca

County: Steuben

Sensitive Site: Neil Creek



### Viewpoint 124

Location: View from Route 70 at Castle Creek looking South

Town: Avoca

County: Steuben

Sensitive Site: Castle Creek

Baron Winds Project Towns of Cohocton, Dansville, Fremont, and Wayland, Steuben County, New York Visual Fieldwork Photolog Sheet 62 of 104





Location: View from Lyke Road looking North

Town: Howard

County: Steuben



# Viewpoint 126

Location: View from Route 70 looking North-Northwest

Town: Howard

County: Steuben

Baron Winds Project Towns of Cohocton, Dansville, Fremont, and Wayland, Steuben County, New York Visual Fieldwork Photolog Sheet 63 of 104





### Location:

View from Lawrence Parks Recreation Area at the Cohocton River looking Southwest

Town: Cohocton

County: Steuben

Sensitive Sites: Lawrence Parks Recreation Area, Cohocton River

### Viewpoint 128

### Location:

View from Lawrence Parks Recreation Area at the Cohocton River looking Southwest

Town: Cohocton

County: Steuben

Sensitive Sites: Lawrence Parks Recreation Area, Cohocton River



Baron Winds Project Towns of Cohocton, Dansville, Fremont, and Wayland, Steuben County, New York Visual Fieldwork Photolog Sheet 64 of 104





Location:

View from Lawrence Parks Recreation Area looking Southwest

Town: Cohocton

County: Steuben

Sensitive Site: Lawrence Parks Recreation Area



### Location:

View from Lawrence Parks Recreation Area looking Southwest

Town: Cohocton

County: Steuben

Sensitive Site: Lawrence Parks Recreation Area



# Baron Winds Project Towns of Cohocton, Dansville, Fremont, and Wayland, Steuben County, New York

Visual Fieldwork Photolog

Sheet 65 of 104





Location: View from Wilcox Street looking Southwest

Town: Cohocton

County: Steuben

# Viewpoint 132

Location: View from State Route 415 looking West-Northwest

Town: Cohocton

County: Steuben



Baron Winds Project Towns of Cohocton, Dansville, Fremont, and Wayland, Steuben County, New York Visual Fieldwork Photolog

Sheet 66 of 104





### Location: View from East Lake Road at Loon Lake looking North

Town: Wayland

County: Steuben

Sensitive Site: Loon Lake



Location: View from Cohocton Loon Lake Road looking East

Town: Wayland

County: Steuben



Baron Winds Project Towns of Cohocton, Dansville, Fremont, and Wayland, Steuben County, New York Visual Fieldwork Photolog

Sheet 67 of 104





Location: View from Laf A Lot Road looking Southeast

Town: Wayland

County: Steuben

Sensitive Site: Loon Lake

# Viewpoint 136

Location: View from Laf A Lot Road looking Southeast

Town: Wayland

County: Steuben

Sensitive Site: Loon Lake



Baron Winds Project Towns of Cohocton, Dansville, Fremont, and Wayland, Steuben County, New York Visual Fieldwork Photolog



Sheet 68 of 104



### Location: View from Laf A Lot Road looking Southeast

Town: Wayland

County: Steuben

Sensitive Site: Loon Lake

# Viewpoint 138

Location: View from Patchinville Perkinsville Road looking East

Town: Wayland

County: Steuben



Baron Winds Project Towns of Cohocton, Dansville, Fremont, and Wayland, Steuben County, New York Visual Fieldwork Photolog



Sheet 69 of 104



Location: View from Patchinville Perkinsville Road at Mill Creek looking Southeast

Town: Wayland

County: Steuben

Sensitive Site: Mill Creek



# Viewpoint 140

# Location:

View from Patchinville Perkinsville Road at Mill Creek looking Southeast


Town: Wayland

County: Steuben

Sensitive Site: Mill Creek

Baron Winds Project Towns of Cohocton, Dansville, Fremont, and Wayland, Steuben County, New York Visual Fieldwork Photolog Sheet 70 of 104





### Location:

View from Michigan Road at Mill Creek looking Southeast

Town: Wayland

County: Steuben

Sensitive Site: Mill Creek



# Viewpoint 142

Location: View from Road to Mill Creek Fishing Access looking East-Southeast

Town: Wayland

County: Steuben

Sensitive Site: Mill Creek

Baron Winds Project Towns of Cohocton, Dansville, Fremont, and Wayland, Steuben County, New York Visual Fieldwork Photolog



Sheet 71 of 104



### Location:

View from Mill Creek Fishing Access looking Southeast

Town: Wayland

County: Steuben

Sensitive Site: Mill Creek Fishing Access



Location: View from Emo Road looking East

Town: Wayland

County: Steuben



Baron Winds Project Towns of Cohocton, Dansville, Fremont, and Wayland, Steuben County, New York Visual Fieldwork Photolog

Sheet 72 of 104





Location: View from Lander Road at Ryder Road looking South

Town: Dansville

County: Steuben



## Viewpoint 146

Location: View from Lander Road looking Northwest

Town: Dansville

County: Steuben

## Baron Winds Project Towns of Cohocton, Dansville, Fremont, and Wayland, Steuben County, New York Visual Fieldwork Photolog Sheet 73 of 104





Location: View from Neu Road looking North-Northeast

Town: Fremont

County: Steuben

Viewpoint 148 Selected Viewpoint Location: View from DEC Truck Trail in Canacadea State Forest looking North-Northeast

Town: Hornellsville

County: Steuben

Sensitive Site: Canacadea State Forest



Baron Winds Project Towns of Cohocton, Dansville, Fremont, and Wayland, Steuben County, New York Visual Fieldwork Photolog Sheet 74 of 104





#### Location:

View from Entrance to Canacadea State Forest (New York State DEC Truck Trail) looking North-Northeast

Town: Hornellsville

County: Steuben

Sensitive Site: Canacadea State Forest

# Viewpoint 150

Location: View from North Main Street at Erie Street looking North

Town: Almond

County: Allegany

Sensitive Site: Bicycle Route 17



Baron Winds Project Towns of Cohocton, Dansville, Fremont, and Wayland, Steuben County, New York Visual Fieldwork Photolog



Sheet 75 of 104



Location: View from Finger Lakes Trail looking Northeast?

Town: Hornellsville

County: Steuben

Sensitive Site: North Country National Scenic Trail



## Viewpoint 152

Location: View from Finger Lakes Trail looking Northeast?

Town: Hornellsville

County: Steuben

Sensitive Site: North Country National Scenic Trail

Baron Winds Project Towns of Cohocton, Dansville, Fremont, and Wayland, Steuben County, New York Visual Fieldwork Photolog

Sheet 76 of 104





Location: View from Karr Road in Bully Hill State Forest looking Northeast

Sensitive Site: Bully Hill State Forest

# Viewpoint 154

View from Karr Road in Bully Hill State Forest looking Northeast

Sensitive Site: Bully Hill State Forest

Baron Winds Project Towns of Cohocton, Dansville, Fremont, and Wayland, Steuben County, New York Visual Fieldwork Photolog



Sheet 77 of 104



Location: View from Karr Road in Bully Hill State Forest looking Northeast

Almond

County: Allegany

Sensitive Site: Bully Hill State Forest

## Viewpoint 156

Location: View from Connection Forest Road in Bully Hill State Forest looking Northeast

Almond

Allegany

Sensitive Site: Bully Hill State Forest

**Baron Winds Project** Towns of Cohocton, Dansville, Fremont, and Wayland, Steuben County, New York Visual Fieldwork Photolog

#### Sheet 78 of 104



Location: View from Connection Forest Road in Bully Hill State Forest looking Northeast

Town: Almond

County: Allegany

Sensitive Site: Bully Hill State Forest



## Viewpoint 158

Location: View from Karr Valley Road looking North

Town: Almond

County: Steuben

## Baron Winds Project Towns of Cohocton, Dansville, Fremont, and Wayland, Steuben County, New York Visual Fieldwork Photolog Sheet 79 of 104





Location: View from Route 36 looking West

Town: Dansville

County: Steuben

Sensitive Site: State Route 36



Viewpoint 160 Selected Viewpoint Location: View from Blank Hill Road at Canaseraga State Forest looking East

Town: Ossian

County: Livingston

Sensitive Site: Canaseraga State Forest

Baron Winds Project Towns of Cohocton, Dansville, Fremont, and Wayland, Steuben County, New York Visual Fieldwork Photolog Sheet 80 of 104





Location: View from Canaseraga State Forest looking Southeast

Town: Ossian

County: Livingston

Sensitive Site: Canaseraga State Forest



## Viewpoint 162

Location: View from Route 36 looking Southeast

Town: North Dansville

County: Livingston

Baron Winds Project Towns of Cohocton, Dansville, Fremont, and Wayland, Steuben County, New York Visual Fieldwork Photolog

Sheet 81 of 104





Location: View from State Route 371 looking Southwest

Town: Cohocton

County: Steuben

Sensitive Site: SR 371



## Viewpoint 164

Location: View from State Route 371 looking Southwest

Town: Cohocton

County: Steuben

Sensitive Site: SR 371 and Cohocton River Fishing Access

Baron Winds Project Towns of Cohocton, Dansville, Fremont, and Wayland, Steuben County, New York Visual Fieldwork Photolog Sheet 82 of 104





## Location:

View from Larrowe House; State Route 415 looking Southwest

Town: Cohocton

County: Steuben

Sensitive Site: Larrowe House and Memorial Park



#### Location:

View from Ellsworth "Ozzie" Tripp Sports Compex, Cohocton Elementary School looking South-Southwest

Town: Cohocton

County: Steuben

Sensitive Site: Ellsworth "Ozzie" Tripp Sports Compex and Cohocton Elementary School





# Sheet 83 of 104

<image>



Viewpoint 168 Selected Viewpoint Location: View from Ellsworth "Ozzie" Tripp Sports Compex, Cohocton Elementary School looking Southwest

Town: Cohocton

County: Steuben

Sensitive Site: Ellsworth "Ozzie" Tripp Sports Compex and Cohocton Elementary School



## Viewpoint 169

Location: View from Ellsworth "Ozzie" Tripp Sports Compex, Cohocton Elementary School

Town: Cohocton

County: Steuben

Sensitive Site: Ellsworth "Ozzie" Tripp Sports Compex and Cohocton Elementary School

## **Baron Winds Project** Towns of Cohocton, Dansville, Fremont, and Wayland, Steuben County, New York Visual Fieldwork Photolog Sheet 84 of 104





Location:

View from I-390 Overpass at Wentworth Road looking West

Town: Cohocton

County: Steuben

Sensitive Site: I-390



#### Location:

View from State Route 415 at Wallace Back Road looking West-Northwest

Town: Avoca

County: Steuben

Sensitive Site: NRHP-Eligible Two-Story Brick Italianate Farmhouse



Baron Winds Project Towns of Cohocton, Dansville, Fremont, and Wayland, Steuben County, New York Visual Fieldwork Photolog



Sheet 85 of 104





Location: View from Wagner Gully Road looking West

Town: Cohocton

County: Steuben



## Viewpoint 173

### Location: View from Wagner Gully Road at Rynders Road looking Southwest

Town: Cohocton

County: Steuben

# Baron Winds Project Towns of Cohocton, Dansville, Fremont, and Wayland, Steuben County, New York Visual Fieldwork Photolog

Sheet 86 of 104





Location: View from Rynders Road at Wagner Gully Road looking Southwest

Town: Cohocton

County: Steuben



## Viewpoint 175

Location: View from Avery Hollow Road looking West-Southwest

Town: Cohocton

County: Steuben

Baron Winds Project Towns of Cohocton, Dansville, Fremont, and Wayland, Steuben County, New York Visual Fieldwork Photolog Sheet 87 of 104





Location:

View from Lent Hill Road at Eveland Road looking West-Southwest

Town: Cohocton

County: Steuben



Viewpoint 177 Selected Viewpoint Location: View from Lent Hill Road at Eveland Road looking Southwest

Town: Cohocton

County: Steuben

Baron Winds Project Towns of Cohocton, Dansville, Fremont, and Wayland, Steuben County, New York Visual Fieldwork Photolog Sheet 88 of 104





Location: View from Lyons Hollow Road looking Southwest

Town: Prattsburgh

County: Steuben



## Viewpoint 179

### Location:

View from County Route 7 at Rosy Hill Road looking Southwest

Town: Prattsburgh

County: Steuben

Baron Winds Project Towns of Cohocton, Dansville, Fremont, and Wayland, Steuben County, New York Visual Fieldwork Photolog Sheet 89 of 104





Location:

View from Wraight Road at Walker Road looking West-Southwest

Town: Prattsburgh

County: Steuben



## Viewpoint 181

Location: View from County Route 7 looking South-Southwest

Town: Wheeler

County: Steuben

Sensitive Site: Ten Mile Creek

Baron Winds Project Towns of Cohocton, Dansville, Fremont, and Wayland, Steuben County, New York Visual Fieldwork Photolog Sheet 90 of 104





Location:

View from Wagner Hill Road at Ridge Road looking West

Town: Wheeler

County: Steuben



## Viewpoint 183

Location: View from County Route 8 looking West-Southwest

Town: Wheeler

County: Steuben

## Baron Winds Project Towns of Cohocton, Dansville, Fremont, and Wayland, Steuben County, New York Visual Fieldwork Photolog Sheet 91 of 104





Location:

View from I-390 Scenic Pull off and Parking Area looking West-Northwest

Town: Cohocton

County: Steuben

Sensitive Site: I-390



## Viewpoint 185

#### Location:

View from I-390 Scenic Pull off and Parking Area looking West-Northwest

Town: Cohocton

County: Steuben

Sensitive Site: I-390

Baron Winds Project Towns of Cohocton, Dansville, Fremont, and Wayland, Steuben County, New York Visual Fieldwork Photolog Sheet 92 of 104





#### Location:

View from I-390 Scenic Pull off and Parking Area looking West-Northwest

Town: Cohocton

County: Steuben

Sensitive Site: I-390



## Viewpoint 188

#### Location: View from Dutch Hollow Road at Warner Road looking South


Town: Cohocton

County: Livingston

Baron Winds Project Towns of Cohocton, Dansville, Fremont, and Wayland, Steuben County, New York Visual Fieldwork Photolog

Sheet 93 of 104





Location: View from Price Road looking South

Town: Cohocton

County: Livingston



## Viewpoint 190

Location: View from Marvin Hill Road looking South

Town: Cohocton

County: Livingston

Baron Winds Project Towns of Cohocton, Dansville, Fremont, and Wayland, Steuben County, New York Visual Fieldwork Photolog Sheet 94 of 104





Location:

View from Limekiln Road at Strutt Street looking South-Southwest

Town: Cohocton

County: Livingston



Viewpoint 192 Selected Viewpoint Location: View from Laf A Lot Road looking Southeast

Town: Wayland

County: Steuben

Sensitive Site: Loon Lake

Baron Winds Project Towns of Cohocton, Dansville, Fremont, and Wayland, Steuben County, New York Visual Fieldwork Photolog



Sheet 95 of 104



## Location:

View from County Route 121 looking East-Southeast

Town: Wayland

County: Steuben

Sensitive Site: Quad County Snowmobile Trail



## Viewpoint 194

Location: View from New Galen Road at Dye Road looking Northeast

Town: Wayland

County: Steuben

Baron Winds Project Towns of Cohocton, Dansville, Fremont, and Wayland, Steuben County, New York Visual Fieldwork Photolog Sheet 96 of 104





Location: View from New Galen Road looking Northeast

Town: Wayland

County: Steuben

# Viewpoint 196

#### Location:

View from Brown Hill Road between New Galen Road and Akins Road looking Northeast

Town: Wayland

County: Steuben



Baron Winds Project Towns of Cohocton, Dansville, Fremont, and Wayland, Steuben County, New York Visual Fieldwork Photolog



Sheet 97 of 104



Location: View from Rex Road looking North

Town: Wayland

County: Steuben



Viewpoint 198 Selected Viewpoint Location: View from Rex Road looking North-Northwest

Town: Cohocton

County: Steuben



Baron Winds Project Towns of Cohocton, Dansville, Fremont, and Wayland, Steuben County, New York Visual Fieldwork Photolog

Sheet 98 of 104



Location: View from State Route 21

at Derevees Road looking South

Town: Fremont

County: Steuben

Sensitive Site: SR 21

Viewpoint 200

Location: View from State Route 21 at Derevees Road looking Northeast

Town: Fremont

County: Steuben

Sensitive Site: SR 21

Baron Winds Project Towns of Cohocton, Dansville, Fremont, and Wayland, Steuben County, New York Visual Fieldwork Photolog Sheet 99 of 104





Location: View from State Route 21 at Derevees Road looking North-Northeast

Town: Fremont

County: Steuben

Sensitive Site: SR 21

## Viewpoint 202

#### Location:

View from Brown Hill Road between New Galen Road and Akins Road looking East-Southeast

Town: Wayland

County: Steuben



Baron Winds Project Towns of Cohocton, Dansville, Fremont, and Wayland, Steuben County, New York

Visual Fieldwork Photolog

Sheet 100 of 104





#### Location:

View from Brown Hill Road between New Galen Road and Akins Road looking Northwest

Town: Wayland

County: Steuben



## Viewpoint 204

Location: View from Akins Road looking North-Northwest

Town: Wayland

County: Steuben

Baron Winds Project Towns of Cohocton, Dansville, Fremont, and Wayland, Steuben County, New York Visual Fieldwork Photolog Sheet 101 of 104





Location: View from Van Auker Road looking Southwest

Town: Cohocton

County: Steuben



## Viewpoint 206

Location: View from Turbine Access Road looking West-Southwest

Town: Cohocton

County: Steuben

Baron Winds Project Towns of Cohocton, Dansville, Fremont, and Wayland, Steuben County, New York Visual Fieldwork Photolog Sheet 102 of 104





Location: View from Pawling Road looking North-Northwest

Town: Cohocton

County: Steuben



Viewpoint 208

Location: View from County Route 121 looking North

Town: Cohocton

County: Steuben

Sensitive Site: Reyonlds Creek

Baron Winds Project Towns of Cohocton, Dansville, Fremont, and Wayland, Steuben County, New York Visual Fieldwork Photolog Sheet 103 of 104





Location: View from County Route 121 looking Southwest

Town: Cohocton

County: Steuben

Sensitive Site: Reyonlds Creek

Note: Viewpoints 166 and 187 were omitted due to redundancy of locations

Baron Winds Project Towns of Cohocton, Dansville, Fremont, and Wayland, Steuben County, New York

Visual Fieldwork Photolog

Sheet 104 of 104

